Zandberg Sandput (Pty) Ltd

APPLICATION TO EXPAND THE EXISTING MINING RIGHT FOOTPRINT OF THE ZANDBERG SAND MINE WITH

PROOF OF PUBLIC PARTICIPATION

DEPARTMENT REFERENCE NUMBER:

WC 30/5/1/2/2/87 MR

JUNE 2020



EXAMPLE OF SECTION 102 APPLICATION NOTIFICATION SENT TO INFORM THE STAKEHOLDERS AND I&AP'S ON 28 JANUARY 2020



DEPARTMENTAL REFERENCE NO: WC 30/5/1/2/2/87 MR



<u>Applicant:</u>

Zandberg Sandput (Pty) Ltd P.O. Box 717 Robertson

6705 Tel: 023 626 1836

Email: zandberg@barvallei.co.za

BACKGROUND INFORMATION DOCUMENT

28 January 2020

To whom it may concern

RE: NOTICE OF APPLICATION IN TERMS OF SECTION 102 OF THE MINERALS AND PETROLEUM RESOURCES DEVELOPMENT ACT, 2002 (ACT NO 28 OF 2002) AND THE NATIONAL ENVIRONMENTAL MANAGEMENT ACT, 1998 (ACT 107 OF 1998 NEMA) AS WELL AS THE ENVIRONMENTAL IMPACT ASSESSMENT REGULATIONS, 2014 (AS AMENDED 2017).

BACKGROUND INFORMATION

Sand mining commenced in the 1980's on Portion 4 of the farm Zandberg fontein No 97, Robertson, with the Viljoen family mining the area from 1994. In 2018, the mining right was ceded from WJ Viljoen to Zandberg Sandput (Pty) Ltd that is the current mining right holder (hereinafter referred to as the "MR Holder"). The mining right is valid until 2047, with an approved footprint of 17.6826 ha. The Zandberg mining method entails strip mining that is representative of the small scale mining industry where the sand is loaded with one front-end-loader (FEL) directly onto the trucks of clients that transports it from site. Little to no stockpiling is required and no washing of sand is needed. The MR Holder removes the topsoil of a strip of ± 1 ha within which the sand is mined in blocks of approximately 50×50 m. Topsoil is replaced over every mined-out strip prior to the opening of the consecutive strip.

PROJECT PROPOSAL

The MR Holder intends submitting an application for consent of the minister to expand the existing mining right footprint of the Zandberg sand mine with 108.3851 ha, in terms of Section 102 of the MPRDA, 2002. The proposed expansion area will be developed over an area currently used for agricultural purposes. Should the S102 application be approved mining will progress into the expansion area as the current mining footprint is mined-out. The mining method will remain the same as the method currently implemented by the MR holder. No infrastructure will be established in the extension area.

SITE DESCRIPTION

The Zandberg sand mine is located ± 7 km south-west of the Robertson town. The extent of the proposed extension area is ± 108.39 ha, and the GPS coordinates of the area are as listed below.

the goal isn't to live forever, it is to protect a planet that will



GPS COORDINATES OF S102 EXTENSION AREA			
DEGREES MINUTES SECONDS	DECIMAL DEGREES		
L. 33°50'37.25"S; 19°48'49.99"E	L33.843681°S; 19.813886°E		
M. 33°50'37.92"S; 19°48'37.05"E	M33.843867°S; 19.810292°E		
N. 33°50′51.13′S; 19°48′38.18"E	N33.847536°S; 19.810606°E		
I. 33°50'52.17"S; 19°48'45.17"E	I33.847827°S; 19.812548°E		
R. 33°51'15.84"S; 19°48'03.10"E	R33.854400°S; 19.800862°E		
Q. 33°51'00.47"S; 19°47'51.75"E	Q33.850163°S; 19.797751°E		
P. 33°50'20.73"S; 19°48'34.09"E	P33.839014°S; 19.809360°E		



Figure 1: Satellite view of the proposed extension area (red polygon) in relation to the approved mining area (blue blocks) and the property boundary (white lines).



LEGAL COMPLIANCE

The proposed Section 102 (MPRDA) amendment application triggers the following listed activities in terms of the National Environmental Management Act, 1998 (Act 107 of 1998) and the Environmental Impact Assessment Regulations 2014 (as amended 2017) and therefore requires an environmental impact assessment (EIA) (full EIA) that assess project specific environmental impacts and alternatives, consider public input, and propose mitigation measures, to ultimately culminate in an environmental management programme that informs the competent authority (Department of Mineral Resources) when considering the environmental authorisation:

GNR 324 Listing Notice 3 of 2017 Activity 12:

The clearance of an area of 300 square meters or more of indigenous vegetation.

- i) Western Cape Province
 - i) Within any critically endangered or endangered ecosystem listed in terms of section 52 of the NEMBA or prior to the publication of such a list, within an area that has been identified as critically endangered in the National Spatial Biodiversity Assessment 2004;

■ GNR 325 Listing Notice 2 of 2017 Activity 15:

The clearance of an area of 20 hectare or more of indigenous vegetation.

Mark Substitution GNR 325 Listing Notice 2 of 2017 Activity 17:

Any activity including the operation of that activity which requires a mining right as contemplated in section 22 of the mineral and Petroleum Resources Development Act, 2002 (Act No 28 of 2002), including-

- (a) associated infrastructure, structures and earthworks, directly related to the extraction of a mineral resources;
 or
- (b) the primary processing of a mineral resource including winning, extraction, classifying, concentrating, crushing, screening or washing.

GNR 327 Listing Notice 1 of 2017 Activity 22:

The decommissioning of any activity requiring -

- a) a closure certificate in terms of section 43 of the MPRDA; or
- b) a prospecting right, mining right, mining permit, production right or exploration right, where the throughput of the activity has reduced by 90% or more over a period of 5 years excluding where the competent authority has in writing agreed that such reduction in throughput does not constitute closure.



GNR 327 Listing Notice 1 of 2017 Activity 28:

Residential, mixed, retail, commercial, industrial or institutional developments where such land was used for agriculture, game farming, equestrian purposes or afforestation on or after 01 April 1998 and where such development:

ii) will occur outside an urban area, where the total land to be developed is bigger than 1 hectare.

OTHER LEGISLATION TRIGGERED BY THE PROPOSED PROJECT:

- An application for the amendment of the mining right in terms of Section 102 of the Mineral and Petroleum Resources Development Act, 2002 (Act No 28 of 2002) will be submitted to the Department of Mineral Resources Western Cape Province.
- A land development application will be submitted to the Department of Environmental Affairs and Development Planning in terms of the Land Use Planning Act, 2014 (Act No 13 of 2014), as well as the Langeberg Local Municipality in terms of the Langeberg Municipality: Land Use Planning Bylaws, 2015 (No 264 of 2015).
- A notice of intend to develop will be submitted to Heritage Western Cape in terms of the National Heritage Resources Act, 1999 (Act No 25 of 1999).

BRIEF SITE DESCRIPTION

GEOLOGY AND SOIL:

The geology of the study area is known for its acidic lithosol soils derived from Ordovician sandstones of the Table Mountain Group, as well as recent aeolian sand accumulations of riverine origin (Breede River). The Viljoen family has been mining high quality building sand from the property since 1994.

HYDROLOGY:

The proposed expansion area falls within the Upper Breede Sub-Water Management Area which is managed as part of the Breede Water Management Area by the Department of Water and Sanitation (DWS). There are no dams, rivers or wetlands in the proposed sand mining footprint, however it extends over an area classified as a phase 2 FEPA (Freshwater Priority Area) according to the National Wetlands and NFEPA map of SANBI. The conservation status of the area will be assessed and discussed during the EIA process of this application.



FAUNA AND FLORA:

According to Mucina and Rutherford (2012) the expansion area extends over two vegetation type known as the Breede Sand Fynbos (FFd 8) and the North Sonderend Sandstone Fynbos (FFs 13). The Breede Sand Fynbos is listed as a vulnerable ecosystem, while the North Sonderend Sandstone Fynbos is classified as Least Threatened. According to the 2017 Western Cape Biodiversity Spatial Plan (as shown in the figure below), the Langeberg Critical Biodiversity Area 1 (CBA) extends across the earmarked area. An ecologist will be appointed to conduct a vegetation study of the proposed footprint area. This report will be available as part of the EIA documentation.



Figure 2: Image showing the presence of the Langeberg CBA 1 (green shading) in relation to the proposed expansion footprint (crossed polygon).

The fauna present within the boundaries of the property comprise of natural occurring small rodents, reptiles and various bird species. No protected or red data faunal species were identified within the earmarked footprint, and the project is expected to have a negligible impact in this regard.

LAND USE:

The project area is located in the Langeberg municipal area, with Robertson being the nearest town. Robertson is one of the largest wine-producing regions in RSA. The majority of the population reside in urban areas, as the agricultural sector is currently experiencing economic difficulties. As mentioned earlier, the land use of the earmarked property mainly comprises of grazing, mixed with small scale sand mining. A land use application will be submitted to change the current agricultural zoning of the proposed footprint to industrial.

BACKGROUND INFORMATION DOCUMENT



AIR AND NOISE QUALITY:

The wind patterns in the Robertson area are highly influenced by seasonal variations. According to the wind statistics as presented on Windfinder.com the prevalent wind direction distribution is in a south to south-easterly direction from November to March. From April to October the wind mainly blows in a west-north-western direction. Due to the nature of the sand mining operation the dust levels are expected to be very low.

The ambient noise levels of the greater surrounding area is low, with the noise levels of the study area (immediate surroundings) impacted on by traffic along the bordering public road and various farming operations. Due to the small scale of the sand mining operation the cumulative impact on the noise levels of the receiving environment is expected to be negligible.

HERITAGE:

The proposed expansion area where selected over the sand dunes to the north-west of the current mining area. No known areas of heritage, archaeological and/or palaeontological importance were identified within the earmarked footprint. However, a Notice of Intend to Develop will be submitted to Heritage Western Cape for their perusal and commenting. If needed, an appropriately qualified specialist will be appointed to conduct a Heritage Impact Assessment of the study area.

FINAL REHABILITATION

The closure objectives are for progressive rehabilitation of each strip (±1 ha) as mining progress. The MR Holder proposed the following with regard to rehabilitation of the mined-out strips:

- The mining plan will be such that topsoil is stockpiled for the minimum possible time through rehabilitating different mining blocks progressively as mining continues.
- To ensure minimum impact on drainage, the MR Holder will take care not to leave any depressions in the mining floor. A surface slope (even if minimal) will be maintained across the mining floor in the drainage direction, so that all excavations are free draining.
- After mining, any steep slopes at the edges of excavations will be reduced to a minimum and profiled to blend with the surrounding topography.
- The stockpiled topsoil will then be evenly spread over the entire mining area, so that there is a depth of 300 mm of sandy topsoil.
- The MR Holder will strive to (when possible) spread topsoil at a time of the year when vegetation cover can be established as quickly as possible afterwards, so that erosion of returned topsoil by both rain and wind, is minimized.



- A cover crop will be planted and established immediately after spreading of topsoil to stabilize the soil and protect it from erosion.
- The rehabilitated area will monthly be monitored for erosion, and appropriately stabilized if any erosion occurs.
- The MR Holder will ensure monthly monitoring of weeds/invader plants that may germinated within the rehabilitated areas.

APPLICATION FOR CLOSURE

Once the full mining area was rehabilitated the MR Holder will submit a closure application to the Department of Mineral Resources in accordance with section 43(4) of the MPRDA, 2002 that states: "An application for a closure certificate must be made to the Regional Manager in whose region the land in question is situated within 180 days of the occurrence of the lapsing, abandonment, cancellation, cessation, relinquishment or completion contemplated in subsection (3) and must be accompanied by the prescribed environmental risk report".

The Closure Application will be submitted in terms of Regulation 62 of the MPRDA, 2002, and Government Notice 940 of NEMA, 1998.

PUBLIC INVOLVEMENT

This document is to inform you about the proposed activity and to determine whether there are any concerns or objections from interested and affected parties (I&AP's) that need to be considered.

As interested and affected party you are kindly requested to complete the comments form and give any comment/concern or input with regard to the current land use of the area, the environment as well as socio-economic conditions that you feel might be affected by the proposed activity. When submitting response please provide suggestions to mitigate the anticipated impact of each identified activity.

Please contact Christine Fouche at the contact details as presented in the letterhead or at christine.f@greenmined.co.za through any means should you need more information, have additional language requirements, have concerns or comments that need to be considered or if you want to be registered as an interested and/or affected party and would like to receive a copy of the Draft Scoping Report (DSR) on or before 02 March 2020. If we do not receive any comments from you on or before 02 March 2020, it will be accepted that you do not have any objections/comments with regard to the project and do not require any further documentation.

A register of interested and affected parties (I&AP's) will be opened and maintained containing the names, contact details and address of all persons who have submitted written comments, attended meetings or have in writing requested to be registered and all organs of state which have jurisdiction in respect of the activity. Please note that only registered I&AP's and stakeholders will be entitled to comment on reports and plans to be submitted to the



BACKGROUND INFORMATION DOCUMENT

Department provided that the party provide its name, contact details and address and discloses any direct business, financial, personal or other interest which he/she may have in the approval or refusal of the applications.

The Draft Scoping Report (DSR) will be submitted to the Department of Mineral Resources – Western Cape (DMR) for review purposes. This report will also be made available to the public for a 30 days review period. An electronic copy of the report will be published on the Greenmined Environmental website (www.greenmined.com). All registered I&AP's and stakeholders will be notified of the commenting period in advance as above.

The DSR will then be updated to reflect the comments received during the public commenting period. Thereafter, the Final Scoping Report (FSR) will be submitted to DMR for its consideration as part of the authorization process in terms of the NEMA, 2014 regulations (as amended 2017). A copy of the FSR will be made available on the Greenmined Environmental website. Once the Final Scoping Report has been accepted by the DMR, the Draft Environmental Impact Assessment Report (DEIAR) will be prepared, inclusive of the specialist studies (if applicable), and also made available to the public for a 30-day commenting period. An electronic copy of the DEIAR report will also be published on the Greenmined Environmental website. All registered I&AP's and stakeholders will be notified of the commenting period in advance.

Upon expiry of the commenting period the DEIAR will be updated to reflect the comments received during the public commenting period. Thereafter, the Final EIAR will be submitted to the DMR for its consideration as part of the authorization process in terms of the NEMA 2014 regulations (as amended by GNR 326 effective 07 April 2017). A copy of the final report will be made available on the Greenmined Environmental website. All registered I&AP's and stakeholders will be notified in writing within 14 (fourteen) days of the date of the decision of the outcome of the application, including the reasons for the decision and the right of appeal.

CONTACT DETAILS

Name/Name	
Organisation/Instansie	
Interest/Belange	
Postal Address/Pos Adres	
Tel	
Fax/Faks	
E-mail/E-pos	



BACKGROUND INFORMATION DOCUMENT

COMMENTS/ OPMERKINGS

Object / No Objection:		
Request additional information:		
Concerns:		
ignature:		




BACKGROUND INFORMATION DOCUMENT

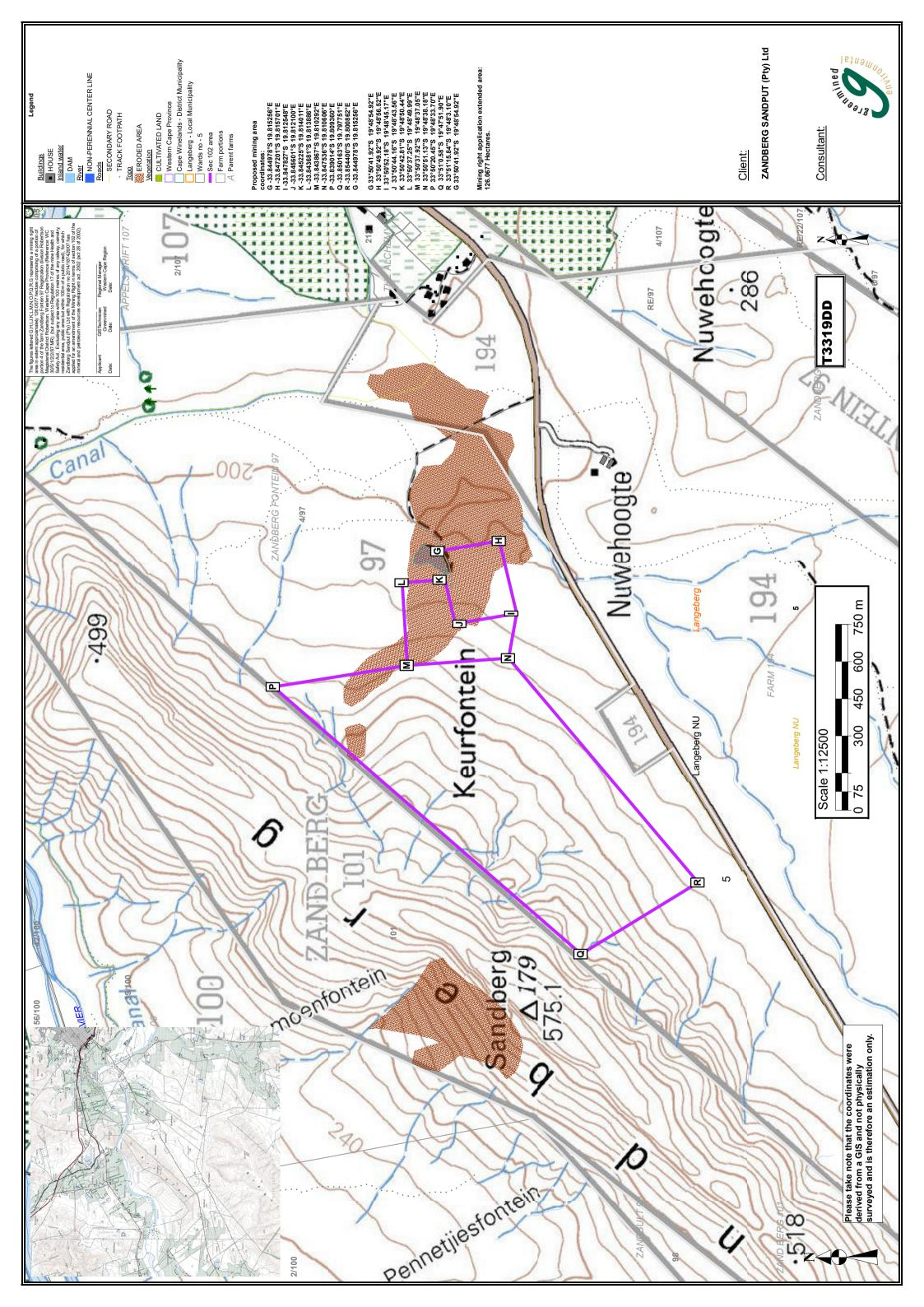
Are there any other organisations or individuals that you feel should be invited to comment? If so, please

provide their contact details:		
Contact name:		
Organisation (if applicable):		
Address:		
Tel:		
Fax		
E-mail		
Your feedback is valued and will be addressed appropriately.		
Kind Regards		

Christine Fouche

Greenmined Environmental





NOTIFICATION OF STAKEHOLDERS

Number	Organisation	Contact Person
1	Breede Gourits Catchment Management Agency	Mr Jan van Staden Mr Patrick van Coller Me Elkerine Rossouw
2	Cape Winelands District Municipality Development Planning	Mr HF Prins
3	CapeNature	Me Alana Duffell-Canham
4	Department of Agriculture and Forestry	Mr Cor van der Walt Mr Jan Smit Me N Lutendo
5	Department of Economic Development and Tourism	Mr Solly Fourie
6	Department of Environmental Affairs and Development Planning - Western Cape	Me Adri La Meyer
7	Department of Labour	Me Candice van Reenen
8	Department of Rural Development and Land Reform	Me Juanita Fortuin
9	Department of Social Development	Dr. Robert Macdonald
10	Department of Transport and Public Works	Me Jacqui Gooch
11	Department of Water and Sanitation	Me Melissa Lintnaar- Strauss
12	Department of Water and Sanitation – Provincial	Mr R Khan



Number	Organisation	Contact Person
13	Eskom Ltd	Mr Toni Parkes
14	Heritage Western Cape	Me Waseefa Dhansay
15	Langeberg Local Municipality	Mr J Scholtz
16	Langeberg Local Municipality Ward 5	Cllr SW Strauss
17	South African Heritage Resources Agency (SAHRA)	SAHRIS on-line system

1.

PROOF OF CORRESPONDENCE WITH BREEDE GOURITS CATCHMENT MANAGEMENT AGENCY ON 28 JANUARY 2020



From: Marlene Lingenfelder
Sent: 28 January 2020 11:47 AM

To: 'jstaden@breedegouritzcma.co.za'; 'pcoller@breedegouritzcma.co.za';

'erossouw@breedegouritz.co.za'

Subject: Section 102 - WC 30/5/1/2/2/87 MR - Breede Gourits Catchment Management

Agency

Attachments: Zandberg Reg 2.2.pdf; BID - Zandberg S102.pdf

Good day

RE: NOTICE OF APPLICATION IN TERMS OF SECTION 102 OF THE MINERALS AND PETROLEUM RESOURCES DEVELOPMENT ACT, 2002 (ACT NO 28 OF 2002) AND THE NATIONAL ENVIRONMENTAL MANAGEMENT ACT, 1998 (ACT 107 OF 1998 NEMA) AS WELL AS THE ENVIRONMENTAL IMPACT ASSESSMENT REGULATIONS, 2014 (AS AMENDED 2017).

Please find attached notification that the MR Holder intends submitting an application for consent of the minister to expand the existing mining right footprint of the Zandberg sand mine of the farm Zandberg fontein No 97, Robertson with 108.3851 ha, in terms of Section 102 of the MPRDA, 2002. WC 30/5/1/2/2/87 MR

Kind Regards/Vriendelike Groete
Marlene Lingenfelder
Project Administrator



"the goal isn't to live forever, it is to protect a planet that will"



1.

RESPONSE RECEIVED FROM BREEDE GOURITS CATCHMENT MANAGEMENT AGENCY ON 26 FEBRUARY 2020





51 Baring Street Worcester 6850, Private Bag X3055 Worcester 6850

Date: 26/02/2020

Enquiries: S Lupa Tel: 023 346 8000 Fax: 023 347 2012 E-mail: slupa@bgcma.co.za

Your Ref:

Our Ref: 6/5/2/H40J/Zandfontein Sand Mine, Robertson

Zandfontein Sandput (Pty) Ltd P. O. Box 717 **ROBERTSON** 6705 zandberg@barvallei.co.za

Attention: Christine Fouche

COMMENTS: NOTICE OF APPLICATION IN TERMS OF SECTION 102 OF THE MINERALS AND PETROLEUM RESOURCES DEVELOPMENT ACT, 2002 (ACT NO 28 OF 2002) AND THE NATIONAL ENVIRONMENTAL MANAGEMENT ACT, 1998 (ACT 107 OF 1998) AS WELL AS THE ENVIRONMENTAL IMPACT ASSESSMENT REGULATIONS, 2014 (AS AMENDED 2017) IN PORTION 4 OF FARM ZANDFONTEIN NO 97, ROBERTSON.

The Breede-Gouritz Catchment Management Agency (BGCMA) has received the Notice of Application as indicated above on 30 January 2020.

BGCMA has no objections to the proposed development. However, the following is noted:

- a) There's little to no stockpiling is required and no washing of sand is needed which means that the sand mining operation will not require the use of water; and
- b) The mining footprint will extend over an area classified as a phase 2 FEPA (Freshwater Priority Area) according to the National Wetlands and NFEPA map of SANBI. Therefore, the conservation status of the area will be assessed and discussed during the EIA process of this application.

Therefore, through acknowledgement of watercourses (drainage lines) in the area earmarked for sand mining expansion, impacts on the watercourses should be evaluated in the EIA process as they will assist in the type of Water Use Authorisation triggered by the proposed sand mining activities. BGCMA would therefore, make final comments when the impacts on the watercourses (drainage lines) have been properly evaluated under the EIA process.

General

- No water must be taken from a water resource for any purpose without authorisation from the National Water Act, 1998 (Act 36 of 1998).
- No waste or water containing waste may be disposed without authorisation from the National Water Act, 1998 (Act 36 of 1998) and National Environmental Management: Waste Act, 2008 (Act 59 of 2008).
- No unauthorised activities should take place within a regulated area of a watercourse.
- All relevant sections and regulations of the National Water Act, 1998 (Act 36 of 1998) regarding water use must be adhered to.
- No pollution of surface water or groundwater resources may occur.
- Stormwater management must be addressed in terms of flooding, erosion and pollution potential.
- No stormwater runoff from any premises containing waste, or water containing waste emanating from industrial activities and premises may be discharged into a water resource.
 Polluted stormwater must be contained.

Please be advised that no activities may commence without the appropriate approvals/authorizations where needed from the responsible authority. The onus remains with the registered property owner to confirm adherence to any relevant legislation that such activities might trigger and/or need authorisation for.

This office reserves the right to amend and revise its comments as well as to request any further information.

Please do not hesitate to contact this office if you have any further queries. Please ensure to quote the above reference in doing so.

Yours faithfully

AN VAN STADEN

CHIEF EXECUTIVE OFFICER (ACTING)

1.

RESPONSE SEND TO BREEDE GOURITS CATCHMENT MANAGEMENT AGENCY ON 28 FEBRUARY 2020



From: Christine Fouche

Sent: 28 February 2020 03:45 PM

To: slupa@bgcma.co.za
Cc: slupa@bgcma.co.za

Subject: FW: Comments: Notice of Application in terms of S102 of the MPRDA, 2002 (Act No

28 of 2002) & NEMA, 1998 (Act No 107 of 1998) as well as the EIA Regulations, 2014 (As amended 2017) in Ptn 4 of Farm Zandfontein No 97, Robertson.

Dear Mr/Me Lupa

Greenmined herewith acknowledge receipt of your correspondence received 27 February 2020 on the proposed Section 102 amendment application of Zandberg Sandput (Pty) Ltd in the Robertson area.

We registered the Breede-Gouritz Catchment Management Agency (BGCMA) as a stakeholder on the project, and will henceforth keep you posted on the progress of the Environmental Impact Assessment process as well as supply you with a copy of the draft scoping report (DSR) for your perusal.

Your comments will be incorporated and addressed as part of the EIA documents that will all be available for public perusal.

We trust you find this in order. Please do not hesitate to contact me in the event of any uncertainties.

Kind Regards/Vriendelike Groete

Ms Christine Fouche



Cell: 082 811 8514 Fax: 086 546 0579

Head Office: Unit MO1, No 36 AECI site Baker Square, Paardevlei De Beers Avenue Somerset West 7130 Tel: 021 851 2673

KwaZulu-Natal Branch: P.O. Box 377

Ballito 4420

"the goal isn't to live forever, it is to protect a planet that will"

DISCLAIMER: This e-mail, the information that it contains and any files transmitted with it are confidential and are intended solely for the individuals or entity to which it has been addressed. If you are not the intended recipient you are hereby notified that any disclosure, copying, distribution or use of the content in any way is strictly prohibited and may give rise to claims against you. Please notify the sender of the error immediately. Any views contained herein are those of the sender unless specifically stated to be those of Greenmined Environmental (Pty) Ltd. It is not represented, warranted or guaranteed that the integrity of this communication has been maintained, nor that it is free of errors, viruses, interception or interference.



Please consider the environment before printing this e-mail



The rains are coming, what are you doin capture rainwater for reuse?

PROOF OF CORRESPONDENCE WITH CAPE WINELANDS DISTRICT MUNICIPALITY DEVELOPMENT PLANNING ON 28 JANUARY 2020



From: Marlene Lingenfelder

Sent: 28 January 2020 12:01 PM

To: 'mm@capewinelands.gov.za'

Subject: Section 102 - WC 30/5/1/2/2/87 MR - CWDM **Attachments:** Zandberg Reg 2.2.pdf; BID - Zandberg S102.pdf

Good day

RE: NOTICE OF APPLICATION IN TERMS OF SECTION 102 OF THE MINERALS AND PETROLEUM RESOURCES DEVELOPMENT ACT, 2002 (ACT NO 28 OF 2002) AND THE NATIONAL ENVIRONMENTAL MANAGEMENT ACT, 1998 (ACT 107 OF 1998 NEMA) AS WELL AS THE ENVIRONMENTAL IMPACT ASSESSMENT REGULATIONS, 2014 (AS AMENDED 2017).

Please find attached notification that the MR Holder intends submitting an application for consent of the minister to expand the existing mining right footprint of the Zandberg sand mine of the farm Zandberg fontein No 97, Robertson with 108.3851 ha, in terms of Section 102 of the MPRDA, 2002. WC 30/5/1/2/2/87 MR

Kind Regards/Vriendelike Groete

Marlene Lingenfelder

Project Administrator



Tel: 021 851 2673 Fax: 086 546 0579

Unit MO1, No 36 AECI site Baker Square, Paardevlei De Beers Avenue Somerset West 7130

Suite 62, Private Bag x15 Somerset West, 7129

"the goal isn't to live forever, it is to protect a planet that will"



From: Mail Delivery System <Mailer-Daemon@smtpcorp.com>

To:mm@capewinelands.gov.zaSent:28 January 2020 11:53 AM

Subject: Delivered: Section 102 - WC 30/5/1/2/2/87 MR - CWDM

Your message has been delivered to the following recipients:

mm@capewinelands.gov.za

Subject: Section 102 - WC 30/5/1/2/2/87 MR - CWDM



PROOF OF CORRESPONDENCE WITH CAPENATURE ON 28 JANUARY 2020



From: Marlene Lingenfelder
Sent: 28 January 2020 12:00 PM

To: 'aduffell-canham@capenature.co.za'

Subject: Section 102 - WC 30/5/1/2/2/87 MR - Cape Nature **Attachments:** Zandberg Reg 2.2.pdf; BID - Zandberg S102.pdf

Good day

RE: NOTICE OF APPLICATION IN TERMS OF SECTION 102 OF THE MINERALS AND PETROLEUM RESOURCES DEVELOPMENT ACT, 2002 (ACT NO 28 OF 2002) AND THE NATIONAL ENVIRONMENTAL MANAGEMENT ACT, 1998 (ACT 107 OF 1998 NEMA) AS WELL AS THE ENVIRONMENTAL IMPACT ASSESSMENT REGULATIONS, 2014 (AS AMENDED 2017).

Please find attached notification that the MR Holder intends submitting an application for consent of the minister to expand the existing mining right footprint of the Zandberg sand mine of the farm Zandberg fontein No 97, Robertson with 108.3851 ha, in terms of Section 102 of the MPRDA, 2002. WC 30/5/1/2/2/87 MR

Kind Regards/Vriendelike Groete
Marlene Lingenfelder
Project Administrator



Tel: 021 851 2673 Fax: 086 546 0579

Unit MO1, No 36 AECI site Baker Square, Paardevlei De Beers Avenue Somerset West 7130

Suite 62, Private Bag x15 Somerset West, 7129

"the goal isn't to live forever, it is to protect a planet that will"



From: Mail Delivery System <Mailer-Daemon@smtpcorp.com>

To: aduffell-canham@capenature.co.za

Sent: 28 January 2020 11:51 AM

Subject: Delivered: Section 102 - WC 30/5/1/2/2/87 MR - Cape Nature

Your message has been delivered to the following recipients:

aduffell-canham@capenature.co.za

Subject: Section 102 - WC 30/5/1/2/2/87 MR - Cape Nature



RESPONSE RECEIVED FROM CAPENATURE ON 3 FEBRUARY 2020





The rains are coming, what are you doin capture rainwater for reuse?

From: Rhett Smart [mailto:rsmart@capenature.co.za]

Sent: 03 February 2020 09:48 AM

To: Marlene Lingenfelder admin@greenmined.co.za **Cc:** Vicki Hudson vhudson@capenature.co.za

Subject: FW: Section 102 - WC 30/5/1/2/2/87 MR - Cape Nature

Dear Marlene

Please can you forward a copy of the report to 16 17th Avenue, Voelklip, Hermanus, 7200 for the attention of Vicki Hudson.

Regards

Rhett

From: Alana Duffell-Canham [mailto:aduffell-canham@capenature.co.za]

Sent: 28 January 2020 11:56 AM

To: Rhett Smart <rsmart@capenature.co.za>; Vicki Hudson <vhudson@capenature.co.za>

Subject: FW: Section 102 - WC 30/5/1/2/2/87 MR - Cape Nature

Hi Rhett and Vicki

Please see attached for your attention.

Regards, Alana

From: Marlene Lingenfelder admin@greenmined.co.za>

Sent: Tuesday, 28 January 2020 11:50 **To:** aduffell-canham@capenature.co.za

Subject: Section 102 - WC 30/5/1/2/2/87 MR - Cape Nature

Good day

RE: NOTICE OF APPLICATION IN TERMS OF SECTION 102 OF THE MINERALS AND PETROLEUM RESOURCES DEVELOPMENT ACT, 2002 (ACT NO 28 OF 2002) AND THE NATIONAL ENVIRONMENTAL MANAGEMENT ACT, 1998 (ACT 107 OF 1998 NEMA) AS WELL AS THE ENVIRONMENTAL IMPACT ASSESSMENT REGULATIONS, 2014 (AS AMENDED 2017).

Please find attached notification that the MR Holder intends submitting an application for consent of the minister to expand the existing mining right footprint of the Zandberg sand mine of the farm Zandberg fontein No 97, Robertson with 108.3851 ha, in terms of Section 102 of the MPRDA, 2002. WC 30/5/1/2/2/87 MR

Kind Regards/Vriendelike Groete

Marlene Lingenfelder

Project Administrator

3.

RESPONSE SEND TO CAPENATURE ON 6 FEBRUARY 2020



From: Christine Fouche

Sent: 06 February 2020 10:31 AM **To:** 'rsmart@capenature.co.za'

Cc: Marlene Lingenfelder; 'vhudson@capenature.co.za'; Alana Duffell-Canham (aduffell-

canham@capenature.co.za)

Subject: FW: Section 102 - WC 30/5/1/2/2/87 MR - Cape Nature

Tracking: Recipient Delivery

'rsmart@capenature.co.za'

Marlene Lingenfelder Delivered: 2020/02/06 11:18 AM

'vhudson@capenature.co.za' Alana Duffell-Canham

(aduffell-canham@capenature.co.za)

Dear Rhett

Greenmined herewith acknowledge receipt of your correspondence received 03 February 2020 on the proposed Section 102 amendment application of Zandberg Sandput (Pty) Ltd in the Robertson area.

We've added Me V Hudson to our contact list and we will, in future, keep you posted on the project. A copy of the draft scoping report will be send to the address provided as soon as it is available.

Please do not hesitate to contact me should you need further assistance.

Kind Regards/Vriendelike Groete

Ms Christine Fouche

Senior Environmental Consultant



Cell: 082 811 8514
Fax: 086 546 0579

Head Office:
Unit MO1, No 36 AECI site
Baker Square, Paardevlei
De Beers Avenue
Somerset West
7130
Tel: 021 851 2673

KwaZulu-Natal Branch:
P.O. Box 377
Ballito
4420

"the goal isn't to live forever, it is to protect a planet that will"

DISCLAIMER: This e-mail, the information that it contains and any files transmitted with it are confidential and are intended solely for the individuals or entity to which it has been addressed. If you are not the intended recipient you are hereby notified that any disclosure, copying, distribution or use of the content in any way is strictly prohibited and may give rise to claims against you. Please notify the sender of the error immediately. Any views contained herein are those of the sender unless specifically stated to be those of Greenmined Environmental (Pty) Ltd. It is not represented, warranted or guaranteed that the integrity of this communication has been maintained, nor that it is free of errors, viruses, interception or interference.



Please consider the environment before printing this e-mail

From: Vicki Hudson <vhudson@capenature.co.za>

Sent: 08 February 2020 06:46 PM

To: Christine Fouche

Subject: Read: Section 102 - WC 30/5/1/2/2/87 MR - Cape Nature

Disclaimer: This electronic message and any attachments is intended for the addressee only and is confidential and privileged. If you have received this message in error please delete it and notify the sender. If the reader of this message is not the intended recipient, you are hereby notified that any unauthorised use, copying or dissemination, is prohibited. CapeNature shall not be liable for the message if altered changed or falsified. Any unauthorized disclosure may be unlawful. CapeNature does not warrant that this message or any attachment is free of viruses. CapeNature accepts no liability or legal responsibility for any damages resulting directly or indirectly from accessing this electronic message or the attachment

From: Rhett Smart <landuse@capenature.co.za>

Sent: 06 February 2020 01:52 PM

To: Christine Fouche

Subject: Read: Section 102 - WC 30/5/1/2/2/87 MR - Cape Nature

Disclaimer: This electronic message and any attachments is intended for the addressee only and is confidential and privileged. If you have received this message in error please delete it and notify the sender. If the reader of this message is not the intended recipient, you are hereby notified that any unauthorised use, copying or dissemination, is prohibited. CapeNature shall not be liable for the message if altered changed or falsified. Any unauthorized disclosure may be unlawful. CapeNature does not warrant that this message or any attachment is free of viruses. CapeNature accepts no liability or legal responsibility for any damages resulting directly or indirectly from accessing this electronic message or the attachment

4.

PROOF OF CORRESPONDENCE WITH DEPARTMENT OF AGRICULTURE AND FORESTRY ON 28 JANUARY 2020



From: Marlene Lingenfelder
Sent: 28 January 2020 12:04 PM

To: 'landuse.elsenburg@elsenburg.com'; 'info@elsenburg.com';

'LutendoN@daff.gov.za'

Subject: Section 102 - WC 30/5/1/2/2/87 MR - DOA **Attachments:** Zandberg Reg 2.2.pdf; BID - Zandberg S102.pdf

Good day

RE: NOTICE OF APPLICATION IN TERMS OF SECTION 102 OF THE MINERALS AND PETROLEUM RESOURCES DEVELOPMENT ACT, 2002 (ACT NO 28 OF 2002) AND THE NATIONAL ENVIRONMENTAL MANAGEMENT ACT, 1998 (ACT 107 OF 1998 NEMA) AS WELL AS THE ENVIRONMENTAL IMPACT ASSESSMENT REGULATIONS, 2014 (AS AMENDED 2017).

Please find attached notification that the MR Holder intends submitting an application for consent of the minister to expand the existing mining right footprint of the Zandberg sand mine of the farm Zandberg fontein No 97, Robertson with 108.3851 ha, in terms of Section 102 of the MPRDA, 2002. WC 30/5/1/2/2/87 MR

Kind Regards/Vriendelike Groete
Marlene Lingenfelder
Project Administrator





From: Mail Delivery System <Mailer-Daemon@smtpcorp.com>
To: landuse.elsenburg@elsenburg.com; info@elsenburg.com

Sent: 28 January 2020 12:00 PM

Subject: Delivered: Section 102 - WC 30/5/1/2/2/87 MR - DOA

Your message has been delivered to the following recipients:

landuse.elsenburg@elsenburg.com

info@elsenburg.com

Subject: Section 102 - WC 30/5/1/2/2/87 MR - DOA





PROOF OF CORRESPONDENCE WITH DEPARTMENT OF ECONOMIC DEVELOPMENT AND TOURISM ON 28 JANUARY 2020



From: Marlene Lingenfelder

Sent: 28 January 2020 12:03 PM

To: 'ecohead@westerncape.gov.za'

Subject: Section 102 - WC 30/5/1/2/2/87 MR - DEDAT **Attachments:** Zandberg Reg 2.2.pdf; BID - Zandberg S102.pdf

Good day

RE: NOTICE OF APPLICATION IN TERMS OF SECTION 102 OF THE MINERALS AND PETROLEUM RESOURCES DEVELOPMENT ACT, 2002 (ACT NO 28 OF 2002) AND THE NATIONAL ENVIRONMENTAL MANAGEMENT ACT, 1998 (ACT 107 OF 1998 NEMA) AS WELL AS THE ENVIRONMENTAL IMPACT ASSESSMENT REGULATIONS, 2014 (AS AMENDED 2017).

Please find attached notification that the MR Holder intends submitting an application for consent of the minister to expand the existing mining right footprint of the Zandberg sand mine of the farm Zandberg fontein No 97, Robertson with 108.3851 ha, in terms of Section 102 of the MPRDA, 2002. WC 30/5/1/2/2/87 MR

Kind Regards/Vriendelike Groete

Marlene Lingenfelder

Project Administrator



Tel: 021 851 2673 Fax: 086 546 0579

Unit MO1, No 36 AECI site Baker Square, Paardevlei De Beers Avenue Somerset West 7130

Suite 62, Private Bag x15 Somerset West, 7129



From:postmaster@westerncape.gov.zaTo:ecohead@westerncape.gov.zaSent:28 January 2020 12:00 PM

Subject: Delivered: Section 102 - WC 30/5/1/2/2/87 MR - DEDAT

Your message has been delivered to the following recipients:

ecohead@westerncape.gov.za

Subject: Section 102 - WC 30/5/1/2/2/87 MR - DEDAT



PROOF OF CORRESPONDENCE WITH DEPARTMENT OF ENVIRONMENTAL AFFAIRS AND DEVELOPMENT PLANNING - WESTERN CAPE ON 28 JANUARY 2020



From: Marlene Lingenfelder
Sent: 28 January 2020 12:02 PM

To: 'Adri.LaMeyer@westerncape.gov.za'

Subject: Section 102 - WC 30/5/1/2/2/87 MR - DEADP **Attachments:** Zandberg Reg 2.2.pdf; BID - Zandberg S102.pdf

Good day

RE: NOTICE OF APPLICATION IN TERMS OF SECTION 102 OF THE MINERALS AND PETROLEUM RESOURCES DEVELOPMENT ACT, 2002 (ACT NO 28 OF 2002) AND THE NATIONAL ENVIRONMENTAL MANAGEMENT ACT, 1998 (ACT 107 OF 1998 NEMA) AS WELL AS THE ENVIRONMENTAL IMPACT ASSESSMENT REGULATIONS, 2014 (AS AMENDED 2017).

Please find attached notification that the MR Holder intends submitting an application for consent of the minister to expand the existing mining right footprint of the Zandberg sand mine of the farm Zandberg fontein No 97, Robertson with 108.3851 ha, in terms of Section 102 of the MPRDA, 2002. WC 30/5/1/2/2/87 MR

Kind Regards/Vriendelike Groete
Marlene Lingenfelder
Project Administrator



Tel: 021 851 2673 Fax: 086 546 0579

Unit MO1, No 36 AECI site Baker Square, Paardevlei De Beers Avenue Somerset West 7130

Suite 62, Private Bag x15 Somerset West, 7129



From: postmaster@westerncape.gov.za
To: postmaster@westerncape.gov.za

Sent: 28 January 2020 11:58 AM

Subject: Delivered: Section 102 - WC 30/5/1/2/2/87 MR - DEADP

Your message has been delivered to the following recipients:

Adri.LaMeyer@westerncape.gov.za

Subject: Section 102 - WC 30/5/1/2/2/87 MR - DEADP



From: Adri La Meyer <Adri.LaMeyer@westerncape.gov.za>

To: Marlene Lingenfelder **Sent:** 28 January 2020 12:04 PM

Subject: Read: Section 102 - WC 30/5/1/2/2/87 MR - DEADP

Your message

To:

Subject: Section 102 - WC 30/5/1/2/2/87 MR - DEADP

Sent: Tuesday, January 28, 2020 12:04:06 PM (UTC+02:00) Harare, Pretoria

was read on Tuesday, January 28, 2020 12:03:46 PM (UTC+02:00) Harare, Pretoria.

ACKNOWLEDGEMENT OF RECEIPT RECEIVED FROM DEPARTMENT OF ENVIRONMENTAL AFFAIRS AND DEVELOPMENT PLANNING - WESTERN CAPE ON 28 JANUARY 2020



From: Adri La Meyer <Adri.LaMeyer@westerncape.gov.za>

Sent: 28 January 2020 12:04 PM **To:** Marlene Lingenfelder

Subject: RE: Section 102 - WC 30/5/1/2/2/87 MR - DEADP

Thank you Marlene. Please note that I do not require a hard copy of the BID.

Kind regards, Adri

From: Marlene Lingenfelder [mailto:admin@greenmined.co.za]

Sent: Tuesday, January 28, 2020 11:54

To: Adri La Meyer <Adri.LaMeyer@westerncape.gov.za> **Subject:** Section 102 - WC 30/5/1/2/2/87 MR - DEADP

Good day

RE: NOTICE OF APPLICATION IN TERMS OF SECTION 102 OF THE MINERALS AND PETROLEUM RESOURCES DEVELOPMENT ACT, 2002 (ACT NO 28 OF 2002) AND THE NATIONAL ENVIRONMENTAL MANAGEMENT ACT, 1998 (ACT 107 OF 1998 NEMA) AS WELL AS THE ENVIRONMENTAL IMPACT ASSESSMENT REGULATIONS, 2014 (AS AMENDED 2017).

Please find attached notification that the MR Holder intends submitting an application for consent of the minister to expand the existing mining right footprint of the Zandberg sand mine of the farm Zandberg fontein No 97, Robertson with 108.3851 ha, in terms of Section 102 of the MPRDA, 2002. WC 30/5/1/2/2/87 MR

Kind Regards/Vriendelike Groete

Marlene Lingenfelder

Project Administrator



Tel: 021 851 2673 Fax: 086 546 0579

Unit MO1, No 36 AECI site Baker Square, Paardevlei De Beers Avenue Somerset West 7130

Suite 62, Private Bag x15 Somerset West, 7129



[&]quot;All views or opinions expressed in this electronic message and its attachments are the view of the sender and do not necessarily reflect the views and opinions of the Western Cape Government (the WCG). No employee of the WCG is entitled to conclude a

7.

PROOF OF CORRESPONDENCE WITH DEPARTMENT OF LABOUR ON 28 JANUARY 2020



From: Marlene Lingenfelder
Sent: 28 January 2020 12:06 PM

To: 'Candice.VanReenen@labour.gov.za'; 'Fezeka.Ngalo@LABOUR.gov.za'

Subject: Section 102 - WC 30/5/1/2/2/87 MR - DOL **Attachments:** Zandberg Reg 2.2.pdf; BID - Zandberg S102.pdf

Good day

RE: NOTICE OF APPLICATION IN TERMS OF SECTION 102 OF THE MINERALS AND PETROLEUM RESOURCES DEVELOPMENT ACT, 2002 (ACT NO 28 OF 2002) AND THE NATIONAL ENVIRONMENTAL MANAGEMENT ACT, 1998 (ACT 107 OF 1998 NEMA) AS WELL AS THE ENVIRONMENTAL IMPACT ASSESSMENT REGULATIONS, 2014 (AS AMENDED 2017).

Please find attached notification that the MR Holder intends submitting an application for consent of the minister to expand the existing mining right footprint of the Zandberg sand mine of the farm Zandberg fontein No 97, Robertson with 108.3851 ha, in terms of Section 102 of the MPRDA, 2002. WC 30/5/1/2/2/87 MR

Kind Regards/Vriendelike Groete
Marlene Lingenfelder
Project Administrator



Tel: 021 851 2673 Fax: 086 546 0579

Unit MO1, No 36 AECI site Baker Square, Paardevlei De Beers Avenue Somerset West 7130

Suite 62, Private Bag x15 Somerset West, 7129



From: Mail Delivery System <Mailer-Daemon@smtpcorp.com>

To: Candice.VanReenen@labour.gov.za; Fezeka.Ngalo@LABOUR.gov.za

Sent: 28 January 2020 12:05 PM

Subject: Delivered: Section 102 - WC 30/5/1/2/2/87 MR - DOL

Your message has been delivered to the following recipients:

Candice.VanReenen@labour.gov.za

Fezeka.Ngalo@LABOUR.gov.za

Subject: Section 102 - WC 30/5/1/2/2/87 MR - DOL





PROOF OF CORRESPONDENCE WITH DEPARTMENT OF RURAL DEVELOPMENT AND LAND REFORM ON 28 JANUARY 2020



From: Marlene Lingenfelder
Sent: 28 January 2020 12:09 PM

To: 'juanita.fortuin@drdlr.gov.za'; 'oratile.soldaat@drdlr.gov.za';

'anele.masiza@drdlr.gov.za.'

Subject: Section 102 - WC 30/5/1/2/2/87 MR - DRDLR **Attachments:** Zandberg Reg 2.2.pdf; BID - Zandberg S102.pdf

Good day

RE: NOTICE OF APPLICATION IN TERMS OF SECTION 102 OF THE MINERALS AND PETROLEUM RESOURCES DEVELOPMENT ACT, 2002 (ACT NO 28 OF 2002) AND THE NATIONAL ENVIRONMENTAL MANAGEMENT ACT, 1998 (ACT 107 OF 1998 NEMA) AS WELL AS THE ENVIRONMENTAL IMPACT ASSESSMENT REGULATIONS, 2014 (AS AMENDED 2017).

Please find attached notification that the MR Holder intends submitting an application for consent of the minister to expand the existing mining right footprint of the Zandberg sand mine of the farm Zandberg fontein No 97, Robertson with 108.3851 ha, in terms of Section 102 of the MPRDA, 2002. WC 30/5/1/2/2/87 MR

Kind Regards/Vriendelike Groete
Marlene Lingenfelder
Project Administrator





From:postmaster@GMS.localTo:oratile.soldaat@drdlr.gov.zaSent:28 January 2020 12:09 PM

Subject: Delivered: Section 102 - WC 30/5/1/2/2/87 MR - DRDLR

Your message has been delivered to the following recipients:

oratile.soldaat@drdlr.gov.za

Subject: Section 102 - WC 30/5/1/2/2/87 MR - DRDLR



From:postmaster@GMS.localTo:juanita.fortuin@drdlr.gov.zaSent:28 January 2020 12:09 PM

Subject: Delivered: Section 102 - WC 30/5/1/2/2/87 MR - DRDLR

Your message has been delivered to the following recipients:

juanita.fortuin@drdlr.gov.za

Subject: Section 102 - WC 30/5/1/2/2/87 MR - DRDLR



From: Juanita Fortuin < Juanita.Fortuin@drdlr.gov.za>

To: Marlene Lingenfelder **Sent:** 28 January 2020 02:48 PM

Subject: Read: Section 102 - WC 30/5/1/2/2/87 MR - DRDLR

Your message

To:

Subject: Section 102 - WC 30/5/1/2/2/87 MR - DRDLR

Sent: Tuesday, January 28, 2020 2:48:16 PM (UTC+02:00) Harare, Pretoria

was read on Tuesday, January 28, 2020 2:48:02 PM (UTC+02:00) Harare, Pretoria.

PROOF OF CORRESPONDENCE WITH DEPARTMENT OF SOCIAL DEVELOPMENT ON 28 JANUARY 2020



From: Marlene Lingenfelder
Sent: 28 January 2020 12:08 PM

To:'Robert.Macdonald@westerncape.gov.za'Subject:Section 102 - WC 30/5/1/2/2/87 MR - DOSAttachments:Zandberg Reg 2.2.pdf; BID - Zandberg S102.pdf

Good day

RE: NOTICE OF APPLICATION IN TERMS OF SECTION 102 OF THE MINERALS AND PETROLEUM RESOURCES DEVELOPMENT ACT, 2002 (ACT NO 28 OF 2002) AND THE NATIONAL ENVIRONMENTAL MANAGEMENT ACT, 1998 (ACT 107 OF 1998 NEMA) AS WELL AS THE ENVIRONMENTAL IMPACT ASSESSMENT REGULATIONS, 2014 (AS AMENDED 2017).

Please find attached notification that the MR Holder intends submitting an application for consent of the minister to expand the existing mining right footprint of the Zandberg sand mine of the farm Zandberg fontein No 97, Robertson with 108.3851 ha, in terms of Section 102 of the MPRDA, 2002. WC 30/5/1/2/2/87 MR

Kind Regards/Vriendelike Groete
Marlene Lingenfelder
Project Administrator



Tel: 021 851 2673 Fax: 086 546 0579

Unit MO1, No 36 AECI site Baker Square, Paardevlei De Beers Avenue Somerset West 7130

Suite 62, Private Bag x15 Somerset West, 7129



From: postmaster@westerncape.gov.za

To: Robert.Macdonald@westerncape.gov.za

Sent: 28 January 2020 12:08 PM

Subject: Delivered: Section 102 - WC 30/5/1/2/2/87 MR - DOS

Your message has been delivered to the following recipients:

Robert.Macdonald@westerncape.gov.za

Subject: Section 102 - WC 30/5/1/2/2/87 MR - DOS





10.

PROOF OF CORRESPONDENCE WITH DEPARTMENT OF TRANSPORT AND PUBLIC WORKS ON 28 JANUARY 2020



From: Marlene Lingenfelder
Sent: 28 January 2020 12:10 PM

To: 'Jacqui.Gooch@westerncape.gov.za'; 'johannes.pienaar@westerncape.gov.za'

Subject: Section 102 - WC 30/5/1/2/2/87 MR - Transport **Attachments:** Zandberg Reg 2.2.pdf; BID - Zandberg S102.pdf

Good day

RE: NOTICE OF APPLICATION IN TERMS OF SECTION 102 OF THE MINERALS AND PETROLEUM RESOURCES DEVELOPMENT ACT, 2002 (ACT NO 28 OF 2002) AND THE NATIONAL ENVIRONMENTAL MANAGEMENT ACT, 1998 (ACT 107 OF 1998 NEMA) AS WELL AS THE ENVIRONMENTAL IMPACT ASSESSMENT REGULATIONS, 2014 (AS AMENDED 2017).

Please find attached notification that the MR Holder intends submitting an application for consent of the minister to expand the existing mining right footprint of the Zandberg sand mine of the farm Zandberg fontein No 97, Robertson with 108.3851 ha, in terms of Section 102 of the MPRDA, 2002. WC 30/5/1/2/2/87 MR

Kind Regards/Vriendelike Groete

Marlene Lingenfelder

Project Administrator



Tel: 021 851 2673 Fax: 086 546 0579

Unit MO1, No 36 AECI site Baker Square, Paardevlei De Beers Avenue Somerset West 7130

Suite 62, Private Bag x15 Somerset West, 7129



From:postmaster@westerncape.gov.zaTo:Jacqui.Gooch@westerncape.gov.za

Sent: 28 January 2020 12:14 PM

Subject: Delivered: Section 102 - WC 30/5/1/2/2/87 MR - Transport

Your message has been delivered to the following recipients:

Jacqui.Gooch@westerncape.gov.za

Subject: Section 102 - WC 30/5/1/2/2/87 MR - Transport





From: postmaster@westerncape.gov.za **To:** johannes.pienaar@westerncape.gov.za

Sent: 28 January 2020 12:12 PM

Subject: Delivered: Section 102 - WC 30/5/1/2/2/87 MR - Transport

Your message has been delivered to the following recipients:

johannes.pienaar@westerncape.gov.za

Subject: Section 102 - WC 30/5/1/2/2/87 MR - Transport



From: Johannes Pienaar < Johannes. Pienaar@westerncape.gov.za>

To: Marlene Lingenfelder **Sent:** 28 January 2020 07:04 PM

Subject: Read: Section 102 - WC 30/5/1/2/2/87 MR - Transport

Your message

To:

Subject: Section 102 - WC 30/5/1/2/2/87 MR - Transport

Sent: Tuesday, January 28, 2020 7:04:26 PM (UTC+02:00) Harare, Pretoria

was read on Tuesday, January 28, 2020 7:04:06 PM (UTC+02:00) Harare, Pretoria.

10.

ACKNOWLEDGEMENT OF RECEIPT RECEIVED FROM DEPARTMENT OF TRANSPORT AND PUBLIC WORKS ON 30 JANUARY 2020



From: Lyle Martin < Lyle.Martin@westerncape.gov.za>

Sent: 30 January 2020 11:24 AM **To:** Marlene Lingenfelder

Subject: TPW/CFS/RP/LUD/REZ/SUB-04/133 (Job 25240) - Pt 4 Farm Zandbergfontein 97,

Robertson

Good Day

1. Receipt is herewith acknowledged of your letter/email dated 28 January 2020.

2. Kindly note that the matter is receiving attention and that a further communication will be addressed to you as soon as circumstances permit.

Lyle Martin

Administrative Clerk: Road Planning

Road Management Transport and Public Works Western Cape Government

Address: 9 Dorp Street, Cape Town 8001; PO Box 2603, Cape Town 8000

Tel: +27 21 483 2419

E-mail: Lyle.Martin@westerncape.gov.za **Website:** www.westerncape.gov.za

If you are not the intended recipient you may not copy or deliver this message to anyone."

[&]quot;All views or opinions expressed in this electronic message and its attachments are the view of the sender and do not necessarily reflect the views and opinions of the Western Cape Government (the WCG). No employee of the WCG is entitled to conclude a binding contract on behalf of the WCG unless he/she is an accounting officer of the WCG, or his or her authorised representative. The information contained in this message and its attachments may be confidential or privileged and is for the use of the named recipient only, except where the sender specifically states otherwise.

11.

PROOF OF CORRESPONDENCE WITH DEPARTMENT OF WATER AND SANITATION ON 28 JANUARY 2020



From: Marlene Lingenfelder
Sent: 28 January 2020 12:11 PM

To: 'Lintnaar-StraussM@dwa.gov.za'; 'NdobeniN2@dws.gov.za'

Subject: Section 102 - WC 30/5/1/2/2/87 MR - DWS **Attachments:** Zandberg Reg 2.2.pdf; BID - Zandberg S102.pdf

Good day

RE: NOTICE OF APPLICATION IN TERMS OF SECTION 102 OF THE MINERALS AND PETROLEUM RESOURCES DEVELOPMENT ACT, 2002 (ACT NO 28 OF 2002) AND THE NATIONAL ENVIRONMENTAL MANAGEMENT ACT, 1998 (ACT 107 OF 1998 NEMA) AS WELL AS THE ENVIRONMENTAL IMPACT ASSESSMENT REGULATIONS, 2014 (AS AMENDED 2017).

Please find attached notification that the MR Holder intends submitting an application for consent of the minister to expand the existing mining right footprint of the Zandberg sand mine of the farm Zandberg fontein No 97, Robertson with 108.3851 ha, in terms of Section 102 of the MPRDA, 2002. WC 30/5/1/2/2/87 MR

Kind Regards/Vriendelike Groete
Marlene Lingenfelder
Project Administrator



Tel: 021 851 2673 Fax: 086 546 0579

Unit MO1, No 36 AECI site Baker Square, Paardevlei De Beers Avenue Somerset West 7130

Suite 62, Private Bag x15 Somerset West, 7129



From: Mail Delivery System <Mailer-Daemon@smtpcorp.com>
To: Lintnaar-StraussM@dwa.gov.za; NdobeniN2@dws.gov.za

Sent: 28 January 2020 12:38 PM

Subject: Delivered: Section 102 - WC 30/5/1/2/2/87 MR - DWS


Your message has been delivered to the following recipients:

<u>Lintnaar-StraussM@dwa.gov.za</u>

NdobeniN2@dws.gov.za

Subject: Section 102 - WC 30/5/1/2/2/87 MR - DWS





11.

RESPONSE RECEIVED FROM THE DEPARTMENT OF WATER AND SANITATION ON 28 JANUARY 2020



From: Ndobeni Nelisa (BVL) <NdobeniN2@dws.gov.za>

Sent: 28 January 2020 01:57 PM **To:** Marlene Lingenfelder

Subject: RE: Section 102 - WC 30/5/1/2/2/87 MR - DWS

Marlene,

Please liaise with the Breede Gouritz CMA as the mine falls within their jurisdiction.

Regards

From: Marlene Lingenfelder [mailto:admin@greenmined.co.za]

Sent: 28 January 2020 12:37 PM

To: Lintnaar-Strauss Melissa (BVL); Ndobeni Nelisa (BVL) **Subject:** Section 102 - WC 30/5/1/2/2/87 MR - DWS

Good day

RE: NOTICE OF APPLICATION IN TERMS OF SECTION 102 OF THE MINERALS AND PETROLEUM RESOURCES DEVELOPMENT ACT, 2002 (ACT NO 28 OF 2002) AND THE NATIONAL ENVIRONMENTAL MANAGEMENT ACT, 1998 (ACT 107 OF 1998 NEMA) AS WELL AS THE ENVIRONMENTAL IMPACT ASSESSMENT REGULATIONS, 2014 (AS AMENDED 2017).

Please find attached notification that the MR Holder intends submitting an application for consent of the minister to expand the existing mining right footprint of the Zandberg sand mine of the farm Zandberg fontein No 97, Robertson with 108.3851 ha, in terms of Section 102 of the MPRDA, 2002. WC 30/5/1/2/2/87 MR

Kind Regards/Vriendelike Groete
Marlene Lingenfelder
Project Administrator



"the goal isn't to live forever, it is to protect a planet that will"



DISCLAIMER: This message and any attachments are confidential and intended solely for the addressee. If you have received this message in error, please notify the system manager/sender. Any unauthorized use, alteration or dissemination is prohibited. The Department of Water and Sanitation further accepts no

12.

PROOF OF CORRESPONDENCE WITH DEPARTMENT OF WATER AND SANITATION – PROVINCIAL ON 28 JANUARY 2020



From: Marlene Lingenfelder

Sent: 28 January 2020 12:12 PM

To: 'KhanR@dwa.gov.za'

Subject: Section 102 - WC 30/5/1/2/2/87 MR - DWS PROVINCIAL

Attachments: Zandberg Reg 2.2.pdf; BID - Zandberg S102.pdf

Good day

RE: NOTICE OF APPLICATION IN TERMS OF SECTION 102 OF THE MINERALS AND PETROLEUM RESOURCES DEVELOPMENT ACT, 2002 (ACT NO 28 OF 2002) AND THE NATIONAL ENVIRONMENTAL MANAGEMENT ACT, 1998 (ACT 107 OF 1998 NEMA) AS WELL AS THE ENVIRONMENTAL IMPACT ASSESSMENT REGULATIONS, 2014 (AS AMENDED 2017).

Please find attached notification that the MR Holder intends submitting an application for consent of the minister to expand the existing mining right footprint of the Zandberg sand mine of the farm Zandberg fontein No 97, Robertson with 108.3851 ha, in terms of Section 102 of the MPRDA, 2002. WC 30/5/1/2/2/87 MR

Kind Regards/Vriendelike Groete

Marlene Lingenfelder

Project Administrator



Tel: 021 851 2673 Fax: 086 546 0579

Unit MO1, No 36 AECI site Baker Square, Paardevlei De Beers Avenue Somerset West 7130

Suite 62, Private Bag x15 Somerset West, 7129



From: Mail Delivery System <Mailer-Daemon@smtpcorp.com>

To: KhanR@dwa.gov.za

Sent: 28 January 2020 12:16 PM

Subject: Delivered: Section 102 - WC 30/5/1/2/2/87 MR - DWS PROVINCIAL

Your message has been delivered to the following recipients:

KhanR@dwa.gov.za

Subject: Section 102 - WC 30/5/1/2/2/87 MR - DWS PROVINCIAL







PROOF OF CORRESPONDENCE WITH ESKOM LTD ON 28 JANUARY 2020



From: Marlene Lingenfelder

Sent: 28 January 2020 12:14 PM

To: 'toni.parkes@eskom.co.za'

Subject: Section 102 - WC 30/5/1/2/2/87 MR - ESKOM **Attachments:** Zandberg Reg 2.2.pdf; BID - Zandberg S102.pdf

Good day

RE: NOTICE OF APPLICATION IN TERMS OF SECTION 102 OF THE MINERALS AND PETROLEUM RESOURCES DEVELOPMENT ACT, 2002 (ACT NO 28 OF 2002) AND THE NATIONAL ENVIRONMENTAL MANAGEMENT ACT, 1998 (ACT 107 OF 1998 NEMA) AS WELL AS THE ENVIRONMENTAL IMPACT ASSESSMENT REGULATIONS, 2014 (AS AMENDED 2017).

Please find attached notification that the MR Holder intends submitting an application for consent of the minister to expand the existing mining right footprint of the Zandberg sand mine of the farm Zandberg fontein No 97, Robertson with 108.3851 ha, in terms of Section 102 of the MPRDA, 2002. WC 30/5/1/2/2/87 MR

Kind Regards/Vriendelike Groete

Marlene Lingenfelder

Project Administrator



Tel: 021 851 2673 Fax: 086 546 0579

Unit MO1, No 36 AECI site Baker Square, Paardevlei De Beers Avenue Somerset West 7130

Suite 62, Private Bag x15 Somerset West, 7129

"the goal isn't to live forever, it is to protect a planet that will"



PROOF OF CORRESPONDENCE WITH HERITAGE WESTERN CAPE ON 28 JANUARY 2020



From: Marlene Lingenfelder
Sent: 28 January 2020 12:15 PM

To:'waseefa.dhansay@westerncape.gov.za'Subject:Section 102 - WC 30/5/1/2/2/87 MR - HWCAttachments:Zandberg Reg 2.2.pdf; BID - Zandberg S102.pdf

Good day

RE: NOTICE OF APPLICATION IN TERMS OF SECTION 102 OF THE MINERALS AND PETROLEUM RESOURCES DEVELOPMENT ACT, 2002 (ACT NO 28 OF 2002) AND THE NATIONAL ENVIRONMENTAL MANAGEMENT ACT, 1998 (ACT 107 OF 1998 NEMA) AS WELL AS THE ENVIRONMENTAL IMPACT ASSESSMENT REGULATIONS, 2014 (AS AMENDED 2017).

Please find attached notification that the MR Holder intends submitting an application for consent of the minister to expand the existing mining right footprint of the Zandberg sand mine of the farm Zandberg fontein No 97, Robertson with 108.3851 ha, in terms of Section 102 of the MPRDA, 2002. WC 30/5/1/2/2/87 MR

Kind Regards/Vriendelike Groete
Marlene Lingenfelder
Project Administrator



Tel: 021 851 2673 Fax: 086 546 0579

Unit MO1, No 36 AECI site Baker Square, Paardevlei De Beers Avenue Somerset West 7130

Suite 62, Private Bag x15 Somerset West, 7129

"the goal isn't to live forever, it is to protect a planet that will"



From: postmaster@westerncape.gov.za

To: waseefa.dhansay@westerncape.gov.za

Sent: 28 January 2020 12:22 PM

Subject: Delivered: Section 102 - WC 30/5/1/2/2/87 MR - HWC

Your message has been delivered to the following recipients:

waseefa.dhansay@westerncape.gov.za

Subject: Section 102 - WC 30/5/1/2/2/87 MR - HWC



RESPONSE RECEIVED FROM HERITAGE WESTERN CAPE ON 28 JANUARY 2020



From: Waseefa Dhansay <Waseefa.Dhansay@westerncape.gov.za>

Sent: 28 January 2020 12:29 PM **To:** Marlene Lingenfelder

Subject: RE: Section 102 - WC 30/5/1/2/2/87 MR - HWC

Attachments: image004.wmz

Dear Marlene

The email below refers,

Please note the proposed expansion of the Zandeberg sand mine will require a formal submission of a NID in order for HWC to provide a comment.

HWC Committee Meeting Schedule 2020, 2021 and 2022

https://hwc.org.za/node/2119

Kind regards,

Waseefa Dhansay

Assistant Director: Professional Services
Heritage Resource Management Services
Heritage Western Cape

3rd Floor, Protea Assurance Building Green Market Square

Cape Town 8001

Telephone: 021 483 9689

Email: waseefa.dhansay@westerncape.gov.za

Website: https://www.hwc.org.za



Erfenis Wes-Kaap Heritage Western Cape

From: Marlene Lingenfelder <admin@greenmined.co.za>

Sent: Tuesday, January 28, 2020 12:20 PM

To: Waseefa Dhansay < Waseefa. Dhansay @westerncape.gov.za>

Subject: Section 102 - WC 30/5/1/2/2/87 MR - HWC

Good day

RE: NOTICE OF APPLICATION IN TERMS OF SECTION 102 OF THE MINERALS AND PETROLEUM RESOURCES DEVELOPMENT ACT, 2002 (ACT NO 28 OF 2002) AND THE NATIONAL ENVIRONMENTAL MANAGEMENT ACT, 1998 (ACT 107 OF 1998 NEMA) AS WELL AS THE ENVIRONMENTAL IMPACT ASSESSMENT REGULATIONS, 2014 (AS AMENDED 2017).

Please find attached notification that the MR Holder intends submitting an application for consent of the minister to expand the existing mining right footprint of the Zandberg sand mine of the farm Zandberg fontein No 97, Robertson with 108.3851 ha, in terms of Section 102 of the MPRDA, 2002. WC 30/5/1/2/2/87 MR

PROOF OF SUBMISSION OF NID SEND TO HERITAGE WESTERN CAPE ON 4 FEBRUARY 2020





Name Zandbergfontein Trust

Telephone 023 615 1851

Address Zandberg fontein farm, Robertson, 6705

NOTIFICATION OF INTENT TO DEVELOP

E-mail

zandberg@barvallei.co.za

Completion of this form is required by Heritage Western Cape for the initiation of all impact assessment processes under Section 38(1) & (8) of the National Heritage Resources Act (NHRA).

Whilst it is not a requirement, it may expedite processes and in particular avoid calls for additional information if certain of the information required in this form is provided by a heritage specialist/s with the necessary qualifications, skills and experience.

A. APPLICABILITY OF THE NATIONAL ENVIRONMENTAL MANAGEMENT ACT (NEMA)

HWC Case Number: 20013103		DEADP Reference Number:		
NOTE:	all NHRA Section 38(8) processes where DEADP is t	velopment Planning) reference number must be included in the decision making authority under NEMA. The effect of this stated with DEADP prior to the NHRA process with HWC.		
If a DEADP reference number is not entered above please check one of the following boxes:				
⊠ ur	This application is made in terms of Section 38(8) of the NHRA and an application under NEMA has been made to the following authority: Department of Mineral Resources (DMR)			
This development will not require a NEMA application.				
NOTE:	Making an incorrect statement or providing incorrect information in this part of the form may result in all or part of the application having to be reconsidered by HWC in the future, or submission of a new application.			
B. BASIC DETAILS				
PROPERTY DETAILS:				
Name of property: Portion 4 of the farm Zandberg fontein No 97				
Street address or location (eg: off R44): Approximately 7 km south-west of Robertson				
Erf or farm number/s:		Coordinates: -33.846357°S 19.806248°E		
Portion 4 of the farm Zandberg fontein No 97 (A logical centre point. Format based on WGS84.)				
Town or District: Robertson		Responsible Municipality: Langeberg Local Municipality		
Extent of property: 552.9114 ha		Current use: Agriculture and small scale sand mining.		
Predominant land use/s of surrounding properties: Agriculture				
REGISTERED OWNER OF PROPERTY:				

Cell 084 626 1836



WAYBILL



Waybill No. 4392119

Delivery on behalf of: B&E International (Pty) Ltd

Customer ref

Zandberd NID

Greenmined Environmental (Pty) Ltd

36 Bakers Square Block One

De Beers Avenue, Paardevlei **Collect From**

Somerset West

Somerset West

Heritage Western Cape

Protea Assurance Building; 3rd Floor

142 Longmarket Street

Cape Town City Centre

Cape Town

Contact Person

Telephone No.

Marlene Lingenfelder

0218512673

Collect After

Time 14:30 Date 04 Feb 2020

Contact Person

Deliver To

Telephone No.

Deliver Before

Receiver's Name

Me. Waseefa Dhansay

021 483 5933

Time 16:00 Date 05 Feb 2020

Sender's Name

Signature

Time & Date

No. items sent

M. Lingenfelder

4-02-2020

Signature

Time & Date

No. items received

Please record any discrepancy in space below

Type of Parcel: Envelope (C-15-14.8-ONX)

Collecting Driver's Signature

Delivery Drivers's Signature

Fold Here ---

Special

Instructions

Please get a stamp from the department on the Proof of delivey

Customer ref

Zandberd NID

Deliver before

Time 16:00 Date 05 Feb 2020

Deliver to

Me. Waseefa Dhansay, Heritage Western Cape, Protea Assurance Building; 3rd Floor,

142 Longmarket Street, Cape Town City Centre, Cape Town

4392119

RESPONSE RECEIVED FROM HERITAGE WESTERN CAPE ON 19 FEBRUARY 2020



REGISTERED MAIL

Our Ref: HM/CAPE WINELANDS/ROBERTSON/

REM AND PTN 4 OF FARM ZANDBERGFONTEIN 97

Case No.: 20013103AS0210E Enquiries: Andrew September

andrew.september@westerncape.gov.za E-mail:

Tel 021 483 9543 Date: 19 February 2020

Christine Fouche Postnet Suite 62 Private bage X15 Somerset West 7129



RESPONSE TO NOTIFICATION OF INTENT TO DEVELOP: HIA REQUIRED In terms of Section 38(8) of the National Heritage Resources Act (Act 25 of 1999) and the Western Cape Provincial Gazette 6061, Notice 298 of 2003

NOTIFICATION OF INTENT TO DEVELOP: PROPOSED EXPANSION OF SAND MINE ON THE REMAINDER AND PORTION 4 OF FARM ZANDBERGFONTEIN 97, ROBERTSON, SUBMITTED IN TERMS OF SECTION 38(8) OF THE NATIONAL HERITAGE RESOURCES ACT (ACT 25 OF 1999)

CASE NUMBER: 20013103AS0210E

The matter above has reference. Heritage Western Cape is in receipt of your application for the above matter received on 10 February 2020. This matter was discussed at the Heritage Officials Meeting held on 17 February 2020.

You are hereby notified that, since there is reason to believe that the proposed development will impact on heritage resources, HWC requires that a Heritage Impact Assessment (HIA) that satisfies the provisions of section 38(3) of the NHRA be submitted. This HIA must have specific reference to the following:

- Archaeological Impact Assessment;
- Palaeontological Impact Assessment;

The required HIA must have an integrated set of recommendations. The comments of relevant registered conservation bodies and the relevant Municipality must be requested and included in the HIA where provided. Proof of these requests must be supplied.

Please note, should you require the HIA to be submitted as a Phased HIA, a written request must be submitted to HWC prior to submission. HWC reserves the right to determine whether a phased HIA is acceptable on a case by case basis.

This decision is subject to an appeal period of 14 working days. The appeal period shall be taken from the date above. It should be noted that for an appeal to be deemed valid it must refer to the decision, it must be submitted by the due date and it must set out the grounds of the appeal. Appeals must be addressed to the official named above and it is the responsibility of the appellant to confirm that the appeal has been received within the appeal period.

Applicants are strongly advised to review and adhere to the time limits contained the Standard Operational Procedure (SOP) between DEADP and HWC. The SOP can be found using the following link http://www.hwc.org.za/node/293

HWC reserves the right to request additional information as required.

Should you have any further queries, please contact the official above and quote the case number.

Yours faithfully

Axolisi Dlamuke

Chief Executive Officer, Heritage Western Cape www.westerncape.gov.za/cas

Green Market Square, Cape Town, 8000 • Postal Address: P.O. Box 1665, Cape Town, 8000

Straatadres: Protea Assuransie-gebou, Groentemarkplein, Kaapstad, 8000 • Posadres: Posbus 1665, Kaapstad, 8000

• Tel: +27 (0)21 483 5959 • E-pos: ceoheritage@westerncape.gov.za

Idilesi yendawo: kumgangatho 3, kwisakhiwo iprotea Assurance, Greenmarket Square, ekapa, 8000 • Idilesi yeposi: Inombolo yebhokisi

RESPONSE SEND TO HERITAGE WESTERN CAPE ON 24 FEBRUARY 2020



Christine Fouche From:

24 February 2020 01:21 PM Sent: To: Andrew T September Cc: Marlene Lingenfelder

RE: S38 NID RESPONSE FOR PROPOSED SAND MIND ZANDBERGFONTEIN Subject:

ROBERTSON

Dear Mr September

Greenmined herewith acknowledge receipt of your response to the NID submitted for the proposed expansion of the sand mining footprint of Zandberg Sandput (Pty) Ltd in the Robertson area.

We are in the process of appointing the specialists, and will provide you with the reports in due course.

We trust that you find this in order. Please do not hesitate to contact me in the event of any uncertainties.

Kind Regards/Vriendelike Groete

Ms Christine Fouche **Senior Environmental Consultant**



Cell: 082 811 8514 Fax: 086 546 0579

Head Office:

Unit MO1, No 36 AECI site Baker Square, Paardevlei De Beers Avenue Somerset West 7130

Tel: 021 851 2673

KwaZulu-Natal Branch: P.O. Box 377 Ballito 4420

"the goal isn't to live forever, it is to protect a planet that will"

DISCLAIMER: This e-mail, the information that it contains and any files transmitted with it are confidential and are intended solely for the individuals or entity to which it has been addressed. If you are not the intended recipient you are hereby notified that any disclosure, copying, distribution or use of the content in any way is strictly prohibited and may give rise to claims against you. Please notify the sender of the error immediately. Any views contained herein are those of the sender unless specifically stated to be those of Greenmined Environmental (Pty) Ltd. It is not represented, warranted or guaranteed that the integrity of this communication has been maintained, nor that it is free of errors, viruses, interception or interference.



lease consider the environment before printing this e-mail



The rains are coming, what are you doin capture rainwater for reuse?

From: Andrew T September [mailto:Andrew.September@westerncape.gov.za]

Sent: 19 February 2020 11:51

To: Christine Fouche

Subject: S38 NID RESPONSE FOR PROPOSED SAND MIND ZANDBERGFONTEIN ROBERTSON

Afternoon Christine



PROOF OF CORRESPONDENCE WITH LANGEBERG LOCAL MUNICIPALITY ON 28 JANUARY 2020



From: Marlene Lingenfelder
Sent: 28 January 2020 12:15 PM

To: 'tbrunings@langeberg.gov.za'; 'mm@langeberg.gov.za'

Subject: Section 102 - WC 30/5/1/2/2/87 MR - LLM **Attachments:** Zandberg Reg 2.2.pdf; BID - Zandberg S102.pdf

Good day

RE: NOTICE OF APPLICATION IN TERMS OF SECTION 102 OF THE MINERALS AND PETROLEUM RESOURCES DEVELOPMENT ACT, 2002 (ACT NO 28 OF 2002) AND THE NATIONAL ENVIRONMENTAL MANAGEMENT ACT, 1998 (ACT 107 OF 1998 NEMA) AS WELL AS THE ENVIRONMENTAL IMPACT ASSESSMENT REGULATIONS, 2014 (AS AMENDED 2017).

Please find attached notification that the MR Holder intends submitting an application for consent of the minister to expand the existing mining right footprint of the Zandberg sand mine of the farm Zandberg fontein No 97, Robertson with 108.3851 ha, in terms of Section 102 of the MPRDA, 2002. WC 30/5/1/2/2/87 MR

Kind Regards/Vriendelike Groete

Marlene Lingenfelder

Project Administrator



Tel: 021 851 2673 Fax: 086 546 0579

Unit MO1, No 36 AECI site Baker Square, Paardevlei De Beers Avenue Somerset West 7130

Suite 62, Private Bag x15 Somerset West, 7129

"the goal isn't to live forever, it is to protect a planet that will"



REGISTRATION AS AN I&AP RECEIVED FROM LANGEBERG LOCAL MUNICIPALITY ON 28 JANUARY 2020





BACKGROUND INFORMATION DOCUMENT

PTN 4 / ZAND BERG FONTEIN 97: ROBERTSON - Proposed expansion of Sand Mine

CONTACT DETAILS

Name/Name	TRACT BRUNINGS	
Organisation/Instansie	LANGEBERG MUNICIPALITY	
Interest/Belange	hand Use Planning Application	
Postal Address/Pos Adres	3 Pier Relief St Martagu 6720	
Tel	023-6148000	
Fax/Faks	023-614-1841	
E-mail/E-pos	tbrunings@langeberg.gov.zo	
-Ai	admin & langeberg, gov. za	

COMMENTS/ OPMERKINGS

Object / No Objection:	Await Application - Scaping Report.
Request additional information:	Environmental Assessment - botanical. Visual impact.
Concerns:	(1) Scale - necessary? (10 xsize of existing) - desirable? (CBA)
	(2) BID Pg I, under "Project Proposal" states that the area is "currently used to agric, purposes". This is not correct - currently pristric radiual vegetation. (3) BID Pg 8, states "a coverplimil the planted > ratural vegetation should be re-established if the area is permitted to be mined.

Signature: TB 90

AKCNOWLEGEMENT OF RECEIPT SEND TO LANGEBERG LOCAL MUNICIPALITY ON 30 JANUARY 2020



From: Christine Fouche

Sent: 30 January 2020 10:54 AM

To: Tracy Brunings

Cc: Marlene Lingenfelder; Langeberg Municipality; Kobus Brand; Maynard Johnson **Subject:** RE: Section 102 - WC 30/5/1/2/2/87 MR - LLM: PROPOSED EXPANSION OF

ZANDBERG SAND MINE: PTN 4 OF ZAND BERG FONTEIN 97, ROBERTSON

Dear Tracy

Greenmined Environmental herewith thank you for your interest in the project, and acknowledge receipt of your correspondence received 28 January 2020 regarding the proposed Section 102 amendment application to be submitted on behalf of Zandberg Sandput (Pty) Ltd.

We registered the Langeberg Municipality as a stakeholder on the project, and will henceforth keep you posted on the progress of the Environmental Impact Assessment process as well as supply you with a copy of the draft scoping report (DSR) for your perusal.

We take note of your concerns as listed in the attached BID. We will include your correspondence in the DSR and assess it as part of the Draft Environmental Impact Assessment Report that will also be available for your perusal. In the interim, please note that although the proposed extension extends over ±108 ha, it is proposed that the current 1 ha strip-mining method continues should the application be approved. In light of this the mined out area (1 ha) will be rehabilitated prior to the mining of a consecutive strip (1 ha). The botanist was tasked to identify sensitive areas where mining should not be allowed. The findings of the specialist will be incorporated into the DEIAR to be distributed for perusal and commenting.

We trust you find this in order. Please do not hesitate to contact me in the event of any uncertainties.

Kind Regards/Vriendelike Groete

Ms Christine Fouche

Senior Environmental Consultant



Cell: 082 811 8514 Fax: 086 546 0579

Head Office:

Unit MO1, No 36 AECI site Baker Square, Paardevlei De Beers Avenue Somerset West

7130

Tel: 021 851 2673

KwaZulu-Natal Branch: P.O. Box 377

Ballito

4420

"the goal isn't to live forever, it is to protect a planet that will"

DISCLAIMER: This e-mail, the information that it contains and any files transmitted with it are confidential and are intended solely for the individuals or entity to which it has been addressed. If you are not the intended recipient you are hereby notified that any disclosure, copying, distribution or use of the content in any way is strictly prohibited and may give rise to claims against you. Please notify the sender of the error immediately. Any views contained herein are those of the sender unless specifically stated to be those of Greenmined Environmental (Pty) Ltd. It is not represented, warranted or guaranteed that the integrity of this communication has been maintained, nor that it is free of errors, viruses, interception or interference.



Please consider the environment before printing this e-mail

From: Tracy Brunings <tbrunings@langeberg.gov.za>

To: Christine Fouche

Sent: 30 January 2020 12:08 PM

Subject: Read: Section 102 - WC 30/5/1/2/2/87 MR - LLM: PROPOSED EXPANSION OF

ZANDBERG SAND MINE: PTN 4 OF ZAND BERG FONTEIN 97, ROBERTSON

Your message

To:

Subject: Section 102 - WC 30/5/1/2/2/87 MR - LLM: PROPOSED EXPANSION OF ZANDBERG SAND MINE: PTN 4 OF ZAND BERG FONTEIN 97, ROBERTSON

Sent: Thursday, January 30, 2020 12:07:53 PM (UTC+02:00) Harare, Pretoria

was read on Thursday, January 30, 2020 12:07:35 PM (UTC+02:00) Harare, Pretoria.

PROOF OF CORRESPONDENCE WITH LANGEBERG LOCAL MUNICIPALITY WARD 5 ON 28 JANUARY 2020



From: Marlene Lingenfelder

Sent: 28 January 2020 12:16 PM

To: 'wstrauss@langeberg.gov.za'

Subject: Section 102 - WC 30/5/1/2/2/87 MR - WARD 5 **Attachments:** Zandberg Reg 2.2.pdf; BID - Zandberg S102.pdf

Good day

RE: NOTICE OF APPLICATION IN TERMS OF SECTION 102 OF THE MINERALS AND PETROLEUM RESOURCES DEVELOPMENT ACT, 2002 (ACT NO 28 OF 2002) AND THE NATIONAL ENVIRONMENTAL MANAGEMENT ACT, 1998 (ACT 107 OF 1998 NEMA) AS WELL AS THE ENVIRONMENTAL IMPACT ASSESSMENT REGULATIONS, 2014 (AS AMENDED 2017).

Please find attached notification that the MR Holder intends submitting an application for consent of the minister to expand the existing mining right footprint of the Zandberg sand mine of the farm Zandberg fontein No 97, Robertson with 108.3851 ha, in terms of Section 102 of the MPRDA, 2002. WC 30/5/1/2/2/87 MR

Kind Regards/Vriendelike Groete

Marlene Lingenfelder

Project Administrator



Tel: 021 851 2673 Fax: 086 546 0579

Unit MO1, No 36 AECI site Baker Square, Paardevlei De Beers Avenue Somerset West 7130

Suite 62, Private Bag x15 Somerset West, 7129

"the goal isn't to live forever, it is to protect a planet that will"



Mail Delivery System <Mailer-Daemon@smtpcorp.com> From:

To: wstrauss@langeberg.gov.za 28 January 2020 12:25 PM Sent:

Delivered: Section 102 - WC 30/5/1/2/2/87 MR - WARD 5 **Subject:**

Your message has been delivered to the following recipients:

wstrauss@langeberg.gov.za

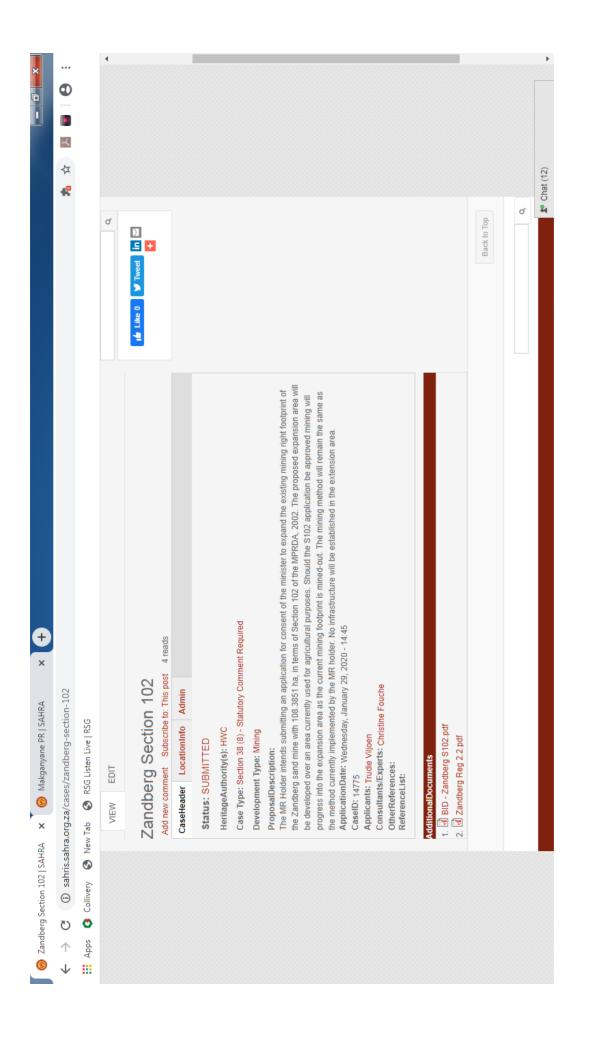
Subject: Section 102 - WC 30/5/1/2/2/87 MR - WARD 5





UPLOAD ONTO SOUTH AFRICAN HERITAGE RESOURCES AGENCY (SAHRA) ON 30 JANUARY 2020





NOTIFICATION OF I & AP'S AND NEIGHBOURS

No	Name	Interest
18	Lamaison Goree Trust	Neighbours: ➢ Portion 0 of Zand Berg 101 ➢ Portion 0 of Zandbult 98 (P du Toit) ➢ Portion 2 (RE) of Appels Drift 107 (AN Viljoen) ➢ Portion 0 of Farm 109 (AN Viljoen)
19	Deorista 113 (Pty) Ltd ⋉ Jan Rabie	Neighbour: ➢ Portion 0 of Die Gwarries 93 ➢ Remaining Extent of Laughing Waters 96
20	Schalk Colyn Trust い Schalk Colyn	Neighbour: ⋈ Portion 2 (RE) of Klip Berg 136
21	Mazi (Pty) Ltd ⋉ Alba Lambreght	Neighbour ☆ Remainder of Farm 194
22	Deo Volente Sand-mine ℵ Deb Blake-Satchel	Interested and Affected Party



PROOF OF CORRESPONDENCE WITH LAMAISON GOREE TRUST ON 28 JANUARY 2020



From: Marlene Lingenfelder
Sent: 28 January 2020 12:20 PM

To: 'debbie@lamaison-goree.co.za'; 'pdutoit94@gmail.com'; 'jandn@telkomsa.net';

'wederom@myisp.co.za'

Subject: Section 102 - WC 30/5/1/2/2/87 MR - Lamaison Goree Trust

Attachments: Zandberg Reg 2.2.pdf; BID - Zandberg S102.pdf

Good day

RE: NOTICE OF APPLICATION IN TERMS OF SECTION 102 OF THE MINERALS AND PETROLEUM RESOURCES DEVELOPMENT ACT, 2002 (ACT NO 28 OF 2002) AND THE NATIONAL ENVIRONMENTAL MANAGEMENT ACT, 1998 (ACT 107 OF 1998 NEMA) AS WELL AS THE ENVIRONMENTAL IMPACT ASSESSMENT REGULATIONS, 2014 (AS AMENDED 2017).

Please find attached notification that the MR Holder intends submitting an application for consent of the minister to expand the existing mining right footprint of the Zandberg sand mine of the farm Zandberg fontein No 97, Robertson with 108.3851 ha, in terms of Section 102 of the MPRDA, 2002. WC 30/5/1/2/2/87 MR

Kind Regards/Vriendelike Groete
Marlene Lingenfelder
Project Administrator



"the goal isn't to live forever, it is to protect a planet that will"



From: Mail Delivery System <Mailer-Daemon@smtpcorp.com>

To: debbie@lamaison-goree.co.za; pdutoit94@gmail.com; wederom@myisp.co.za

Sent: 28 January 2020 12:32 PM

Subject: Delivered: Section 102 - WC 30/5/1/2/2/87 MR - Lamaison Goree Trust

Your message has been delivered to the following recipients:

debbie@lamaison-goree.co.za

pdutoit94@gmail.com

wederom@myisp.co.za

Subject: Section 102 - WC 30/5/1/2/2/87 MR - Lamaison Goree Trust





From: Philip & Almien du Toit - Wederom <wederom@myisp.co.za>

To: Marlene Lingenfelder **Sent:** 28 January 2020 09:38 PM

Subject: Read: Section 102 - WC 30/5/1/2/2/87 MR - Lamaison Goree Trust

Your message

To:

Subject: Read: Section 102 - WC 30/5/1/2/2/87 MR - Lamaison Goree Trust

Sent: 28 January 2020 09:39:38 PM (UTC+02:00) Harare, Pretoria

was read on 28 January 2020 09:37:49 PM (UTC+02:00) Harare, Pretoria.

PROOF OF CORRESPONDENCE WITH MR JAN RABIE ON 28 JANUARY 2020



From: Marlene Lingenfelder

Sent: 28 January 2020 12:19 PM

To: 'janrabie@gmail.com'

Subject: Section 102 - WC 30/5/1/2/2/87 MR - Jan Rabie **Attachments:** Zandberg Reg 2.2.pdf; BID - Zandberg S102.pdf

Good day

RE: NOTICE OF APPLICATION IN TERMS OF SECTION 102 OF THE MINERALS AND PETROLEUM RESOURCES DEVELOPMENT ACT, 2002 (ACT NO 28 OF 2002) AND THE NATIONAL ENVIRONMENTAL MANAGEMENT ACT, 1998 (ACT 107 OF 1998 NEMA) AS WELL AS THE ENVIRONMENTAL IMPACT ASSESSMENT REGULATIONS, 2014 (AS AMENDED 2017).

Please find attached notification that the MR Holder intends submitting an application for consent of the minister to expand the existing mining right footprint of the Zandberg sand mine of the farm Zandberg fontein No 97, Robertson with 108.3851 ha, in terms of Section 102 of the MPRDA, 2002. WC 30/5/1/2/2/87 MR

Kind Regards/Vriendelike Groete
Marlene Lingenfelder
Project Administrator



Tel: 021 851 2673 Fax: 086 546 0579

Unit MO1, No 36 AECI site Baker Square, Paardevlei De Beers Avenue Somerset West 7130

Suite 62, Private Bag x15 Somerset West, 7129

"the goal isn't to live forever, it is to protect a planet that will"



From: Mail Delivery System <Mailer-Daemon@smtpcorp.com>

To: janrabie@gmail.com
Sent: 28 January 2020 12:29 PM

Subject: Delivered: Section 102 - WC 30/5/1/2/2/87 MR - Jan Rabie

Your message has been delivered to the following recipients:

janrabie@gmail.com

Subject: Section 102 - WC 30/5/1/2/2/87 MR - Jan Rabie





PROOF OF CORRESPONDENCE WITH MR SCHALK COLYN ON 28 JANUARY 2020



From: Marlene Lingenfelder

Sent: 28 January 2020 12:25 PM

To: 'Janine@koningsrivier.co.za'

Subject: Section 102 - WC 30/5/1/2/2/87 MR - Schalk Colyn **Attachments:** Zandberg Reg 2.2.pdf; BID - Zandberg S102.pdf

Good day

RE: NOTICE OF APPLICATION IN TERMS OF SECTION 102 OF THE MINERALS AND PETROLEUM RESOURCES DEVELOPMENT ACT, 2002 (ACT NO 28 OF 2002) AND THE NATIONAL ENVIRONMENTAL MANAGEMENT ACT, 1998 (ACT 107 OF 1998 NEMA) AS WELL AS THE ENVIRONMENTAL IMPACT ASSESSMENT REGULATIONS, 2014 (AS AMENDED 2017).

Please find attached notification that the MR Holder intends submitting an application for consent of the minister to expand the existing mining right footprint of the Zandberg sand mine of the farm Zandberg fontein No 97, Robertson with 108.3851 ha, in terms of Section 102 of the MPRDA, 2002. WC 30/5/1/2/2/87 MR

Kind Regards/Vriendelike Groete
Marlene Lingenfelder
Project Administrator



Tel: 021 851 2673 Fax: 086 546 0579

Unit MO1, No 36 AECI site Baker Square, Paardevlei De Beers Avenue Somerset West 7130

Suite 62, Private Bag x15 Somerset West, 7129

"the goal isn't to live forever, it is to protect a planet that will"



From: Mail Delivery System <Mailer-Daemon@smtpcorp.com>

To:Janine@koningsrivier.co.zaSent:28 January 2020 12:33 PM

Subject: Delivered: Section 102 - WC 30/5/1/2/2/87 MR - Schalk Colyn

Your message has been delivered to the following recipients:

Janine@koningsrivier.co.za

Subject: Section 102 - WC 30/5/1/2/2/87 MR - Schalk Colyn





From: Janine@Koningsrivier.co.za
To: Marlene Lingenfelder
Sent: 28 January 2020 05:19 PM

Subject: Read: Section 102 - WC 30/5/1/2/2/87 MR - Schalk Colyn

Your message

To:

Subject: Read: Section 102 - WC 30/5/1/2/2/87 MR - Schalk Colyn Sent: 28 January 2020 05:19:30 PM (UTC+02:00) Harare, Pretoria

was read on 28 January 2020 05:19:13 PM (UTC+02:00) Harare, Pretoria.

21.

PROOF OF CORRESPONDENCE WITH ME ALBA LAMBREGHT ON 28 JANUARY 2020



From: Marlene Lingenfelder

Sent: 28 January 2020 12:18 PM

To: 'laamja12@yahoo.com'

Subject: Section 102 - WC 30/5/1/2/2/87 MR - Alba Lambreght **Attachments:** Zandberg Reg 2.2.pdf; BID - Zandberg S102.pdf

Good day

RE: NOTICE OF APPLICATION IN TERMS OF SECTION 102 OF THE MINERALS AND PETROLEUM RESOURCES DEVELOPMENT ACT, 2002 (ACT NO 28 OF 2002) AND THE NATIONAL ENVIRONMENTAL MANAGEMENT ACT, 1998 (ACT 107 OF 1998 NEMA) AS WELL AS THE ENVIRONMENTAL IMPACT ASSESSMENT REGULATIONS, 2014 (AS AMENDED 2017).

Please find attached notification that the MR Holder intends submitting an application for consent of the minister to expand the existing mining right footprint of the Zandberg sand mine of the farm Zandberg fontein No 97, Robertson with 108.3851 ha, in terms of Section 102 of the MPRDA, 2002. WC 30/5/1/2/2/87 MR

Kind Regards/Vriendelike Groete
Marlene Lingenfelder
Project Administrator



Tel: 021 851 2673 Fax: 086 546 0579

Unit MO1, No 36 AECI site Baker Square, Paardevlei De Beers Avenue Somerset West 7130

Suite 62, Private Bag x15 Somerset West, 7129

"the goal isn't to live forever, it is to protect a planet that will"



From: Mail Delivery System <Mailer-Daemon@smtpcorp.com>

To:laamja12@yahoo.comSent:28 January 2020 12:27 PM

Subject: Delivered: Section 102 - WC 30/5/1/2/2/87 MR - Alba Lambreght

Your message has been delivered to the following recipients:

laamja12@yahoo.com

Subject: Section 102 - WC 30/5/1/2/2/87 MR - Alba Lambreght



22.

REGISTRATION AS AN I&AP RECEIVED FROM ME DEBBY SATCHEL ON 10 FEBRUARY 2020



From: Deb Blake-Satchel < DebbyBlake@Satchel.co.za>

Sent: 10 February 2020 01:34 PM

To: Christine Fouche

Subject: I&AP Zandberg Sandput (Pty) Ltd

Email: Christine.f@greenmined.co.za

Dear Christine

As a resident of the La Chasseur valley, I would like to register as an Interested & Affected Party of the Zandberg Sandput (Pty) Ltd application to extend their mining footprint.

Details:

DJ Satchel: 083 520 7320

P O Box 484

Deo Volente Sand-mine, Robertson

Kind Regards

Deb Satchel

Have a GREAT day :-)

Deb Blake-Satchel 083 520 7320

22.

ACKNOWLEDGEMENT OF RECEIPT SEND TO ME DEBBY SATCHEL ON 10 FEBRUARY 2020



From: Christine Fouche

Sent: 10 February 2020 05:08 PM

To: 'Deb Blake-Satchel'
Cc: Marlene Lingenfelder

Subject: RE: I&AP Zandberg Sandput (Pty) Ltd

Tracking: Recipient Delivery

'Deb Blake-Satchel'

Marlene Lingenfelder Delivered: 2020/02/10 05:08 PM

Dear Me Satchel

Greenmined Environmental herewith thank you for your interest in the project, and acknowledge receipt of your correspondence received 10 February 2020 regarding the proposed Section 102 amendment application to be submitted on behalf of Zandberg Sandput (Pty) Ltd.

We registered you as an interested and affected party on the project, and will henceforth keep you posted on the progress of the Environmental Impact Assessment process as well as supply you with a copy of the draft scoping report (DSR) for your perusal.

We trust you find this in order. Please do not hesitate to contact me in the event of any uncertainties

Kind Regards/Vriendelike Groete

Ms Christine Fouche
Senior Environmental Consultant



Cell: 082 811 8514
Fax: 086 546 0579

Head Office:
Unit MO1, No 36 AECI site
Baker Square, Paardevlei
De Beers Avenue
Somerset West
7130
Tel: 021 851 2673

KwaZulu-Natal Branch:
P.O. Box 377
Ballito

"the goal isn't to live forever, it is to protect a planet that will"

4420

DISCLAIMER: This e-mail, the information that it contains and any files transmitted with it are confidential and are intended solely for the individuals or entity to which it has been addressed. If you are not the intended recipient you are hereby notified that any disclosure, copying, distribution or use of the content in any way is strictly prohibited and may give rise to claims against you. Please notify the sender of the error immediately. Any views contained herein are those of the sender unless specifically stated to be those of Greenmined Environmental (Pty) Ltd. It is not represented, warranted or guaranteed that the integrity of this communication has been maintained, nor that it is free of errors, viruses, interception or interference.



Please consider the environment before printing this e-mail



The rains are coming, what are you doin capture rainwater for reuse?

ON SITE NOTICES PLACED AT THE ENTRANCE TO THE SITE ON 25 JANUARY 2020







ON SITE NOTICES PLACED AT AGRI EXPRESS MARK ROBERTSON ON 25 JANUARY 2020



NOTICE OF SECTION 102 AMENDMENT APPLICATION

Notice is hereby given in terms of the Mineral and Petroleum Resources Development Act, 2002 (Act No 28 of 2002) and the National Environmental Management Act, 1998 (act 107 of 1998 NEMA) as well as the Environmental Impact Assessment Regulations 2014 (as amended

- environmental authorization to expand the existing mining footprint on a portion of Portion 4 of the farm Zandberg fontein No 97 situated in
- an application for consent of the minister to expand the existing mining right footprint of the Zandberg sand mine with 108.3851 ha, in terms

The proposed expansion area will be developed over an area currently used for agricultural purposes. Should the S102 application be approved mining will progress into the expansion area as the current mining footprint is mined-out. The mining method (strip-mining) will remain the same as the method currently implemented by the MR holder. No infrastructure will be established in the extension area.

The Section 102 (MPRDA) application triggers the following listed activities in terms of NEMA, 1998 and the EIA Regulations 2014 (as amended 2017) and therefore requires an environmental impact assessment process to obtain environmental authorization:

GNR 324 Listing Notice 3 of 2017 Activity 12:

The clearance of an area of 300 square meters or more of indigenous vegetation.

- Western Cape Province
- Within any critically endangered or endangered ecosystem listed in terms of section 52 of the NEMBA or prior to the publication of such a list within an area that has been identified as critically endangered in the National Spatial Biodiversity Assessment 2004;

GNR 325 Listing Notice 2 of 2017 Activity 15:
The clearance of an area of 20 hectare or more of indigenous vegetation.

2 of 2017 Activity 17:

ncluding the operation of that activity which requires a mining right as contemplated in section 22 of the mineral and Petroleum Resources Development Act

- (a) associated infrastructure, structures and earthworks, directly related to the extraction of a mineral resources; or
- (b) the primary processing of a mineral resource including winning, extraction, classifying, concentrating, crushing, screening or washing.
- GNR 327 Listing Notice 1 of 2017 Activity 22:

The decommissioning of any activity requiring -

- a) a closure certificate in terms of section 43 of the MPRDA; or
- b) a prospecting right, mining right, mining permit, production right or exploration right, where the throughput of the activity has reduced by 90% or more over a period of 5 years excluding where the competent authority has in writing agreed that such reduction in throughput
- GNR 327 Listing Notice 1 of 2017 Activity 28:

Residential, mixed, retail, commercial, industrial or institutional developments where such land was used for agriculture, game farming, equestrian purposes or afforestation on or after 01 April 1998 and where such development:

ii) will occur outside an urban area, where the total land to be developed is bigger than 1 hectare.

Interested and Affected Parties (I&AP's) are invited to provide written comments. I&AP's must provide their comments with their name and contact details to the environmental consultant indicated below by 02 March 2020. Should you require the documentation in another language or need

A register of I&AP's that submitted written comments or requested to be registered will be opened. All organs of state having jurisdiction in respect of the activity will also be listed on the register. Please note that only registered I&AP's will be entitled to comment on reports and plans to be submitted to the Department, provided that the party provides its name, contact details and address and discloses any direct business, financial, personal or other interest which the party may have in the approval or refusal of the application. The registered I&AP's will, in writing, within 14 (fourteen) days of the date of the decision be notified of the outcome of the application including the reasons for the decision and the right to

The contact consultant is Greenmined Environmental, Suite 62, Private Bag X15, Somerset West, 7129 or contact Christine Fouche at (082) 811 8514 or Tel (021) 851 2673, (Fax) (086) 546 0579, (email) christine.f@greenmined.co.za.

Applicant:

Zandberg Sandput (Pty) Ltd P.O. Box 717 Robertson 6705

Tel: 023 626 1836 E-mail: zandberg@barvallei.co.za





res a mining right as contemplated in section 22 of the mineral and Petroleum

- (b) the primary processing of a mineral resource including winning, extraction, classifying, correntrating, crushing, screening or keep land.
- a prospecting right, limiting gript, mining period, production in the experiment from the discount of the such reduction in the production of the such reduction in the programme over a period of 5 years excluding where the competent authority has in writing agreed that such reduction in the programme.

ments where such lend was used for agriculture, game letting.

PROOF OF ADVERT PLACED IN THE BREEDERIVIER GAZETTE ON 28 JANUARY 2020



Somerfees nou om die draai

JP Myburg

Maak gereed om op 1 Februarie te dans op die maat van die legendariese Afrikaanse sanger Theuns Jordaan se musiek by die jaarlikse Summer Picnic Concert by Overhex Winery naby Worcester.

Met ses suksesvolle solo-albums en meer as 1,5 miljoen verkope sedert 2000, is Theuns al 'n bekende in die Afrikaanse musiekbedryf.

Hierdie is die gepaste plek waar jy saam met sy gewildste liedjies kan sing terwyl jy die piekniek geniet en met 'n glas wyn kan ontspan.

Hekke open om 16:00 vir besoekers terwyl die plaaslike kunstenaar Michael Moore die piekniekgangers sal vermaak tot Theuns die verhoog gaan

Kaartjies vir die Overhexsomerpiekniekkonsert kos R250 per persoon en sluit 'n piekniekmandjie vol heerlike lekkernye in.



Theuns Jordaan is eersdaags in Worcester

Wyn is ook te koop by die geleentheid. Besoek www.webtickets.co.za vir kaartjies en nog inligting.

NOTICE OF SECTION 102 AMENDMENT APPLICATION

Notice is hereby given in terms of the Mineral and Petroleum Resources Development Act, 2002 (Act No 28 of 2002) and the National Environmental Management Act, 1998 (act 107 of 1998 NEMA) as well as the Environmental Impact Assessment Regulations 2014 (as amended 2017) that Zandberg Sandput (Pty) Ltd intends submitting an:

- application for environmental authorization to expand the existing mining footprint on a portion of Portion 4 of the farm Zandberg fontein No 97 situated in the Robertson magisterial district of the Western Cape Province.
- application for consent of the minister to expand the existing mining right footprint of the Zandberg sand mine with 108.3851 ha, in terms of Section 102 of the MPRDA, 2002.

The proposed expansion area will be developed over an area currently used for agricultural purposes. Should the \$S102\$ application be \$S102\$ applicatapproved mining will progress into the expansion area as the current mining footprint is mined-out. The mining method (strip-mining) will remain the same as the method currently implemented by the MR holder. No infrastructure will be established in the extension

The proposed Section 102 (MPRDA) application triggers the following listed activities in terms of NEMA, 1998 and the EIA Regulations 2014 (as amended 2017) and therefore requires an environmental impact assessment process to obtain environmental authorization:

- GNR 324 Listing Notice 3 of 2017 Activity 12:
 - The clearance of an area of 300 square meters or more of indigenous vegetation.

 - Within any critically endangered or endangered ecosystem listed in terms of section 52 of the NEMBA or prior to the publication of such a list, within an area that has been identified as critically endangered in the National Spatial Biodiversity Assessment 2004;
- GNR 325 Listing Notice 2 of 2017 Activity 15:
 - The clearance of an area of 20 hectare or more of indigenous vegetation.
- GNR 325 Listing Notice 2 of 2017 Activity 17:
 - Any activity including the operation of that activity which requires a mining right as contemplated in section 22 of the mineral and Petroleum Resources Development Act, 2002 (Act No 28 of 2002), including-
 - associated infrastructure, structures and earthworks, directly related to the extraction of a mineral resources; or
 - the primary processing of a mineral resource including winning, extraction, classifying, concentrating, crushing,
- GNR 327 Listing Notice 1 of 2017 Activity 22:
 - The decommissioning of any activity requiring -
 - a closure certificate in terms of section 43 of the MPRDA; or
 - a prospecting right, mining right, mining permit, production right or exploration right, where the throughput of the activity has reduced by 90% or more over a period of 5 years excluding where the competent authority has in writing agreed that such reduction in throughput does not constitute closure.
- GNR 327 Listing Notice 1 of 2017 Activity 28:
 - Residential, mixed, retail, commercial, industrial or institutional developments where such land was used for agriculture,
 - game farming, equestrian purposes or afforestation on or after 01 April 1998 and where such development: will occur outside an urban area, where the total land to be developed is bigger than 1 hectare

Interested and Affected Parties (I&AP's) are invited to provide written comments. I&AP's must provide their comments with their name and contact details to the environmental consultant indicated below by 02 March 2020. Should you require the documentation in another language or need additional information please contact Greenmined Environmental.

A register of I&AP's that submitted written comments or requested to be registered will be opened. All organs of state which have jurisdiction in respect of the activity will also be listed on the register. Please note that only registered I&AP's will be entitled to comment on reports and plans to be submitted to the Department, provided that the party provides its name, contact details and address and discloses any direct business, financial, personal or other interest which the party may have in the approval or refusal of the application. The Draft Scoping Report (DSR) will be made available to the public for a 30 days review period. An electronic copy of the report will be published on the Greenmined Environmental website (www.greenmined.com). All registered I&AP's and stakeholders will be notified of the commenting period in advance as above.

The DSR will then be updated to reflect the comments received during the public commenting period. Thereafter, the Final Scoping Report (FSR) will be submitted to DMR for its consideration as part of the authorization process in terms of the NEMA, 2014 regulations (as amended 2017). A copy of the FSR will be made available on the Greenmined Environmental website. Once the Final Scoping Report has been accepted by the DMR, the Draft Environmental Impact Assessment Report (DEIAR) will be prepared and also made available to the public for a 30-day commenting period. An electronic copy of the DEIAR report will also be published on the Greenmined Environmental website. All registered I&AP's and stakeholders will be notified of the commenting period in advance.

Upon expiry of the commenting period the DEIAR will be updated to reflect the comments received during the public commenting period. Thereafter, the Final EIAR will be submitted to the DMR for its consideration as part of the authorization process in terms of the NEMA 2014 regulations (as amended by GNR 326 effective 7 April 2017). A copy of the final report will be made available on the Greenmined Environmental website. All registered I&AP's and stakeholders will be notified in writing within 14 (fourteen) days of the date of the decision of the outcome of the application, including the reasons for the decision and the right of appeal.

Environmental Consultant & Contact Person:

Greenmined Environmental Christine Fouche Postnet Suite 62 Private Bag X15 Somerset West

Tel: 021 851 2673 086 546 0579 Cell: 0828118514

E-mail:christine.f@greenmined.co.za

Applicant:

Zandberg Sandput (Pty) Ltd Robertson

Tel: 023 626 1836 E-mail: zandberg@barvallei.co.za

Megxit: Meghan dalk nuwe Disney-prinses?



Angelo Julies

Vrywaring: Hierdie is 'n oningeligte rubriek geskryf deur 'n joernalis wat dronk is van die rook van sy kollegas wat in die gangetjie agter die kantoor se kombuis staan en rook. Ek is boonop dik geëet ook so my oë val kort-kort toe.

Ek sit en wik en weeg of ek oor Nuwejaarsvoorneme of oor #Megxit, wat die laaste paar weke groot opslae in die media gemaak het, moet gesels.

My kollega langs my is van mening dat dit 'n bietjie te laat is om oor Nuwejaarsvoornemens te gesels, maar in dieselfde asem stem sy saam dat die nuwe jaar eintlik regtig in Februarie begin en dat die jaar in November eindig – volgens haar is Januarie en Desember die uitsondering.

Die #Megxit-debakel vat egter gou oor en almal het iets te sê - hier, soos seker oral, heers gemengde gevoelens oor die hele storie.

En natuurlik is daar baie wat hoop vir die val van die Britse monargie – wensdenkery, as jy my

Ek hoor vanoggend op die radio Meghan Markle se pa, Thomas Markle, is teleurgesteld dat sy en prins Harry van die koninklike familie skei. Dis sekerlik nie iets waarna hy in die nuwe jaar uitgesien het nie. Volgens hom "is dit enige meisie

se droom om 'n prinses te word.,, en nou loop gooi Meghan dit in die water." As jy my vra, is hy nog kwaad oor die troue.

Die vraag op almal se lippe is egter: Gaan hulle heeltemal van hul titels ontneem word en gaan prins Harry nou net die Harry van Tom, Dick en Harry wees?

Volgens gerugte gaan hy steeds 'n prins genoem word, want kom ons wees nou maar eerlik – hoe gaan hulle jou keer om hom 'n prins te

Niks gaan juis verander nie. Hy is steeds 'n prins en sesde in die ry vir die troon. Wat is die kanse nou eintlik dat hy koning sal word? Daar is vyf mense voor hom en met sy familie se mediese geskiedenis is die kanse maar skraal.

Hulle sal nou net nie meer "u majesteit" genoem mag word nie, maar weer eens – hoe gaan hulle jou kan keer om dit te doen?

Die paartjie het ook glo nog nie gesê hoe hulle, noudat hulle nie meer deur die familie onderhou gaan word nie, 'n inkomste gaan verdien nie. Ek dink dis een van die redes hoekom Meghan se pa omgekrap is.

'n Video wat wys waar prins Harry met die grootbaas van Disney by die Britse première van die nuwe Lion King-fliek gesels, het onlangs die lig gesien en mense glo prins Harry het geskimp vir werk vir Meghan.

Die klank op die video is 'n bietjie sag en 'n mens kan nie regtig hoor waaroor hulle praat nie.

Ek kon eintlik nie fokus op hul gesprek nie, want my aandag was by Meghan, Beyonce en Jay Z met sy lelike hare wat soos Beyonce se lyfwag lyk. Dis ook maar goed hy het nie Simba in die Lion King gespeel nie.

As prins Harry se voorlegging oortuigend genoeg was en Disney hou van Meghan, sal ons dalk in die nuwe jaar 'n nuwe Disney-prinses hê – Meghan het immers nou die ondervinding.

Dagboek/Diary

Lewer bydraes/send events:

⊠ gazette@breede.com Spertyd/Deadline: Donderdag/Thursday 15:00

1 to 2 February

- "A FLIGHT HIGHER" by Anton Odendal, a specialist course for intermediate and more experienced birders, will be presented at Barry House, Riverton Stud in Robertson at 09:00.
- Many novice birdwatchers who have attended the Flight for Birders course in the past have requested we develop a specialist course for intermediate and birders that are a bit more experienced. Well, here it is — it is not too technical and is filled with anecdotes, wonderful memories and often crazy storytelling about our feathered friends.

Themes addressed include Birds of Prey, Little Brown Jobs, Bustards, Summer Migrants, Planning one's garden to attract birds, and case studies on a variety of conservation issues. The growing importance of birding tourism is also highlighted, and making the most of visiting several top birding destinations (such as the Kruger National Park) will be featured.

Costs are R600 per person. To register, contact Elaine at 082 455 8402 or mwjasser@mweb.co.za.

15 February

■ Hoërskool Montagu bied sy jaarlikse gholfdag aan by Montagu-gholfklub. Dit is altyd 'n groot geleentheid. Moet dit nie misloop nie. Die kompetisie is 4BBB-

Stableford. Borge, skenkers en spelers word genooi om kontak te maak met Jacques Carstens by 082 859 5864.

28 February to 1 March

Explore our roots on generation farms and discover the stories behind the wines on the scenic Route 62 to indulge, discover and savour authentic food and wine offerings from various wineries and local producers in the Robertson Wine Valley at the 12th Hands-on Harvest

Elke Dinsdag

Die Christelike Afhanklikheidsbediening (CAB) vergader 19:00. Navrae: 082 666 9884 of 023 626 1337.

Al-Anon-vergaderings: Word jy geraak deur iemand anders se alkoholmisbruik? Almal is welkom om 19:00 by die Eeufeessaal te vergader. Skakel 082 973 0748 of 082 473 2409 vir nog inligting.

Every Wednesday

Duplicate bridge, 13:30 at Montagu Manor, 28 Piet Retief St. Call 083 652 1976.

Elke Vrydag

■ Robertson-Voortrekkers trek van 17:45 tot 19:00 met die pres. C.R. Swart-Voortrekkers in Worcester saam. Skakel 079 503 4171 vir nog inligting.

Elke eerste Saterdag

Ontbyt en mark by die Robertsonmuseum van 09:00 tot 12:00.

Elke Saterdag

■ **Robertson-parkrun** vind weekliks om 08:00 by Robertson Wyne oorkant die polisie-kantoor plaas.