PROPOSED MINING ON A PORTION OF LESSEYTON FARM 81, QUEENSTOWN, WITHIN THE CHRIS HANI MUNICIPAL DISTRICT OF THE EASTERN CAPE PROVINCE

PROOF OF PUBLIC PARTICIPATION

DEPARTMENTAL REFERENCE NUMBER: EC 30/5/1/3/2/10498 MP

MAY 2019



EXAMPLE OF THE BACKGROUND INFORMATION DOCUMENT SENT TO INFORM THE STAKEHOLDERS AND I&AP'S ON THE 6TH OF MARCH 2019

6 March 2019

To whom it may concern

RE: NOTICE OF APPLICATION IN TERMS OF SECTION 27 OF THE MINERALS AND PETROLEUM RESOURCES DEVELOPMENT ACT, 2002 (ACT NO 28 OF 2002) AND THE NATIONAL ENVIRONMENTAL MANAGEMENT ACT, 1998 (ACT 107 OF 1998 NEMA) AS WELL AS THE ENVIRONMENTAL IMPACT ASSESSMENT REGULATIONS, 2014 (AS AMENDED 2017).

BACKGROUND INFORMATION

Queenstown Quarry is situated within the Chris Hani District Municipality and the Enoch Mgijima Local Municipality. The quarry is located 6 km to the west of Queenstown, adjacent to the N6 national route on a portion of the farm Lesseyton No. 81. The existing quarry has been a constant source of dolerite- and quartzite aggregate since 1970, and is currently operated by Queenstown Quarry (Pty) Ltd. Mining at the existing quarry is performed through open cast mining methods, with the loosened material processed at the crushing and screening plants, from where the various sized aggregates are stockpiled until sold and removed from site.

Komani Quarry (Pty) Ltd (hereinafter referred to as "the Applicant") applied for a mine permit to expand the existing dolerite quarry at Queenstown Quarry. The Applicant entered into a mining and offtake agreement with Raumix Aggregates (Pty) Ltd to win dolerite through opencast mining methods from the mining permit footprint area. In light of the said agreement, the Applicant appointed Raumix Aggregates (Pty) Ltd as the entity responsible for the financial and technical aspects of the proposed project, which will include, but not be limited to, the use of the existing equipment, infrastructure, labour force, and services at Queenstown Quarry.

SITE DESCRIPTION

As mentioned the proposed application area will entail the extension of the existing dolerite quarry at Queenstown Quarry, ±6 km west of Queenstown adjacent to the N6. The extent of the proposed mining footprint is 4.9 ha, and the GPS coordinates of the area applied for are as listed below.

	GPS COORDINATES OF MINING PERMITAREA				
	DEGREES MINUTES SECONDS	DECIMAL DEGREES			
	31°53'45.701"S; 26°47'41.399"E	A31.896028°S; 26.794833°E			
	31°53'44.686"S; 26°47'49.909"E 31°53'41.399'S; 26°47'54.802"E	B31.895746°S; 26.797197°E C31.894833°S; 26.798556°E			
	31°53'38.000"S; 26°47'50.899"E 31°53'39.998"S; 26°47'48.001"E	D31.893889°S; 26.797472°E E31.894444°S; 26.796667°E			
F.	31°53'40.999"S; 26°47'40.999"E	F31.894722°S; 26.794722°E			



Figure 1: Satellite view of the proposed mining permit area of Komani Quarry (Pty) Ltd.

LEGAL COMPLIANCE

The proposed project triggers the following listed activities in terms of the National Environmental Management Act, 1998 (Act 107 of 1998) and the Environmental Impact Assessment Regulations 2014 (as amended 2017) and therefore requires an environmental impact assessment (EIA) (basic assessment process) that assess project specific environmental impacts and alternatives, consider public input, and propose mitigation measures, to ultimately culminate in an environmental management programme that informs the competent authority (Department of Mineral Resources) when considering the environmental authorisation:

GNR 327 Listing Notice 1 of 2017 Activity 21:

Any activity including the operation of that activity which requires a mining permit in terms of section 27 of the Mineral and Petroleum Resources Development Act, 2002 (Act No 28 of 2002), including –

- a) associated infrastructure, structures and earthworks, directly related to the extraction of a mineral resource; or
- b) the primary processing of a mineral resource including winning, extraction, classifying, concentrating, crushing, screening or washing.

■ GNR 327 Listing Notice 1 of 2017 Activity 22:

The decommissioning of any activity requiring -

- i) a closure certificate in terms of section 43 of the Mineral and Petroleum Resources Development Act, 2002 (act No. 28 of 2002); or
- ii) a prospecting right, mining right, mining permit, production right or exploration right, where the throughput of the activity has reduced by 90% or more over a period of 5 years excluding where the competent authority has in writing agreed that such reduction in throughput does not constitute closure.

GNR 327 Listing Notice 1 of 2017 Activity 27:

The clearance of an area of 1 hectares or more, but less than 20 hectares of indigenous vegetation.

■ GNR 327 Listing Notice 1 of 2017 Activity 28:

Residential, mixed, retail, commercial, industrial or institutional developments where such land was used for agriculture, game farming, equestrian purposes or afforestation on or after 01 April 1998 and where such development:

ii) will occur outside an urban area, where the total land to be developed is bigger than 1 hectare.

OTHER LEGISLATION TRIGGERED BY THE PROPOSED PROJECT:

An application for a Mining Permit in terms of Section 27 of the Mineral and Petroleum Resources Development Act, 2002 (Act No 28 of 2002) was submitted to the Department of Mineral Resources – Eastern Cape Province.

PROJECT DESCRIPTION

Komani Quarry (Pty) Ltd applied for a mining permit to expand the existing dolerite quarry at Queenstown Quarry. The proposed 4.9 ha footprint area will directly border the mining right (EC 30/5/1/2/2/009 MR) footprint of Queenstown Quarry to the south-east.

The Applicant entered into a mining and offtake agreement with Raumix Aggregates (Pty) Ltd to win dolerite through opencast mining methods from the mining permit footprint area, should the application be approved. The mining method will make use of blasting in order to loosen the hard rock; upon which the loosened material will be transported to the existing crushing and screening processing plant of Queenstown Quarry where it will be screened to various sized stockpiles, before sold and transported from site to clients. In light of the said agreement the Applicant appointed Raumix Aggregates (Pty) Ltd as the entity responsible for the financial and technical aspects of the proposed project, which will include, but not be limited to, the use of the existing equipment, infrastructure, labour force, and services at Queenstown Quarry. As the existing infrastructure of Queenstown Quarry can be used during the operational phase of the project, the Applicant will not establish any infrastructure within the proposed 4.9 ha mining area

ACCESS ROUTE:

- Access to the proposed mining area will be via the existing access road to Queenstown Quarry, making use of the existing internal/haul roads to access the material within the mining area.
- Haul roads will be extended as the open cast mining progress, and will be rehabilitated as part of the final reinstatement of the area.

WATER USE:

Any water required for the implementation of the project will be drawn from the existing quarry pit (Queenstown Quarry), while potable water will be pumped from the existing borehole on the property.

ELECTRICITY:

The proposed project will not require any additional electricity connections, as power will be supplied, when needed, by generators.

BRIEF SITE DESCRIPTION

GEOLOGY:

The geology of the study area comprises mostly sedimentary rock intersected by dolerite and overlain by a veneer of colluvial and alluvial soils. The main sedimentary units consist of red, purple, grey and bluegreen mudstone with subordinate sandstone in areas of high cut. The mudstone forms part of the Adelaide Subgroup, Beaufort Group, Karoo Sequence. This group of rocks forms part of the Katberg Formation, Tarkastad Subgroup, Beaufort Group, Karoo Sequence. The geological units everywhere are overlain by a veneer of clayey and sitly colluvial and alluvial deposits.

HYDROLOGY:

The proposed mining site falls in the quaternary catchment S31D. There are no rivers or wetlands situated in close proximity of the earmarked footprint area. According to Vegter (1995b), the mean depth to the water table in the region of the mining area is 10 m to 20 m below surface, with a standard deviation of 8 m to 15 m. The proposed mining activity is not expected to intersect the groundwater of the study area.

FAUNA AND FLORA:

The proposed mining area is situated against the northern slope of the mountain directly adjacent to the existing dolerite quarry on the property. According to Mucina and Rutherford (2012) the vegetation type of the area is known as the Tarkastad Montane Shrubland (Gs17) that mainly consists of low vegetation with semi-open mixed shrubland with "white" grasses and dwarf shrubs being the prominent component. The proposed project will entail the removal of indigenous vegetation in order to access the mineral.

The fauna present within the boundaries of the study area comprise of natural occurring small rodents, reptiles and various bird species. No protected or red data faunal species were identified within the earmarked footprint, and the project is expected to have a negligible impact in this regard.

LAND USE:

The project area is located in the Enoch Mgijima municipal area, with Queenstown being the main centre. The Lesseyton community lives on the same property (Lesseyton Farm No. 81) approximately ±7 km from the proposed mining area. The remainder of the property is used for agricultural purposes with grazing as the primary land use. Raumix Aggregates (Pty) Ltd will be responsible for the financial and technical aspects of the proposed project, which will include, but not be limited to, the use of the existing equipment, infrastructure, labour force, and services at Queenstown Quarry.

AIR AND NOISE QUALITY:

The wind patterns in Queenstown are highly influenced by seasonal variations. According to the wind statistics as presented on Windfinder.com the prevalent wind direction distribution of Queenstown is in an eastern direction from December to March. From April the wind changes direction from due east to west-north-west until September when it gradually returns to the eastern trend. Due to the nature of the operations at Queenstown Quarry, the dust levels within the study area increase significantly during the dry season (May – September).

The ambient noise levels of the surrounding area is low with the noise levels of the study area (immediate surroundings) impacted on by traffic along the N6 and the operations of Queenstown Quarry. Though the extension of the existing dolerite quarry will contribute some noise to the existing noise ambiance of the study area it is expected to be of low – medium signi

HERITAGE:

Queenstown Quarry has been operational since 1970 and according to the approved EMPR (of the current mining right bordering the proposed mining permit application) there are no known sites of archaeological or cultural importance that have been noted on-site and throughout the mining history no sites of archaeological or cultural importance have been identified.

FINAL REHABILITATION

Upon closure of the mining operation the entire footprint area will be rehabilitated so as to allow the affected area to return to agricultural use. At this stage the following baseline rehabilitation actions are proposed from which a detailed closure plan will be developed:

- Rehabilitation of all the disturbed surface areas shall entail landscaping, levelling, sloping, top dressing, land preparation, seeding (if required), and weed / alien clearing.
- All infrastructures, equipment, and other items used during the mining period will be removed from the site in accordance with section 44 of the MPRDA, 2002.
- Waste material of any description, including receptacles, scrap, rubble and tyres, will be removed entirely from the mining area and disposed of at a recognized landfill facility. It will not be permitted to be buried or burned on the site.
- The rehabilitation area will be cleared of weeds and invader plant species. Priority will be given to species regarded as Category 1a and 1b invasive species in terms of NEM:BA (National Environmental Management: Biodiversity Act 10 of 2004 and regulations applicable thereto).
- Final rehabilitation shall be completed within a period specified by the Regional Manager.

APPLICATION FOR CLOSURE

Once the full mining area was rehabilitated the mining permit holder will submit a closure application to the Department of Mineral Resources in accordance with section 43(4) of the MPRDA, 2002 that states: "An application for a closure certificate must be made to the Regional Manager in whose region the land in question is situated within 180 days of the occurrence of the lapsing, abandonment, cancellation, cessation, relinquishment or completion contemplated in subsection (3) and must be accompanied by the prescribed environmental risk report".

The Closure Application will be submitted in terms of Regulation 62 of the MPRDA, 2002, and Government Notice 940 of NEMA, 1998.

PUBLIC INVOLVEMENT

This document is to inform you about the proposed activity and to determine whether there are any concerns or objections from interested and affected parties (I&AP's) that need to be considered.

As interested and affected party you are kindly requested to complete the comments form and give any comment/concern or input with regard to the current land use of the area, the environment as well as socio-economic conditions that you feel might be affected by the proposed activity. When submitting response please provide suggestions to mitigate the anticipated impact of each identified activity.

Please contact Christine Fouche at the contact details as presented in the letterhead or at christine.f@greenmined.co.za through any means should you need more information, have additional language requirements, have concerns or comments that need to be considered or if you want to be registered as an interested and/or affected party and would like to receive a copy of the Draft Basic Assessment (DBAR) on or before 12 April 2019. If we do not receive any comments from you on or before 12 April 2019, it will be accepted that you do not have any objections/comments with regard to the project and do not require any further documentation.

A register of interested and affected parties (I&AP's) will be opened and maintained containing the names, contact details and address of all persons who have submitted written comments, attended meetings or have in writing requested to be registered and all organs of state which have jurisdiction in respect of the activity. Please note that only registered I&AP's and stakeholders will be entitled to comment on reports and plans to be submitted to the Department provided that the party provide its name, contact details and address and discloses any direct business, financial, personal or other interest which he/she may have in the approval or refusal of the applications.

The Draft Basic Assessment Report (DBAR) will be submitted to the Department of Mineral Resources – Eastern Cape (DMR) for review purposes. This report will also be made available to the public for a 30 days review period. An electronic copy of the report will be published on the Greenmined Environmental website (www.greenmined.com). All registered I&AP's and stakeholders will be notified of the commenting period in advance as above.

The DBAR will then be updated to reflect the comments received during the public commenting period. Thereafter, the Final Basic Assessment Report (FBAR) will be submitted to DMR for its consideration as part of the authorization process in terms of the NEMA, 2014 regulations (as amended 2017). A copy of the final report will be made available on the Greenmined Environmental website. All registered I&AP's and stakeholders will be notified in writing within 14 days of the date of the decision of the outcome of the application, including the reasons for the decision and the right of appeal.

CONTACT DETAILS

Name/Name					
Organisation/Instansie					
Interest/Belange					
Postal Address/Pos Adres					
Tel					
Fax/Faks					
E-mail/E-pos					
COMMENTS/ OPMERKINGS					
Object / No Objection:					
Request additional information:					
Concerns:					

Signature:

Provide their contact details:

Contact name:

Organisation (if applicable):

Address:

Are there any other organisations or individuals that you feel should be invited to comment? If so, please

Tel:

Fax

E-mail

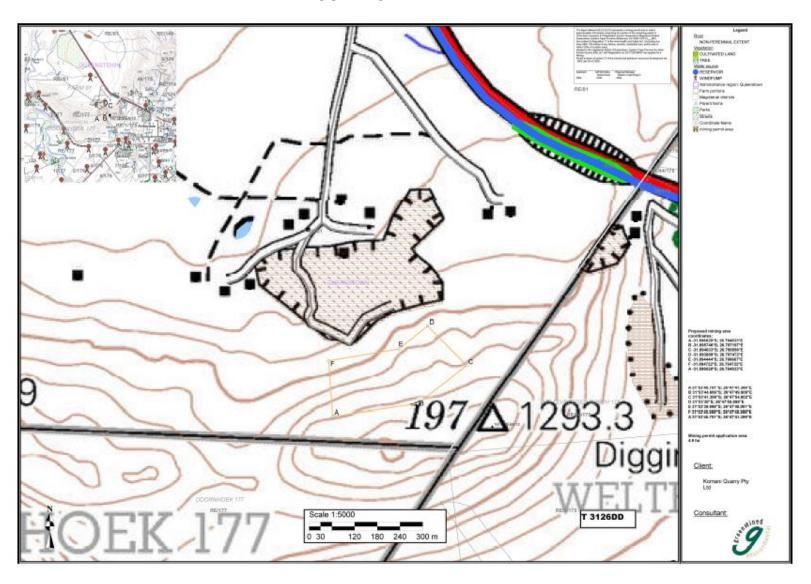
Your feedback is valued and will be addressed appropriately.

Kind Regards

Christine Fouche

Greenmined Environmental

REGULATION 2.2 MINE PLAN



NOTIFICATION OF STAKEHOLDERS

Organisation	Name
Department of Economic Development, Environmental Affairs and Tourism	Mr. Cira Ngetu
Department of Transport	Mr J Mhlomi
Department of Rural Development and Agrarian Reform	Mrs ZB Makina
Department of Rural Development and Land Reform	Mr Babini Mbewu
Department of Rural Development and Land Reform – Land Claim Enquiry	Me P Balekile
Department of Labour	Mr Yawa
Department of Water and Sanitation	Ms P Makhanya
Department of Public Works	Mr MD Qwase
Chris Hani District Municipality	Mr Moppo Mene
Enoch Mgijima Local Municipality	Mr S Nomandela
Enoch Mgijima Local Municipality Ward 10	Councillor Johannes Christoffel de Wet
Enoch Mgijima Local Municipality Ward 18	Councillor Unathi Carlos Mlindazwe
Department of Education	M Ntandazo Matika

Organisation	Name
SANRAL	Me Chumisa Njingana
South African Heritage Resource Agency	Heritage Officer

CORRESPONDENCE WITH THE DEPARTMENT OF ECONOMIC DEVELOPMENT, ENVIRONMENTAL AFFAIRS AND TOURISM ON THE 6TH OF MARCH 2019





Applicant: Komani Quarry (Pty) Ltd P.O. Box 13057 Arboretum Bloemfontein 9305 Tel: 051 433 2964/5 Fax: 086 661 4441

Email: hein@raumix.co.za

BACKGROUND INFORMATION DOCUMENT

6 March 2019

Department of Economic Development, Environmental Affairs and Tourism P.O. Box 9636 Queenstown 5320

Attention: Mr. Cira Ngetu

Dear sin

RE: NOTICE OF APPLICATION IN TERMS OF SECTION 27 OF THE MINERALS AND PETROLEUM RESOURCES DEVELOPMENT ACT, 2002 (ACT NO 28 OF 2002) AND THE NATIONAL ENVIRONMENTAL MANAGEMENT ACT, 1998 (ACT 107 OF 1998 NEMA) AS WELL AS THE ENVIRONMENTAL IMPACT ASSESSMENT REGULATIONS, 2014 (AS AMENDED 2017).

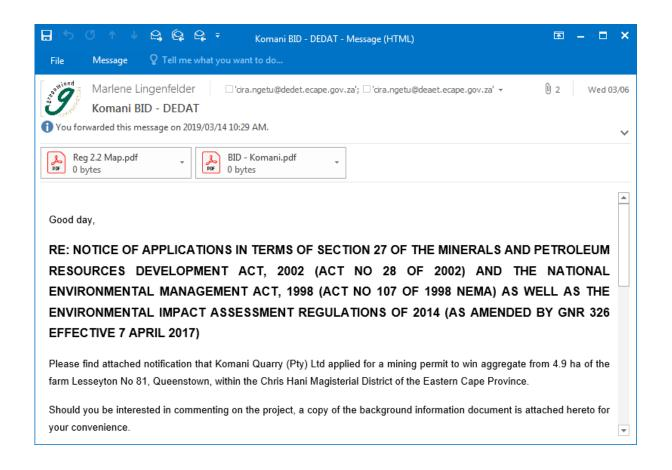
BACKGROUND INFORMATION

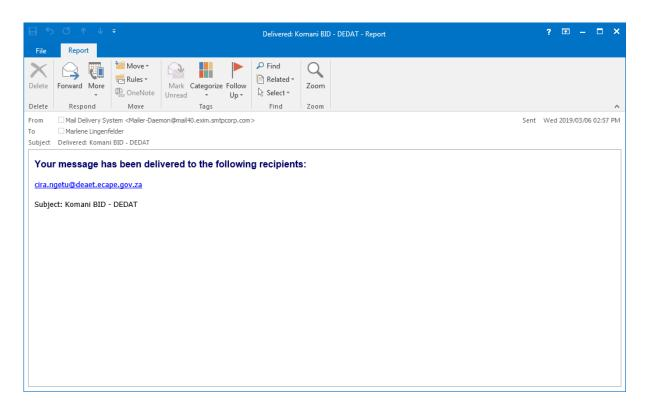
Queenstown Quarry is situated within the Chris Hani District Municipality and the Enoch Mgijima Local Municipality. The quarry is located 6 km to the west of Queenstown, adjacent to the N6 national route on a portion of the farm Lesseyton No. 81. The existing quarry has been a constant source of dolerite- and quartzite aggregate since 1970, and is currently operated by Queenstown Quarry (Pty) Ltd. Mining at the existing quarry is performed through open cast mining methods, with the loosened material processed at the crushing and screening plants, from where the various sized aggregates are stockpiled until solid and removed from site.

Komani Quarry (Pty) Ltd (hereinafter referred to as "the Applicant") applied for a mine permit to expand the existing dolerite quarry at Queenstown Quarry. The Applicant entered into a mining and offtake agreement with Raumix Aggregates (Pty) Ltd to win dolerite through opencast mining methods from the mining permit footprint area. In light of the said agreement, the Applicant appointed Raumix Aggregates (Pty) Ltd as the entity responsible for the financial and technical aspects of the proposed project, which will include, but not be limited to, the use of the existing equipment, infrastructure, labour force, and services at Queenstown Quarry.

the goal isn't to live forever, it is to protect a planet that will

Greenmined Environmental (Pty) Ltd (Tel: 021 851 2873 | Fax: 088 548 0579
Unit M01, Office No 38, AECI Site, Baker Square, Paardevlei, De Beers Avenue, Somerset West, 7130
Postnet Suite 62, Private Bag x16, Somerset West, 7129
Directors: S Smit; R L Shedlook; C Weideman | Reg No: 2012/056585/07 | VAT No. 4040263032





PROOF OF POST SEND TO THE DEPARTMENT OF ECONOMIC DEVELOPMENT, ENVIRONMENTAL AFFAIRS AND TOURISM ON THE 6TH OF MARCH 2019

Department of Economic Development, Environmental Affairs and Tourism

P.O. Box 9636 Queenstown

5320

GISTERED LETTER
Ith a domestic fractions options
imedia tracking and tracking

Att: Mr. Cira Ngetu

0726182972

Ref: Background Information Document - Komani

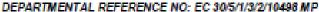
EC 30/5/1/3/2/10498 MP

RC232677646ZA

MME (please print clearly)

RD LETTER REPRESENDED 7545ZA PRODUCTION LETTER
(10th or demands requires reduct
Orange Processor of the Color
POCCUSENTIONS ASSESSOR
CLISTOMERS CORY SOMEON

CORRESPONDENCE WITH THE DEPARTMENT OF TRANSPORT ON THE 6^{TH} OF MARCH 2019





Applicant: Komani Quarry (Pty) Ltd P.O. Box 13057 Arboretum Bloemfontein 9305 Tel: 051 433 2964/5 Fax: 086 661 4441

Email: hein@raumix.co.za

BACKGROUND INFORMATION DOCUMENT

6 March 2019

Department of Transport Private Bag X 0023 Bisho Eastern Cape 5605

Attention: Ms Irene Mpolweni

Dear madam

RE: NOTICE OF APPLICATION IN TERMS OF SECTION 27 OF THE MINERALS AND PETROLEUM RESOURCES DEVELOPMENT ACT, 2002 (ACT NO 28 OF 2002) AND THE NATIONAL ENVIRONMENTAL MANAGEMENT ACT, 1998 (ACT 107 OF 1998 NEMA) AS WELL AS THE ENVIRONMENTAL IMPACT ASSESSMENT REGULATIONS, 2014 (AS AMENDED 2017).

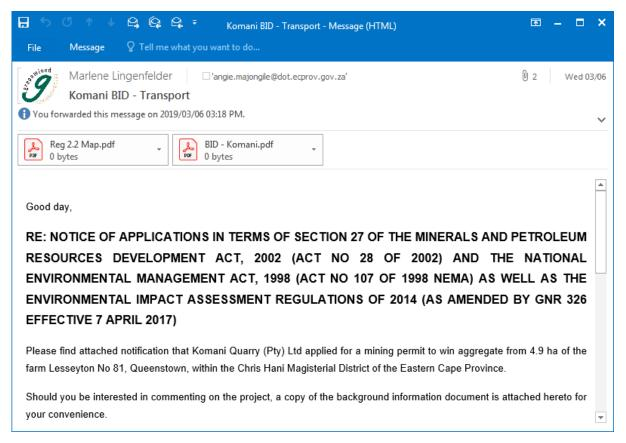
BACKGROUND INFORMATION

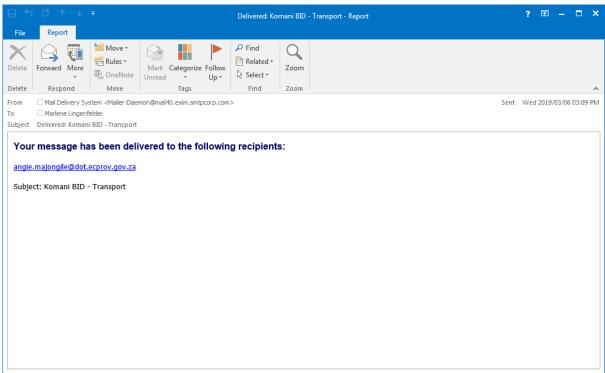
Queenstown Quarry is situated within the Chris Hani District Municipality and the Enoch Mgilima Local Municipality. The quarry is located 6 km to the west of Queenstown, adjacent to the N6 national route on a portion of the farm Lesseyton No. 81. The existing quarry has been a constant source of dolerite- and quartzite aggregate since 1970, and is currently operated by Queenstown Quarry (Pty) Ltd. Mining at the existing quarry is performed through open cast mining methods, with the loosened material processed at the crushing and screening plants, from where the various sized aggregates are stockpiled until sold and removed from site.

Komani Quarry (Pty) Ltd (hereinafter referred to as "the Applicant") applied for a mine permit to expand the existing dolerite quarry at Queenstown Quarry. The Applicant entered into a mining and offtake agreement with Raumix Aggregates (Pty) Ltd to win dolerite through opencast mining methods from the mining permit footprint area. In light of the said agreement, the Applicant appointed Raumix Aggregates (Pty) Ltd as the entity responsible for the financial and technical aspects of the proposed project, which will include, but not be limited to, the use of the existing equipment, infrastructure, labour force, and services at Queenstown Quarry.

the goal isn't to live forever, it is to protect a planet that will

Greenmined Environmental (Pty) Ltd [Tel: 021861 2873 | Fax: 088 648 0679
Unit M01, Office No 38, AECI Site, Baker Square, Paardevlei, De Beers Avenue, Somerset West, 7180
Postnet Suite 62, Private Bag x16, Somerset West, 7129
Directors: S Smit; R L Shedlook; C Weideman | Reg No: 2012/066686/07 | VAT No. 4040268082





PROOF OF POST SEND TO THE DEPARTMENT OF TRANSPORT ON THE 6^{TH} OF MARCH 2019



CORRESPONDENCE WITH THE DEPARTMENT OF RURAL DEVELOPMENT AND AGRARIAN REFORM ON THE 6TH OF MARCH 2019

DEPARTMENTAL REFERENCE NO: EC 30/5/1/3/2/10498 MP



Applicant: Komani Quarry (Pty) Ltd P.O. Box 13057 Arboretum Bloemfontein 9305 Tel: 051 433 2964/5 Fax: 086 661 4441

Email: hein@raumix.co.za

BACKGROUND INFORMATION DOCUMENT

6 March 2019

Department of Rural Development and Agrarian Reform

Private Bag X 0040

Bisho

5605

Attention: Mrs ZB Makina

Dear madam

RE: NOTICE OF APPLICATION IN TERMS OF SECTION 27 OF THE MINERALS AND PETROLEUM RESOURCES DEVELOPMENT ACT, 2002 (ACT NO 28 OF 2002) AND THE NATIONAL ENVIRONMENTAL MANAGEMENT ACT, 1998 (ACT 107 OF 1998 NEMA) AS WELL AS THE ENVIRONMENTAL IMPACT ASSESSMENT REGULATIONS, 2014 (AS AMENDED 2017).

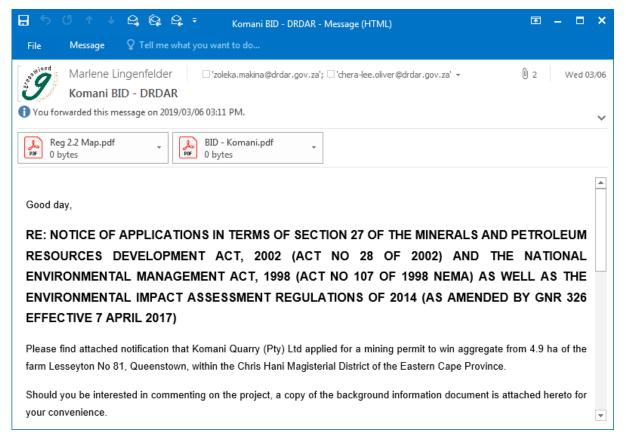
BACKGROUND INFORMATION

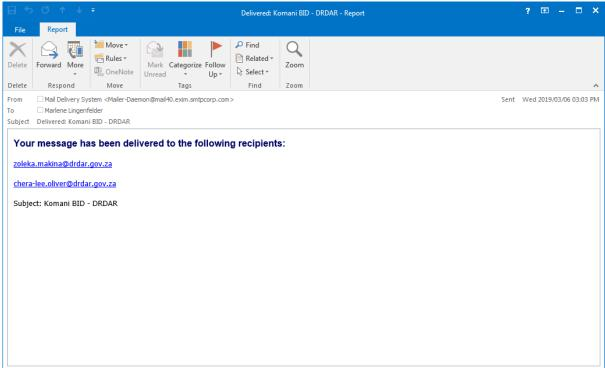
Queenstown Quarry is situated within the Chris Hani District Municipality and the Enoch Mgilma Local Municipality. The quarry is located 6 km to the west of Queenstown, adjacent to the N6 national route on a portion of the farm Lesseyton No. 81. The existing quarry has been a constant source of dolerite- and quartzite aggregate since 1970, and is currently operated by Queenstown Quarry (Pty) Ltd. Mining at the existing quarry is performed through open cast mining methods, with the loosened material processed at the crushing and screening plants, from where the various sized aggregates are stockpiled until sold and removed from site.

Komani Quarry (Pty) Ltd (hereinafter referred to as "the Applicant") applied for a mine permit to expand the existing dolerite quarry at Queenstown Quarry. The Applicant entered into a mining and offtake agreement with Raumix Aggregates (Pty) Ltd to win dolerite through opencast mining methods from the mining permit footprint area. In light of the said agreement, the Applicant appointed Raumix Aggregates (Pty) Ltd as the entity responsible for the financial and technical aspects of the proposed project, which will include, but not be limited to, the use of the existing equipment, infrastructure, labour force, and services at Queenstown Quarry.

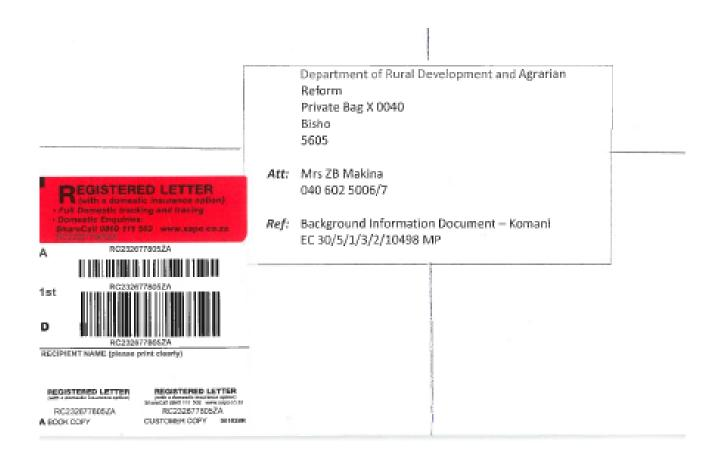
the goal isn't to live forever, it is to protect a planet that will

Greenmined Environmental (Pty) Ltd (Tel: 021861 2878 | Fax: 088 648 0679
Unit M01, Office No 38, AECI Site, Baker Square, Paardevlei, De Beers Avenue, Somerset West, 7180
Postnet Suite 62, Private Bag x16, Somerset West, 7129
Directors: 8 Smit; R L Shedlook; C Weideman | Reg No: 2012/066686/07 | VAT No. 4040268032





PROOF OF POST SEND TO THE DEPARTMENT OF RURAL DEVELOPMENT AND AGRARIAN REFORM ON THE 6TH OF MARCH 2019



CORRESPONDENCE WITH THE DEPARTMENT OF RURAL DEVELOPMENT AND LAND REFORM ON THE 6^{TH} OF MARCH 2019

DEPARTMENTAL REFERENCE NO: EC 30/5/1/3/2/10498 MP



Applicant:
Komani Quarry (Pty) Ltd
P.O. Box 13057
Arboretum
Bloemfontein
9305
Tel: 051 433 2964/5
Fax: 086 661 4441
Email: hein@raumix.co.za

BACKGROUND INFORMATION DOCUMENT

6 March 2019

Department of Rural Development and Land Reform PO Box 1958 East London 5201

Attention: Mr Babini Mbewu

Dearsin

RE: NOTICE OF APPLICATION IN TERMS OF SECTION 27 OF THE MINERALS AND PETROLEUM RESOURCES DEVELOPMENT ACT, 2002 (ACT NO 28 OF 2002) AND THE NATIONAL ENVIRONMENTAL MANAGEMENT ACT, 1998 (ACT 107 OF 1998 NEMA) AS WELL AS THE ENVIRONMENTAL IMPACT ASSESSMENT REGULATIONS, 2014 (AS AMENDED 2017).

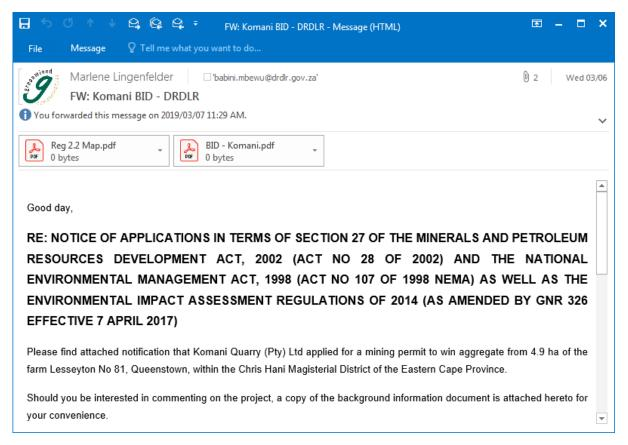
BACKGROUND INFORMATION

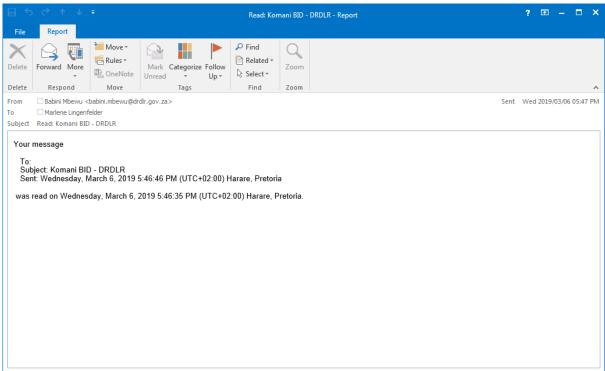
Queenstown Quarry is situated within the Chris Hani District Municipality and the Enoch Mgijima Local Municipality. The quarry is located 6 km to the west of Queenstown, adjacent to the N6 national route on a portion of the farm Lesseyton No. 81. The existing quarry has been a constant source of dolerite- and quartzite aggregate since 1970, and is currently operated by Queenstown Quarry (Pty) Ltd. Mining at the existing quarry is performed through open cast mining methods, with the loosened material processed at the crushing and screening plants, from where the various sized aggregates are stockpiled until sold and removed from site.

Komani Quarry (Pty) Ltd (hereinafter referred to as "the Applicant") applied for a mine permit to expand the existing dolerite quarry at Queenstown Quarry. The Applicant entered into a mining and offtake agreement with Raumix Aggregates (Pty) Ltd to win dolerite through opencast mining methods from the mining permit footprint area. In light of the said agreement, the Applicant appointed Raumix Aggregates (Pty) Ltd as the entity responsible for the financial and technical aspects of the proposed project, which will include, but not be limited to, the use of the existing equipment, infrastructure, labour force, and services at Queenstown Quarry.

the goal isn't to live forever, it is to protect a planet that will

Greenmined Environmental (Pty) Ltd (Tet: 021861 2873 | Fax: 088 648 0679
Unit M01, Office No 38, AECI Site, Baker Square, Paardevlei, De Beers Avenue, Somerset West, 7130
Postnet Suite 82, Private Bag x16, Somerset West, 7129
Directors: 8 Smit: R L Shedicok: C Weideman | Reg No: 2012/066686/07 | VAT No. 4040268032





PROOF OF POST SEND TO THE DEPARTMENT OF RURAL DEVELOPMENT AND LAND REFORM ON THE 6^{TH} OF MARCH 2019



CORRESPONDENCE WITH THE DEPARTMENT OF LABOUR ON THE 6TH OF MARCH 2019

DEPARTMENTAL REFERENCE NO: EC 30/5/1/3/2/10498 MP



Applicant:
Komani Quarry (Pty) Ltd
P.O. Box 13057
Arboretum
Bloemfontein
9305
Tel: 051 433 2964/5
Fax: 086 661 4441
Email: hein@raumix.co.za

BACKGROUND INFORMATION DOCUMENT

6 March 2019

Department of Labour Private Bag X9005 East London 5201

Attention: Mr Yawa

Dearsin

RE: NOTICE OF APPLICATION IN TERMS OF SECTION 27 OF THE MINERALS AND PETROLEUM RESOURCES DEVELOPMENT ACT, 2002 (ACT NO 28 OF 2002) AND THE NATIONAL ENVIRONMENTAL MANAGEMENT ACT, 1998 (ACT 107 OF 1998 NEMA) AS WELL AS THE ENVIRONMENTAL IMPACT ASSESSMENT REGULATIONS, 2014 (AS AMENDED 2017).

BACKGROUND INFORMATION

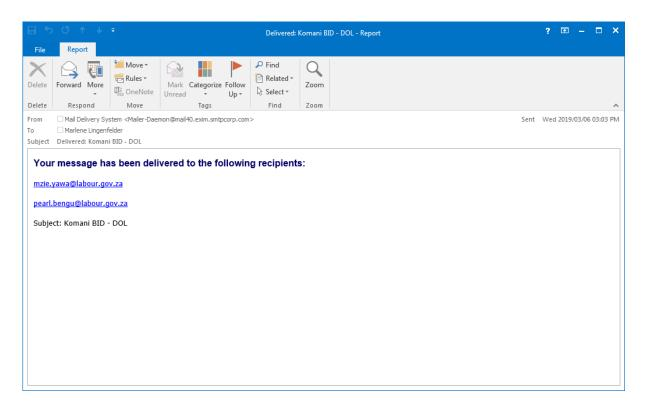
Queenstown Quarry is situated within the Chris Hani District Municipality and the Enoch Mgijima Local Municipality. The quarry is located 6 km to the west of Queenstown, adjacent to the N6 national route on a portion of the farm Lesseyton No. 81. The existing quarry has been a constant source of dolerite- and quartzite aggregate since 1970, and is currently operated by Queenstown Quarry (Pty) Ltd. Mining at the existing quarry is performed through open cast mining methods, with the loosened material processed at the crushing and screening plants, from where the various sized aggregates are stockpiled until sold and removed from site.

Komani Quarry (Pty) Ltd (hereinafter referred to as "the Applicant") applied for a mine permit to expand the existing dolerite quarry at Queenstown Quarry. The Applicant entered into a mining and offtake agreement with Raumix Aggregates (Pty) Ltd to win dolerite through opencast mining methods from the mining permit footprint area. In light of the said agreement, the Applicant appointed Raumix Aggregates (Pty) Ltd as the entity responsible for the financial and technical aspects of the proposed project, which will include, but not be limited to, the use of the existing equipment, infrastructure, labour force, and services at Queenstown Quarry.

the goal isn't to live forever, it is to protect a planet that will

Greenmined Environmental (Pty) Ltd (Tet: 021 851 2873 | Fax: 088 548 0679
Unit M01, Office No 38, AECI Site, Baker Square, Paardevlei, De Beers Avenue, Somerset West, 7130
Postnet Suite 82, Private Bag x16, Somerset West, 7129
Directors: 3 Smit; R L Shedlook; C Weideman | Reg No: 2012/056585/07 | VAT No. 4040288032





PROOF OF POST SEND TO THE DEPARTMENT OF LABOUR ON THE 6TH OF MARCH 2019



CORRESPONDENCE WITH THE DEPARTMENT OF WATER AND SANITATION ON THE 6TH OF MARCH 2019





Applicant:
Komani Quarry (Pty) Ltd
P.O. Box 13057
Arboretum
Bloemfontein
9305
Tel: 051 433 2964/5
Fax: 086 661 4441
Email: hein@raumix.co.za

BACKGROUND INFORMATION DOCUMENT

6 March 2019

Department of Water and Sanitation Private Bag X7485 King William's Town 5600

Attention: Ms P Makhanya

Dear madam

RE: NOTICE OF APPLICATION IN TERMS OF SECTION 27 OF THE MINERALS AND PETROLEUM RESOURCES DEVELOPMENT ACT, 2002 (ACT NO 28 OF 2002) AND THE NATIONAL ENVIRONMENTAL MANAGEMENT ACT, 1998 (ACT 107 OF 1998 NEMA) AS WELL AS THE ENVIRONMENTAL IMPACT ASSESSMENT REGULATIONS, 2014 (AS AMENDED 2017).

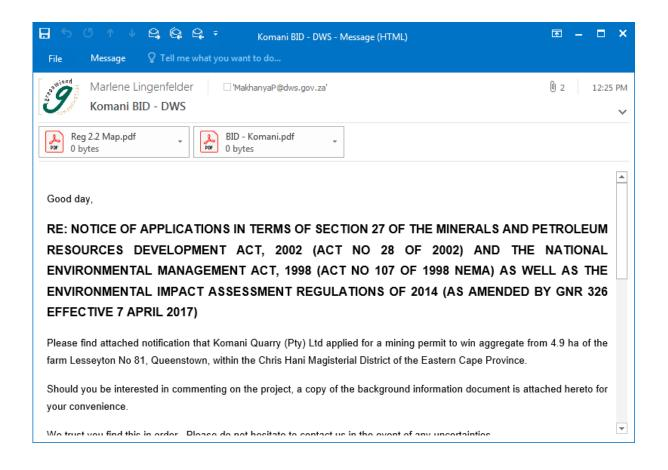
BACKGROUND INFORMATION

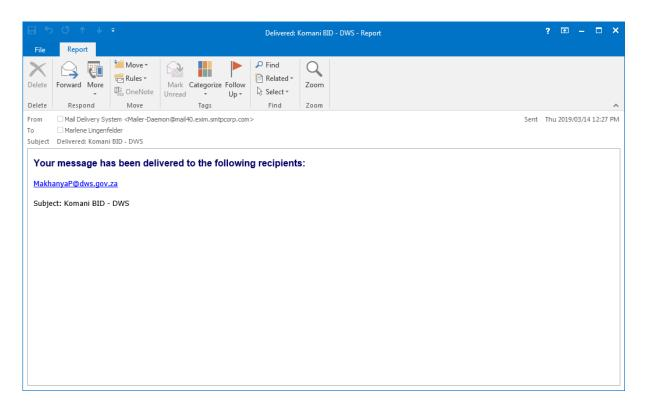
Queenstown Quarry is situated within the Chris Hani District Municipality and the Enoch Mgijima Local Municipality. The quarry is located 6 km to the west of Queenstown, adjacent to the N6 national route on a portion of the farm Lesseyton No. 81. The existing quarry has been a constant source of dolerite- and quartzite aggregate since 1970, and is currently operated by Queenstown Quarry (Pty) Ltd. Mining at the existing quarry is performed through open cast mining methods, with the loosened material processed at the crushing and screening plants, from where the various sized aggregates are stockpiled until sold and removed from site.

Komani Quarry (Pty) Ltd (hereinafter referred to as "the Applicant") applied for a mine permit to expand the existing dolerite quarry at Queenstown Quarry. The Applicant entered into a mining and offfake agreement with Raumix Aggregates (Pty) Ltd to win dolerite through opencast mining methods from the mining permit footprint area. In light of the said agreement, the Applicant appointed Raumix Aggregates (Pty) Ltd as the entity responsible for the financial and technical aspects of the proposed project, which will include, but not be limited to, the use of the existing equipment, infrastructure, labour force, and services at Queenstown Quarry.

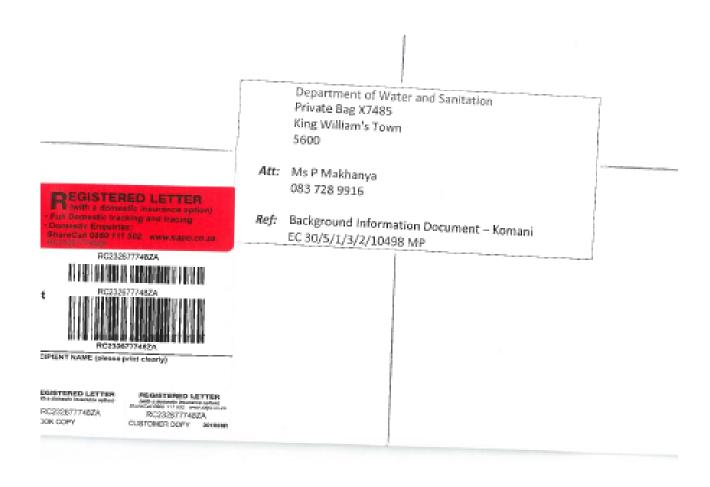
the goal isn't to live forever, it is to protect a planet that will

Greenmined Environmental (Pty) Ltd [Tel: 021 851 2873 | Fax: 088 546 0579
Unit M01, Office No 38, AECI Site, Baker Square, Paardevlei, De Beers Avenue, Somerset West, 7130
Postnet Suite 62, Private Bag x16, Somerset West, 7129
Directors: S Smit; R L Shedlook; C Weideman | Reg No: 2012/065685/07 | VAT No. 4040268032





PROOF OF POST SEND TO THE DEPARTMENT OF WATER AND SANITATION ON THE 6^{TH} OF MARCH 2019



CORRESPONDENCE WITH THE CHRIS HANI DISTRICT MUNICIPALITY ON THE 6^{TH} OF MARCH 2019

DEPARTMENTAL REFERENCE NO: EC 30/5/1/3/2/10498 MP



Applicant:
Komani Quarry (Pty) Ltd
P.O. Box 13057
Arboretum
Bloemfontein
9305
Tel: 051 433 2964/5
Fax: 036 661 4441
Email: hein@raumix.co.za

BACKGROUND INFORMATION DOCUMENT

6 March 2019

Chris Hani District Municipality Private Bag X17121 Komani 5321

Attention: Moppo Mene

Dear sir/madam

RE: NOTICE OF APPLICATION IN TERMS OF SECTION 27 OF THE MINERALS AND PETROLEUM RESOURCES DEVELOPMENT ACT, 2002 (ACT NO 28 OF 2002) AND THE NATIONAL ENVIRONMENTAL MANAGEMENT ACT, 1998 (ACT 107 OF 1998 NEMA) AS WELL AS THE ENVIRONMENTAL IMPACT ASSESSMENT REGULATIONS, 2014 (AS AMENDED 2017).

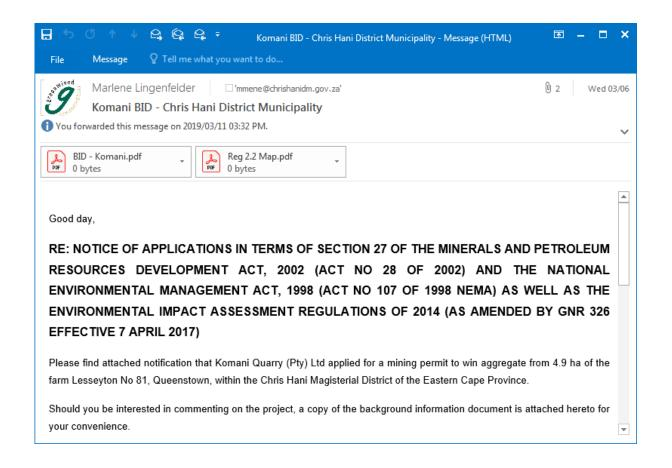
BACKGROUND INFORMATION

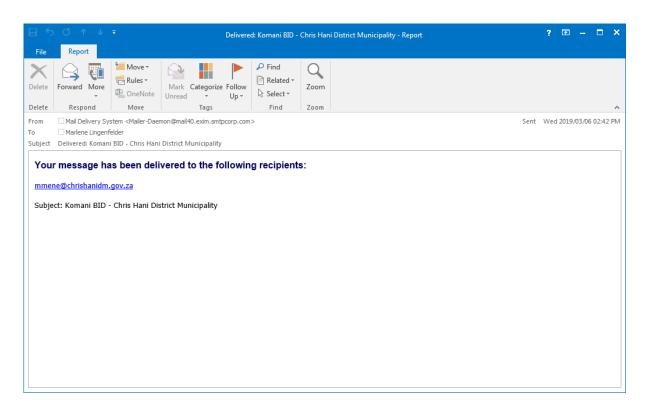
Queenstown Quarry is situated within the Chris Hani District Municipality and the Enoch Mgijma Local Municipality. The quarry is located 6 km to the west of Queenstown, adjacent to the N6 national route on a portion of the farm Lesseyton No. 81. The existing quarry has been a constant source of dolerite- and quartzite aggregate since 1970, and is currently operated by Queenstown Quarry (Pty) Ltd. Mining at the existing quarry is performed through open cast mining methods, with the loosened material processed at the crushing and screening plants, from where the various sized aggregates are stockpiled until sold and removed from site.

Komani Quarry (Pty) Ltd (hereinafter referred to as "the Applicant") applied for a mine permit to expand the existing dolerite quarry at Queenstown Quarry. The Applicant entered into a mining and offtake agreement with Raumix Aggregates (Pty) Ltd to win dolerite through opencast mining methods from the mining permit footprint area. In light of the said agreement, the Applicant appointed Raumix Aggregates (Pty) Ltd as the entity responsible for the financial and technical aspects of the proposed project, which will include, but not be limited to, the use of the existing equipment, infrastructure, labour force, and services at Queenstown Quarry.


the goal isn't to live forever, it is to protect a planet that will

Greenmined Environmental (Pty) Ltd [Tel: 0218612973 | Fax: 088648 0679
Unit M01, Office No 38, AECI Site, Baker Square, Paardevlei, De Beers Avenue, Somerset West, 7130
Postnet Suite 62, Private Bag x16, Somerset West, 7129
Directors: 8 Smit; R L Shedlook; C Weideman | Reg No: 2012/066686/07 | VAT No. 4040288032





PROOF OF POST SEND TO THE CHRIS HANI DISTRICT MUNICIPALITY ON THE 6^{TH} OF MARCH 2019



CORRESPONDENCE WITH THE ENOCH MGIJIMA LOCAL MUNICIPALITY ON THE 6^{TH} OF MARCH 2019

DEPARTMENTAL REFERENCE NO: EC 30/5/1/3/2/10498 MP



Applicant:
Komani Quarry (Pty) Ltd
P.O. Box 13057
Arboretum
Bloemfontein
9305
Tel: 051 433 2964/5
Fax: 086 661 4441
Email: hein@raumix.co.28

RACKGROUND INFORMATION DOCUMENT

6 March 2019

Enoch Mgijima Local Municipality Private Bag X7111, Queenstown, 5320

Attention: Mr S Nomandela

Dear sin

RE: NOTICE OF APPLICATION IN TERMS OF SECTION 27 OF THE MINERALS AND PETROLEUM RESOURCES DEVELOPMENT ACT, 2002 (ACT NO 28 OF 2002) AND THE NATIONAL ENVIRONMENTAL MANAGEMENT ACT, 1998 (ACT 107 OF 1998 NEMA) AS WELL AS THE ENVIRONMENTAL IMPACT ASSESSMENT REGULATIONS, 2014 (AS AMENDED 2017).

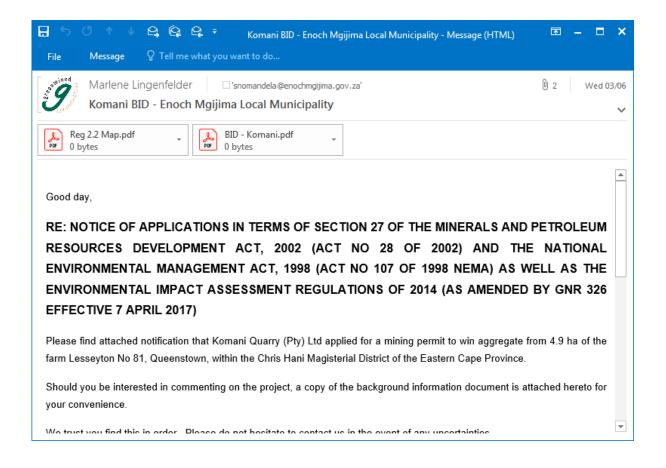
BACKGROUND INFORMATION

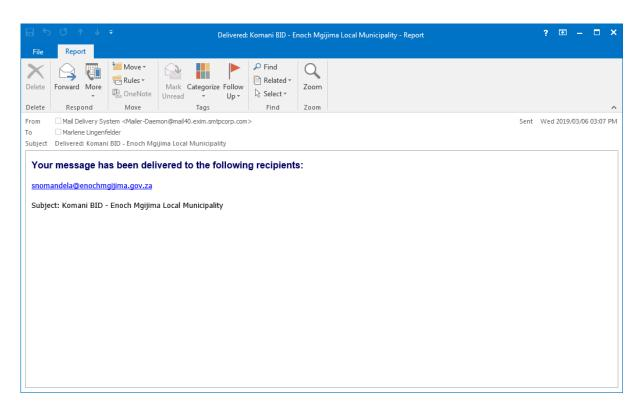
Queenstown Quarry is situated within the Chris Hani District Municipality and the Enoch Mgijima Local Municipality. The quarry is located 6 km to the west of Queenstown, adjacent to the N6 national route on a portion of the farm Lesseyton No. 81. The existing quarry has been a constant source of dolerite- and quartzite aggregate since 1970, and is currently operated by Queenstown Quarry (Pty) Ltd. Mining at the existing quarry is performed through open cast mining methods, with the loosened material processed at the crushing and screening plants, from where the various sized aggregates are stockpiled until sold and removed from site.

Komani Quarry (Pty) Ltd (hereinafter referred to as "the Applicant") applied for a mine permit to expand the existing dolerite quarry at Queenstown Quarry. The Applicant entered into a mining and offtake agreement with Raumix Aggregates (Pty) Ltd to win dolerite through opencast mining methods from the mining permit footprint area. In light of the said agreement, the Applicant appointed Raumix Aggregates (Pty) Ltd as the entity responsible for the financial and technical aspects of the proposed project, which will include, but not be limited to, the use of the existing equipment, infrastructure, labour force, and services at Queenstown Quarry.


the goal isn't to live forever, it is to protect a planet that will

Greenmined Environmental (Pty) Ltd (Tet: 0218612873 | Fax: 088648 0679
Unit M01, Office No 38, AECI Site, Baker Square, Paardevlei, De Beers Avenue, Somerset West, 7130
Postnet Suite 62, Private Bag x16, Somerset West, 7129
Directors: 8 Smit; R L Shedlook; C Weideman | Reg No: 2012/066686/07 | VAT No. 4040288032





PROOF OF POST SEND TO THE ENOCH MGIJIMA LOCAL MUNICIPALITY ON THE 6^{TH} OF MARCH 2019



CORRESPONDENCE WITH THE ENOCH MGIJIMA LOCAL MUNICIPALITY WARD 10 ON THE 6^{TH} OF MARCH 2019

DEPARTMENTAL REFERENCE NO: EC 30/5/1/3/2/10498 MP



Applicant:
Komani Quarry (Pty) Ltd
P.O. Box 13057
Arboretum
Bloemfontein
9305
Tel: 051 433 2964/5
Fax: 086 661 4441
Email: hein@raumix.co.za

BACKGROUND INFORMATION DOCUMENT

6 March 2019

Attention: Councillor Johannes Christoffel de Wet

Dear sir

RE: NOTICE OF APPLICATION IN TERMS OF SECTION 27 OF THE MINERALS AND PETROLEUM RESOURCES DEVELOPMENT ACT, 2002 (ACT NO 28 OF 2002) AND THE NATIONAL ENVIRONMENTAL MANAGEMENT ACT, 1998 (ACT 107 OF 1998 NEMA) AS WELL AS THE ENVIRONMENTAL IMPACT ASSESSMENT REGULATIONS, 2014 (AS AMENDED 2017).

BACKGROUND INFORMATION

Queenstown Quarry is situated within the Chris Hani District Municipality and the Enoch Mgijima Local Municipality. The quarry is located 6 km to the west of Queenstown, adjacent to the N6 national route on a portion of the farm Lesseyton No. 81. The existing quarry has been a constant source of dolerite- and quartzite aggregate since 1970, and is currently operated by Queenstown Quarry (Pty) Ltd. Mining at the existing quarry is performed through open cast mining methods, with the loosened material processed at the crushing and screening plants, from where the various sized aggregates are stockpiled until sold and removed from site.

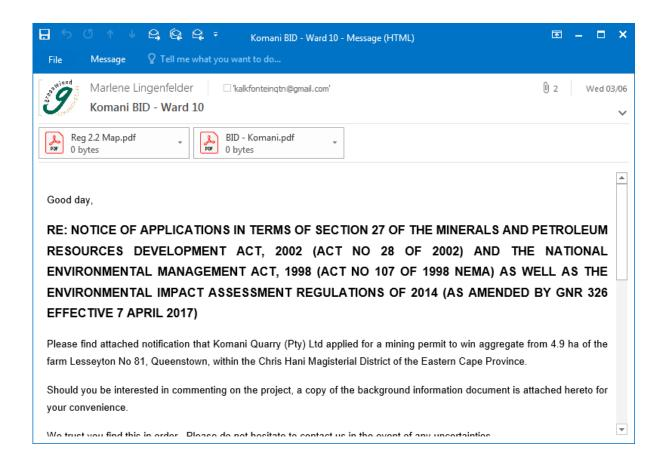
Komani Quarry (Pty) Ltd (hereinafter referred to as "the Applicant") applied for a mine permit to expand the existing dolerite quarry at Queenstown Quarry. The Applicant entered into a mining and offtake agreement with Raumix Aggregates (Pty) Ltd to win dolerite through opencast mining methods from the mining permit footprint area. In light of the said agreement, the Applicant appointed Raumix Aggregates (Pty) Ltd as the entity responsible for the financial and technical aspects of the proposed project, which will include, but not be limited to, the use of the existing equipment, infrastructure, labour force, and services at Queenstown Quarry.

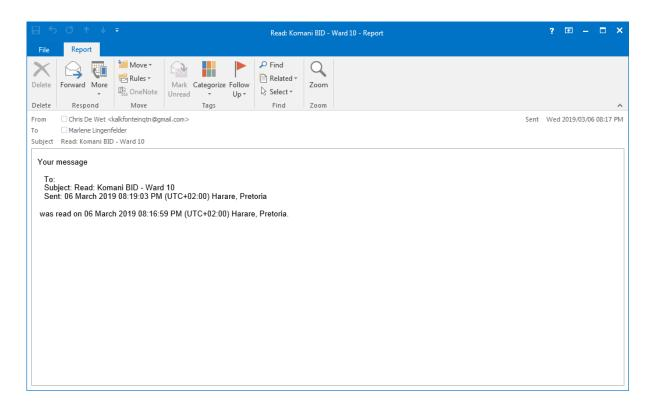
SITE DESCRIPTION

As mentioned the proposed application area will entail the extension of the existing dolerite quarry at Queenstown Quarry, ±6 km west of Queenstown adjacent to the N6. The extent of the proposed mining footprint is 4.9 ha, and the GPS coordinates of the area applied for are as listed below.

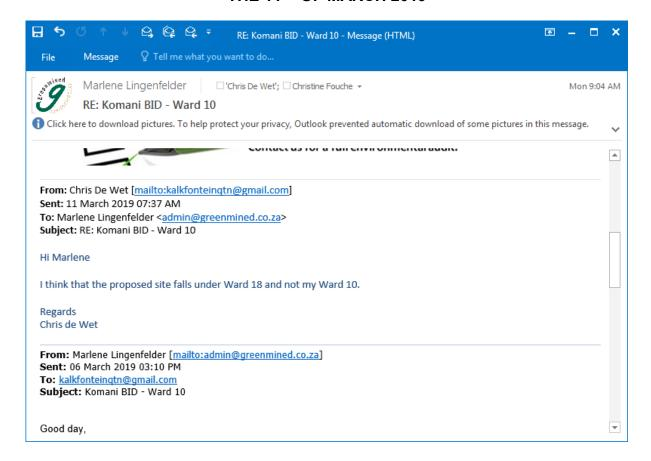
the goal isn't to live forever, it is to protect a planet that will

Greenmined Environmental (Pty) Ltd (Tel: 021 861 2873 | Fax: 088 648 0679
Unit M01, Office No 38, AECI Site, Baker Square, Paardevlei, De Beers Avenue, Somerset West, 7130
Postnet Suite 62, Private Bag x16, Somerset West, 7129
Directors: 3 Smit; R L Shedlook; C Weideman | Reg No: 2012/066686/07 | VAT No. 4040283032






RESPONSE RECEIVED FROM THE ENOCH MGIJIMA LOCAL MUNICIPALITY WARD 10 ON THE 11^{TH} OF MARCH 2019



RESPONSE SEND TO THE ENOCH MGIJIMA LOCAL MUNICIPALITY WARD 10 ON THE 11TH OF MARCH 2019



CORRESPONDENCE WITH THE ENOCH MGIJIMA LOCAL MUNICIPALITY WARD 18 ON THE 6^{TH} OF MARCH 2019

DEPARTMENTAL REFERENCE NO: EC 30/5/1/3/2/10498 MP



Applicant:
Komani Quarry (Pty) Ltd
P.O. Box 13057
Arboretum
Bloemfontein
9305
Tel: 051 433 2964/5
Fax: 036 661 4441
Email: hein@raumix.co.za

BACKGROUND INFORMATION DOCUMENT

26 February 2019

To whom it may concern

RE: NOTICE OF APPLICATION IN TERMS OF SECTION 27 OF THE MINERALS AND PETROLEUM RESOURCES DEVELOPMENT ACT, 2002 (ACT NO 28 OF 2002) AND THE NATIONAL ENVIRONMENTAL MANAGEMENT ACT, 1998 (ACT 107 OF 1998 NEMA) AS WELL AS THE ENVIRONMENTAL IMPACT ASSESSMENT REGULATIONS, 2014 (AS AMENDED 2017).

RACKGROUND INFORMATION

Queenstown Quarry is situated within the Chris Hani District Municipality and the Enoch Mgijima Local Municipality. The quarry is located 6 km to the west of Queenstown, adjacent to the N6 national route on a portion of the farm Lesseyton No. 81. The existing quarry has been a constant source of dolerite- and quartzite aggregate since 1970, and is currently operated by Queenstown Quarry (Pty) Ltd. Mining at the existing quarry is performed through open cast mining methods, with the loosened material processed at the crushing and screening plants, from where the various sized aggregates are stockpiled until sold and removed from site.

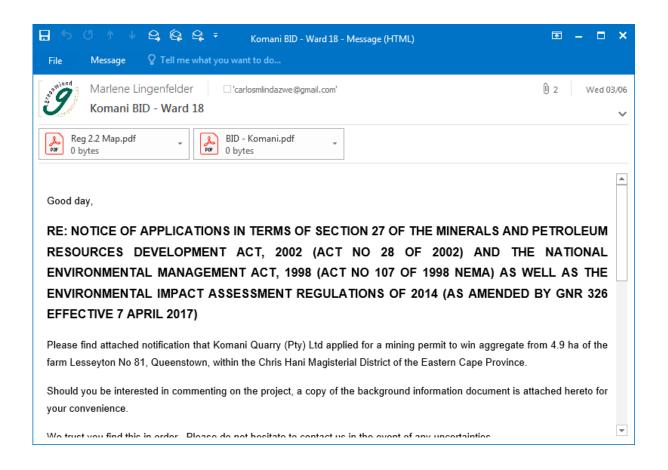
Komani Quarry (Pty) Ltd (hereinafter referred to as "the Applicant") applied for a mine permit to expand the existing dolerite quarry at Queenstown Quarry. The Applicant entered into a mining and offtake agreement with Raumix Aggregates (Pty) Ltd to win dolerite through opencast mining methods from the mining permit footprint area. In light of the said agreement, the Applicant appointed Raumix Aggregates (Pty) Ltd as the entity responsible for the financial and technical aspects of the proposed project, which will include, but not be limited to, the use of the existing equipment, infrastructure, labour force, and services at Queenstown Quarry.

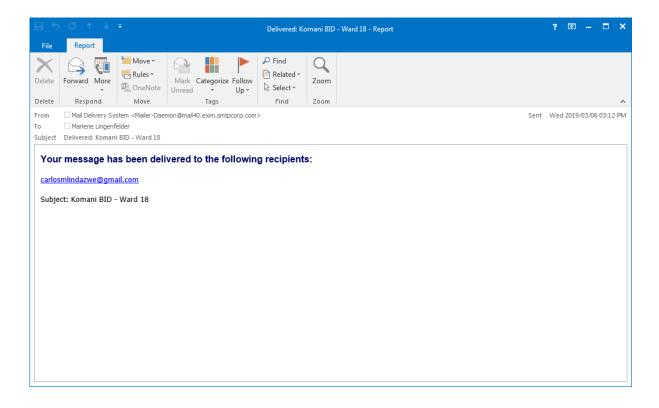
SITE DESCRIPTION

As mentioned the proposed application area will entail the extension of the existing dolerite quarry at Queenstown Quarry, ±6 km west of Queenstown adjacent to the N6. The extent of the proposed mining footprint is 4.9 ha, and the GPS coordinates of the area applied for are as listed below.

the goal isn't to live forever, it is to protect a planet that will

Greenmined Environmental (Pty) Ltd (Tel: 021 861 2873 | Fax: 088 648 0679
Unit M01, Office No 38, AECI Site, Baker Square, Paardevlei, De Beers Avenue, Somerset West, 7180
Postnet Suite 82, Private Bag x16, Somerset West, 7129
Directors: 3 Smit; R L Shedlook; C Weideman | Reg No: 2012/066686/07 | VAT No. 4040288032





PROOF OF POST SEND TO THE ENOCH MGIJIMA LOCAL MUNICIPALITY WARD 18 ON THE 6^{TH} OF MARCH 2019

Enoch Mgijima Local Municipality Ward 18 PO Box 1801 Queenstown, 5320 Att: Councillor Unathi Carlos Milindazwe 082 391 7248 EGISTERED LETTER Full Domestic tracking and tracking Ref: Background Information Document - Komani Domestic Enquiries: ShareCall 0860 111 592 | www.sapo.co.za EC 30/5/1/3/2/10498 MP R0232677725ZA 160 D RECIPIENT NAME (please print clearly) REGISTERED LETTER

MANUFACTURE DESCRIPTION

PLANTERS OF THE PROPERTY OF THE PR REGISTERED LETTER PICZ32STTT25ZA CUSTOMER COPY 6410868 A BOOK COPY

CORRESPONDENCE WITH THE DEPARTMENT OF PUBLIC WORKS ON THE 6TH OF MARCH 2019

DEPARTMENTAL REFERENCE NO: EC 30/5/1/3/2/10498 MP



Applicant: Komani Quarry (Pty) Ltd P.O. Box 13057 Arboretum Bloemfontein 9305 Tel: 051 433 2964/5 Fax: 086 661 4441

Email: hein@raumix.co.za

BACKGROUND INFORMATION DOCUMENT

6 March 2019

Department of Public Works Private Bag X0022 Bisho 5605

Attention: Mr MD Qwasoe

Dear sin

RE: NOTICE OF APPLICATION IN TERMS OF SECTION 27 OF THE MINERALS AND PETROLEUM RESOURCES DEVELOPMENT ACT, 2002 (ACT NO 28 OF 2002) AND THE NATIONAL ENVIRONMENTAL MANAGEMENT ACT, 1998 (ACT 107 OF 1998 NEMA) AS WELL AS THE ENVIRONMENTAL IMPACT ASSESSMENT REGULATIONS, 2014 (AS AMENDED 2017).

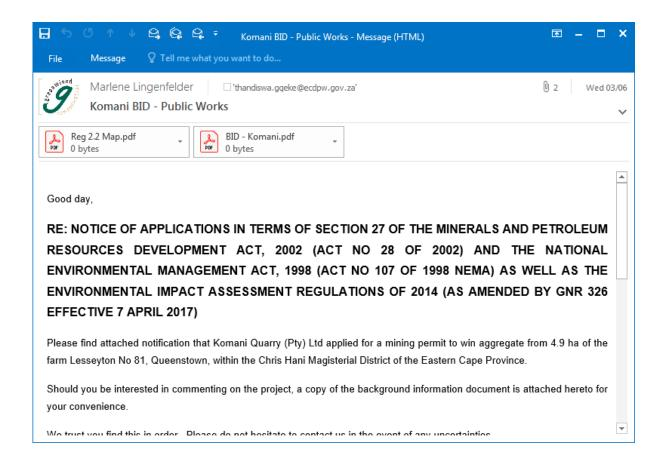
BACKGROUND INFORMATION

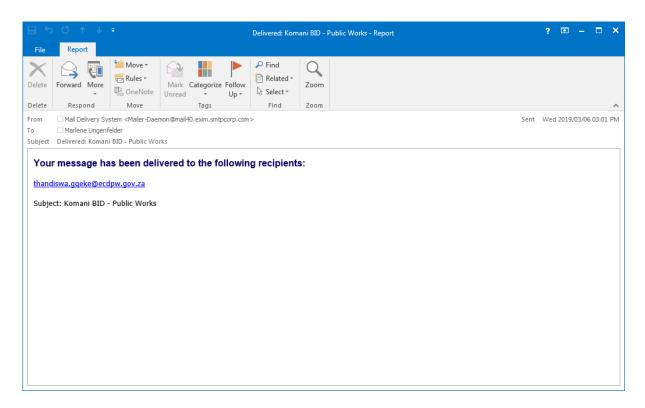
Queenstown Quarry is situated within the Chris Hani District Municipality and the Enoch Mgijma Local Municipality. The quarry is located 6 km to the west of Queenstown, adjacent to the N6 national route on a portion of the farm Lesseyton No. 81. The existing quarry has been a constant source of dolerite- and quartzite aggregate since 1970, and is currently operated by Queenstown Quarry (Pty) Ltd. Mining at the existing quarry is performed through open cast mining methods, with the loosened material processed at the crushing and screening plants, from where the various sized aggregates are stockpiled until sold and removed from site.

Komani Quarry (Pty) Ltd (hereinafter referred to as "the Applicant") applied for a mine permit to expand the existing dolerite quarry at Queenstown Quarry. The Applicant entered into a mining and offtake agreement with Raumix Aggregates (Pty) Ltd to win dolerite through opencast mining methods from the mining permit footprint area. In light of the said agreement, the Applicant appointed Raumix Aggregates (Pty) Ltd as the entity responsible for the financial and technical aspects of the proposed project, which will include, but not be limited to, the use of the existing equipment, infrastructure, labour force, and services at Queenstown Quarry.

the goal isn't to live forever, it is to protect a planet that will

Greenmined Environmental (Pty) Ltd (Tet: 021 861 2873 | Fax: 088 648 0679
Unit M01, Office No 38, AECI Site, Baker Square, Paardevlei, De Beers Avenue, Somerset West, 7130
Postnet Suite 82, Private Bag x16, Somerset West, 7129
Directors: 3 Smit; R L Shedlook; C Weideman | Reg No: 2012/066686/07 | VAT No. 4040283032





PROOF OF POST SEND TO THE DEPARTMENT OF PUBLIC WORKS ON THE 6^{TH} OF MARCH 2019

Department of Public Works Private Bag X0022 Bisho 5605 Att: Mr MD Qwasoe 040 602 4244 GISTERED LETTER ith a domestic insurance option) moute dracking and tracing Ref: Background Information Document - Komani Enganes: 3663 111 562 www.napo co.ca EC 30/5/1/3/2/10498 MP RC2320775892A E DOME TALKARAMIN DE TOP ANAMOURA ES DE MODRA MARK (please print clearly) REGISTERED LETTER
THE STREET BY THE STREET
FRANCIS RIGHT SET WHICH SET IN THE STREET
RC220677588ZA
CUSTOMER COPY 291688 OD LETTER 7599ZA

CORRESPONDENCE WITH THE DEPARTMENT OF EDUCATION ON THE 8^{TH} OF MARCH 2019

DEPARTMENTAL REFERENCE NO: EC 30/5/1/3/2/10498 MP



Applicant: Komani Quarry (Pty) Ltd P.O. Box 13057 Arboretum Bloemfontein 9305 Tel: 051 433 2964/5 Fax: 086 661 4441

Email: hein@raumix.co.za

BACKGROUND INFORMATION DOCUMENT

8 March 2019

Department of Education - EC Private Bag X0032 Bhisho 5605

Attention: Mr Ntandazo Matika

Dear sin

RE: NOTICE OF APPLICATION IN TERMS OF SECTION 27 OF THE MINERALS AND PETROLEUM RESOURCES DEVELOPMENT ACT, 2002 (ACT NO 28 OF 2002) AND THE NATIONAL ENVIRONMENTAL MANAGEMENT ACT, 1998 (ACT 107 OF 1998 NEMA) AS WELL AS THE ENVIRONMENTAL IMPACT ASSESSMENT REGULATIONS, 2014 (AS AMENDED 2017).

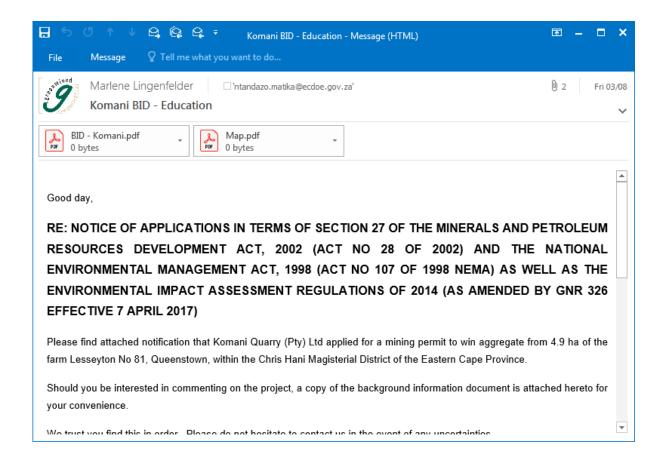
BACKGROUND INFORMATION

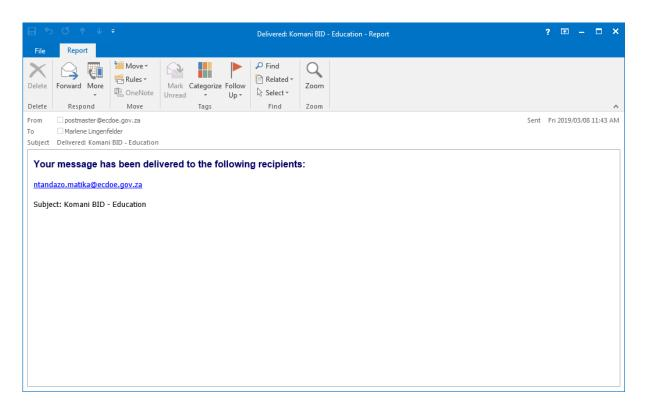
Queenstown Quarry is situated within the Chris Hani District Municipality and the Enoch Mgijima Local Municipality. The quarry is located 6 km to the west of Queenstown, adjacent to the N6 national route on a portion of the farm Lesseyton No. 81. The existing quarry has been a constant source of dolerite- and quartzite aggregate since 1970, and is currently operated by Queenstown Quarry (Pty) Ltd. Mining at the existing quarry is performed through open cast mining methods, with the loosened material processed at the crushing and screening plants, from where the various sized aggregates are stockpiled until sold and removed from site.

Komani Quarry (Pty) Ltd (hereinafter referred to as "the Applicant") applied for a mine permit to expand the existing dolerite quarry at Queenstown Quarry. The Applicant entered into a mining and offtake agreement with Raumix Aggregates (Pty) Ltd to win dolerite through opencast mining methods from the mining permit footprint area. In light of the said agreement, the Applicant appointed Raumix Aggregates (Pty) Ltd as the entity responsible for the financial and technical aspects of the proposed project, which will include, but not be limited to, the use of the existing equipment, infrastructure, labour force, and services at Queenstown Quarry.

the goal isn't to live forever, it is to protect a planet that will

Greenmined Environmental (Pty) Ltd (Tel: 021 851 2873 | Fax: 088 548 0679
Unit M01, Office No 38, AECI Site, Baker Square, Paardevlei, De Beers Avenue, Somerset West, 7130
Postnet Suite 62, Private Bag x16, Somerset West, 7128
Directors: 8 Smit; R L Shedlook; C Weideman | Reg No: 2012/066686/07 | VAT No. 4040288032





PROOF OF POST SEND THE DEPARTMENT OF EDUCATION ON THE 8TH OF MARCH 2019



CORRESPONDENCE WITH SANRAL ON THE 6TH OF MARCH 2019

DEPARTMENTAL REFERENCE NO: EC 30/5/1/3/2/10498 MP



Applicant: Komani Quarry (Pty) Ltd P.O. Box 13057 Arboretum Bloemfontein 9305 Tel: 051 433 2964/5 Fax: 086 661 4441

Email: hein@raumix.co.za

BACKGROUND INFORMATION DOCUMENT

6 March 2019

Sanral Statutory Control 20 Shoreward Drive Baywest Port Elizabeth 6025

Attention: Chumisa Njingana

Dear madam

RE: NOTICE OF APPLICATION IN TERMS OF SECTION 27 OF THE MINERALS AND PETROLEUM RESOURCES DEVELOPMENT ACT, 2002 (ACT NO 28 OF 2002) AND THE NATIONAL ENVIRONMENTAL MANAGEMENT ACT, 1998 (ACT 107 OF 1998 NEMA) AS WELL AS THE ENVIRONMENTAL IMPACT ASSESSMENT REGULATIONS, 2014 (AS AMENDED 2017).

BACKGROUND INFORMATION

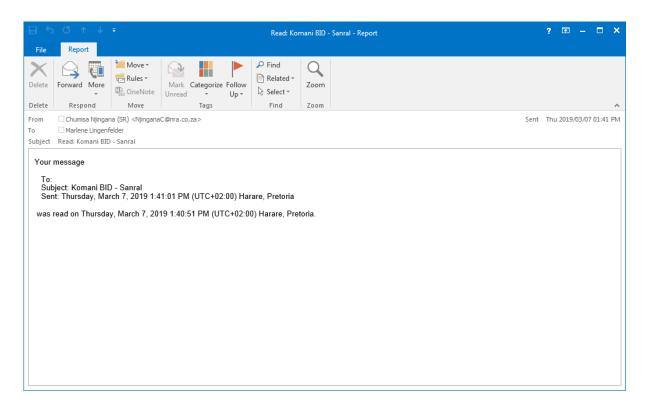
Queenstown Quarry is situated within the Chris Hani District Municipality and the Enoch Mgijima Local Municipality. The quarry is located 6 km to the west of Queenstown, adjacent to the N6 national route on a portion of the farm Lesseyton No. 81. The existing quarry has been a constant source of dolerite- and quartzite aggregate since 1970, and is currently operated by Queenstown Quarry (Pty) Ltd. Mining at the existing quarry is performed through open cast mining methods, with the loosened material processed at the crushing and screening plants, from where the various sized aggregates are stockpiled until sold and removed from site.

Komani Quarry (Pty) Ltd (hereinafter referred to as "the Applicant") applied for a mine permit to expand the existing dolerite quarry at Queenstown Quarry. The Applicant entered into a mining and offtake agreement with Raumix Aggregates (Pty) Ltd to win dolerite through opencast mining methods from the mining permit footprint area. In light of the said agreement, the Applicant appointed Raumix Aggregates (Pty) Ltd as the entity responsible for the financial and technical aspects of the proposed project, which will include, but not be limited to, the use of the existing equipment, infrastructure, labour force, and services at Queenstown Quarry.

the goal isn't to live forever, it is to protect a planet that will

Greenmined Environmental (Pty) Ltd (Tel: 021 861 2873 | Fax: 088 648 0679
Unit M01, Office No 38, AECI Site, Baker Square, Paardevlei, De Beers Avenue, Somerset West, 7180
Postnet Suite 62, Private Bag x16, Somerset West, 7129
Directors: 8 Smit; R L Shedlook; C Weideman | Reg No: 2012/066886/07 | VAT No. 4040288032





PROOF OF POST SEND TO SANRAL ON THE 6TH OF MARCH 2019



COMMENTS RECEIVED FROM SANRAL ON THE 2ND OF APRIL 2019

Fax Number: +27 (0) 41 492 0201 S11/1/1 Reference: Contact Line: +27 (0) 41 398 3200 01 April 2019 Date: Direct Line: +27 (0) 41 398 3250 Chumisa Njingana Enquiries: njinganac@nra.co.za Website: www.nra.co.za Email:

SANRAL BUILDING SOUTH AFRICA THROUGH BETTER ROADS

Komani Quarry (Pty) Ltd P. O. Box 13057 Arboretum Bloemfontein 9305

Attention: Ms. Marlene Lingenfelder

Dear Madam

THE SOUTH AFRICAN NATIONAL ROADS AGENCY LIMITED AND NATIONAL ROADS ACT, 1998 (ACT 7 OF 1998): NATIONAL ROUTE N6 SECTION 4: PROPOSED MINING PERMIT AREA OF KOMANI QUARRY

Your email dated 07 March 2019 on the above mater, refers.

The South African Roads Agency SOC Limited (SANRAL) has the following comments with regards to the above:

- No structure shall be erected closer than 30 metres from the national road reserve fence and 500 metres from any point of intersection.
- If access is required from the National Road N6, an approval from SANRAL is required, otherwise access can be obtained from the nearest numbered route.
- The developer will accordingly be required to establish and maintain a pedestrian proof brick/concrete wall along the full extent of the development to prevent pedestrian access onto the N6.
- Only where drainage crosses the boundary wall, a non-solid boundary is accepted. Any future negative impacts in this regard will be considered to be the responsibility of the developer to correct.
- SANRAL shall not be held liable should it be found at any future time that noise emanating from the national road, presents a problem in the development adjacent to the national road.
- All storm water discharged or diverted from the national road shall be received and disposed of. A drainage plan has to be submitted to this office for consideration.

Southern Region 20 Shoreword Drive, Bay West, Port Elsabeth, 6025 | PO Box 24210, Bay West, Port Elsabeth, South Africa, 6034 | Tel +27 (0) 41 368 3200 Figs. +27 (0) 41 492 0301 | Ernall info@sannal.co.zo | Visit us at www.sannal.co.zo

Directoris: Nºr R Minist (Chalipperson), Nºr S Maccooms (CSC), No. A. Haldbook, Nºr C Hilabook, No. Z Algonyago, Dr A Lavdess, No. D Machille Micol, Nºr M Maleta | Company Secretary Pis AA Method Bars. No. 1998/009584/30 Page 1 of 2

53



- No advertising shall be directed or displayed to be visible from the national road during the development or construction of this development. All advertising shall be subject to SANRAL's approval.
- A formal application together with the plans of the proposed establishment must be submitted to SANRAL for approval.
- Construction of all work may only commence after a written approval has been obtained by SANRAL.

Yours faithfully

C.C. Njingana For M.S. Peterson

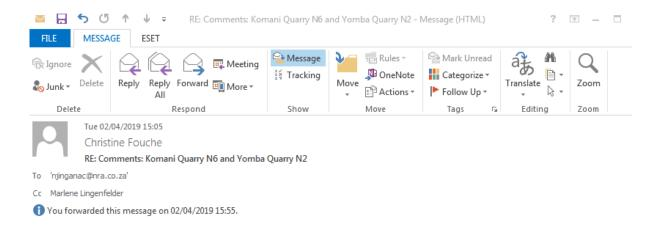
Regional Manager: Southern Region

Copy to:

Route Manager - Ms. Aphelele Ndandani n6@thm.co.za

Neg. No. 1094/009384/30 Roge 2 of 2

ACKNOWLEDGEMENT OF RECEIPT SENT TO SANRAL ON THE 2ND OF APRIL 2019



Dear Chumisa

Greenmined Environmental (Pty) Ltd herewith acknowledge and thank you for the comments submitted on the mining permit application of Komani Quarry (Pty) Ltd over a portion of the farm Lesseyton No 81, Chris Hani magisterial district, Eastern Cape Province.

We registered SANRAL as an interested and affected party on the project, and will keep you posted throughout the EIA process as well as provide you with access to the relevant EIA documents. Your comments have been noted and will be incorporated and responded to in the Draft Basic Assessment Report (DBAR) that will follow in due course.

We trust you find this in order. Please do not hesitate to contact me in the event of any uncertainties.

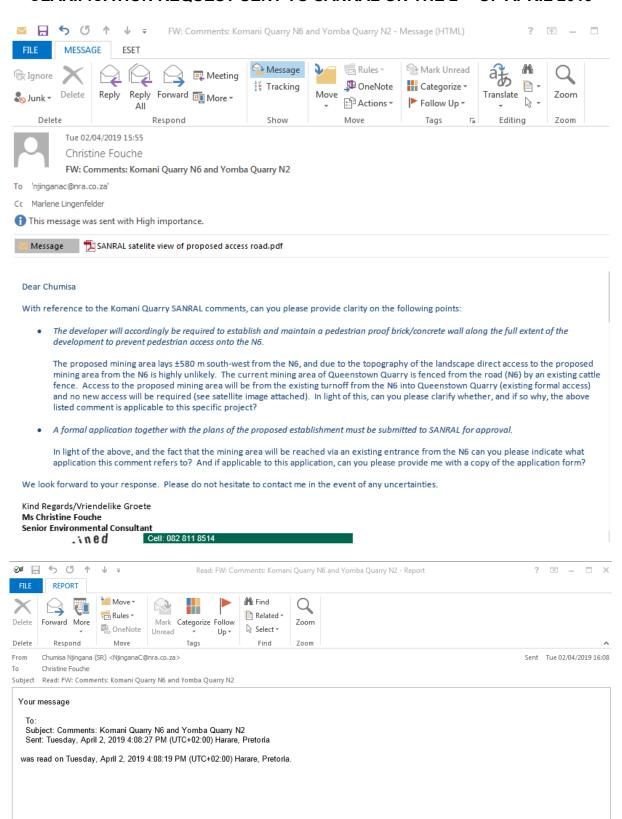
Kind Regards/Vriendelike Groete
Ms Christine Fouche
Senior Environmental Consultant



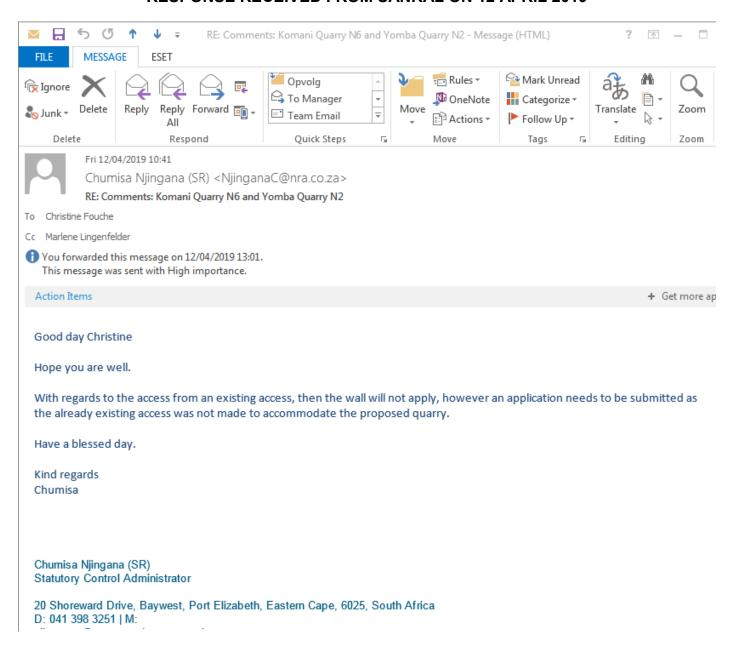
Cell: 082 811 8514
Fax: 086 546 0579

Head Office:
Unit MO1, No 36 AECI site
Baker Square, Paardevlei
De Beers Avenue
Somerset West
7130
Tel: 021 851 2673

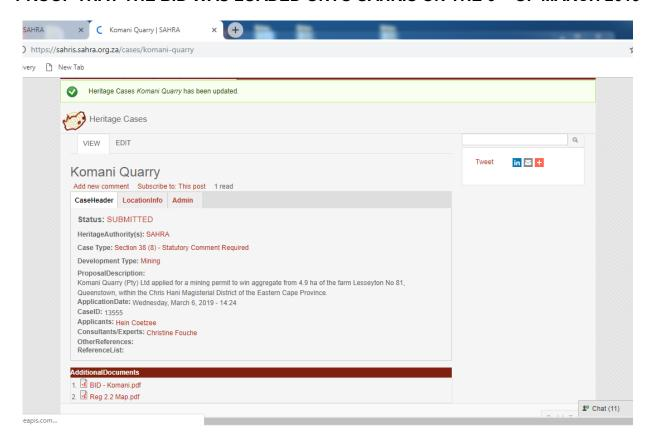
CLARIFICATION REQUEST SENT TO SANRAL ON THE 2ND OF APRIL 2019



RESPONSE RECEIVED FROM SANRAL ON 12 APRIL 2019



PROOF THAT THE BID WAS LOADED ONTO SAHRIS ON THE 6TH OF MARCH 2019



NOTIFICATION OF LANDOWNER, NEIGHBOURS AND OTHER I&AP'S

Organisation	Name	
Department of Public Works on behalf of the Department of Rural Development and Agragrian Reform (landowner)	Mr MD Qwase	
Lesseyton Community	 Me T Bongani Me L Buller Me A Christin Me M Joka Mr X Joka Mr Z Louw Mr M Ma-Awu Mr N Matyen Mr A Mbalula Mr K Mbalula Mr T Natlanin Mr N Nganjane Mr Pezile Ngonyama Mr ZB Tonga Mr O Zibaya Mr Z Zibaya 	
Portion 0 (Remaining Extent) of the farm Doornhoek 177	Mr Greyvenstein	
Portion 0 (Remaining Extent) of the farm Weltevreeden North 175	Mr T Visser	
Civil and General CC	Mr I McEwan	
Portion 31 of the farm Weltevreeden North 175	Mr M Green	
Portion 46 of the farm Weltevreeden North 175	Mr L Nel	
Portion 8 of the farm Adanja 174	Mrs Y Edwards	
Portion 0 (Remaining Extent) of the farm Providence 149	Mr L Moorcroft	
Portino 38 of the farm Weltevreeden North 175	Mr A Green	

EXAMPLE OF THE PAMPHLET DISTRIBUTED (BY HAND) TO THE NEIGHBOURS AND **COMMUNITY MEMBERS**

DEPARTMENTAL REFERENCE NO: EC 30/5/1/3/2/10498 MP



Applicant: Komani Quarry (Pty) Ltd P.O. Box 13057 Arboretum Bloemfontein. 9305 Tel: 051 433 2964/5 Fax: 086 661 4441

Email: hein@raumix.co.za

NOTICE OF MINING PERMIT APPLICATION

Notice is hereby given in terms of Section 27 of the Mineral and Petroleum Resources Development Act, 2002 (Act No 28 of 2002) and the National Environmental Management Act, 1998 (act 107 of 1998 NEMA) as well as the Environmental Impact Assessment Regulations 2014 (as amended 2017) that Komani Quarry (Pty) Ltd ("Applicant") applied for:

- environmental authorization to mine dolerite aggregate from a portion of the farm Lesseyton No. 81 situated in the Chris Hani magisterial district of the Eastern Cape Province.
- a mining permit in terms of Section 27 of the Mineral and Petroleum Resources Development Act, 2002 (Act No 28 of 2002) to the Department of Mineral Resources.

The proposed project (with reference number EC 30/5/1/3/2/10498 MP) entails the extension of the existing dolerite quarry at Queenstown Quarry. The proposed extension area lays to the southeast (towards Queenstown) of the existing quarry pit. The Applicant entered into a mining and offtake agreement with Raumix Aggregates (Pty) Ltd to win dolerite through opencast mining methods from the mining permit footprint area, should the application be approved. The mining method will make use of blasting in order to loosen the hard rock; upon which the loosened material will be transported to the existing crushing and screening processing plant of Queenstown Quarry where it will be screened to various sized stockolles, before sold and transported from site to clients.

The proposed project triggers the following listed activities in terms of NEMA, 1998 and the EIA Regulations 2014 (as amended 2017) and therefore requires a basic assessment process to obtain environmental authorization:

GNR 327 Listing Notice 1 of 2017 Activity 21:

Any activity including the operation of that activity which requires a mining permit in terms of section 27 of the Mineral and Petroleum Resources Development Act, 2002 (Act No 28 of 2002), including -

- a) associated infrastructure, structures and earthworks, directly related to the extraction of a mineral resource; or
- the primary processing of a mineral resource including winning, extraction, classifying, concentrating, crushing, screening or washing.

GNR 327 Listing Notice 1 of 2017 Activity 22:

The decommissioning of any activity requiring -

- a closure certificate in terms of section 43 of the Mineral and Petroleum Resources Development Act, 2002 (act No. 28 of 2002); or
- a prospecting right, mining right, mining permit, production right or exploration right, where the throughput of the activity has reduced by 90% or more over a period of 5 years excluding where the competent authority has in writing agreed that such reduction in throughput does not constitute closure.

GNR 327 Listing Notice 1 of 2017 Activity 27:

The clearance of an area of 1 hectares or more, but less than 20 hectares of Indigenous vegetation.

GNR 327 Listing Notice 1 of 2017 Activity 28:

Residential, mixed, retail, commercial, industrial or institutional developments where such land was used for agriculture, game farming, equestrian purposes or afforestation on or after 01 April 1998 and where such development:

Will occur outside an urban area, where the total land to be developed is bigger than 1 hectare, the goal isn't to live forever, it is to protect a planet that will

Greenmined Environmental (Pty) Ltd |Tel: 021 851 2673 | Fax: 086 546 0579 Unit M01, Office No 36, AECI Site, Baker Square, Paardevlei, De Beers Avenue, Somerset West, 7130 Postnet Suite 62, Private Bag x15, Somerset West, 7129

Directors: S Smit; R L Shedlock; C Weideman | Reg No: 2012/055565/07 | VAT No. 4040263032



Should you be interested in commenting on the project, a copy of the background information document can be obtained from Greenmined Environmental, or alternatively downloaded from the Greenmined website (www.greenmined.com). Interested and Affected Parties (I&AP's) are invited to provide written comments. I&AP's must provide their comments with their name and contact details to the environmental consultant indicated below by 12 April 2019. Should you require the documentation in another language or need additional information please contact Greenmined Environmental.

A register of I&AP's that submitted written comments or requested to be registered will be opened. All organs of state which have jurisdiction in respect of the activity will also be listed on the register. Please note that only registered I&AP's will be entitled to comment on reports and plans to be submitted to the Department, provided that the party provides its name, contact details and address and discloses any direct business, financial, personal or other interest which the party may have in the approval or refusal of the application. The Draft Basic Assessment Report (DBAR) will be made available to the public for a 30 days review period. An electronic copy of the report will be published on the Greenmined Environmental website. All registered I&AP's and stakeholders will be notified of the commenting period in advance as above. The DBAR will then be updated to reflect the comments received during the public commenting period. Thereafter, the Final Basic Assessment Report (FBAR) will be submitted to DMR for its consideration as part of the authorization process in terms of the NEMA, 2014 regulations (as amended 2017). A copy of the FBAR will be made available on the Greenmined Environmental website. All registered I&AP's and stakeholders will be notified in writing within 14 days of the date of the decision of the outcome of the application, including the reasons for the decision and the right of appeal.

The contact consultant is Greenmined Environmental, Sulte 62, Private Bag X15, Somerset West, 7129 or contact Christine Fouche at (082) 811 8514 or Tel (021) 851 2673, (Fax) (086) 546 0579, (email) christine.f@greenmined.co.za.

We trust you will find this in order. Please do not hesitate to contact me in the event of any uncertainties.

Kind Regards

Christine Fouche

Greenmined Environmental

PROOF OF HAND DELIVERED DOCUMENTS TO MR ANDREW GREEN ON THE 13TH OF MARCH 2019



DMR REF NO: EC 30/5/1/3/2/10498 MP

Herewith I, ANDREW GREEN received the pamphlets with regard to the Komani Quarry (Pty) Ltd mining permit application that I will present to the Lesseyton Community as part of the initial public participation process of the EIA application.

The intention of the pamphlets are to inform the Lesseyton residents of the mining permit application (EC 30/5/1/3/2/10498 MP) that was lodged with the Department of Mineral Resources, and invite them to register as interested and affected parties on the project should they be interested.

Datum

the goal isn't to live forever, it is to protect a planet that will

PROOF OF HAND DELIVERED DOCUMENTS TO MR MURRAY GREEN ON THE 13^{TH} OF MARCH 2019



DMR REF NO: EC 30/5/1/3/2/10498 MP

(Pty) Ltd mining permit application that I will present to the Lesseyton Community as part of the initial public participation process of the EIA application.

The intention of the pamphlets are to inform the Lesseyton residents of the mining permit application (EC 30/5/1/3/2/10498 MP) that was lodged with the Department of Mineral Resources, and invite them to register as interested and affected parties on the project should they be interested.

Signature

13-03-19

Datum

the goal isn't to live forever, it is to protect a planet that will

PROOF OF HAND DELIVERED DOCUMENTS TO MR LUDWIG NEL ON THE 13TH OF MARCH 2019



DMR REF NO: EC 30/5/1/3/2/10498 MP

Herewith I, Ludwig Cel, received the pamphlets with regard to the Komani Quarry (Pty) Ltd mining permit application that I will present to the Lesseyton Community as part of the initial public participation process of the EIA application.

The intention of the pamphlets are to inform the Lesseyton residents of the mining permit application (EC 30/5/1/3/2/10498 MP) that was lodged with the Department of Mineral Resources, and invite them to register as interested and affected parties on the project should they be interested.

Signature `

13.03. (4

Datum

the goal isn't to live forever, it is to protect a planet that will

Greenmined Environmental (Pty) Ltd [Tel: 021 851 2673 | Fax: 086 546 0579
Unit M01, Office No 36, AECI Site, Baker Square, Paardevlei, De Beers Avenue, Somerset West, 7130
Postnet Suite 62, Private Bag x15, Somerset West, 7129
Directors: S Smit; R L Shedlock; C Weldeman | Reg No: 2012/055565/07 | VAT No. 4040253032

PROOF OF HAND DELIVERED DOCUMENTS TO MR Z LOUW (LESSEYTON COMMUNITY LEADER) ON THE 13TH OF MARCH 2019



DMR REF NO: EC 30/5/1/3/2/10498 MP

Herewith I, Z. Louw	, received the pamphlets with regard to the Komani Quarry
(Pty) Ltd mining permit application that I v	will present to the Lesseyton Community as part of the initia
public participation process of the EIA appl	ication.

The intention of the pamphlets are to inform the Lesseyton residents of the mining permit application (EC 30/5/1/3/2/10498 MP) that was lodged with the Department of Mineral Resources, and invite them to register as interested and affected parties on the project should they be interested.

Signature

Datum

the goal isn't to live forever, it is to protect a planet that will

PROOF OF HAND DELIVERED DOCUMENTS TO MR ZB TONGA (LESSEYTON COMMUNITY LEADER) ON THE 13TH OF MARCH 2019



DMR REF NO: EC 30/5/1/3/2/10498 MP

(Pty) Ltd mining		will present to the Les	nphlets with regard to the Komani Quarry sseyton Community as part of the initia
30/5/1/3/2/1049	f the pamphlets are to infor 98 MP) that was lodged w rested and affected parties	vith the Department of	dents of the mining permit application (EC f Mineral Resources, and invite them to they be interested.

the goal isn't to live forever, it is to protect a planet that will

Greenmined Environmental (Pty) Ltd |Tel: 021 851 2673 | Fax: 086 546 0579

Unit M01, Office No 36, AECI Site, Baker Square, Paardevlel, De Beers Avenue, Somerset West, 7130

Postnet Suite 62, Private Bag x15, Somerset West, 7129

Directors: S Smit; R L Shedlock; C Weideman | Reg No: 2012/055565/07 | VAT No. 4040263032

PROOF OF HAND DELIVERED DOCUMENTS TO MR N NGANJANE (LESSEYTON COMMUNITY LEADER) ON THE 13TH OF MARCH 2019



DMR REF NO: EC 30/5/1/3/2/10498 MP

Herewith I,	, received the pamphlets with regard to the Komani Quarry
(Pty) Ltd mining permit application that I will	present to the Lesseyton Community as part of the initial
public participation process of the EIA applica	ition.
The intention of the name labels and the second	

The intention of the pamphlets are to inform the Lesseyton residents of the mining permit application (EC 30/5/1/3/2/10498 MP) that was lodged with the Department of Mineral Resources, and invite them to register as interested and affected parties on the project should they be interested.

N. Nganjaha Signature

18/03/2019

Datum

the goal isn't to live forever, it is to protect a planet that will

Greenmined Environmental (Pty) Ltd |Tel: 021 851 2673 | Fax: 086 546 0579

Unit M01, Office No 36, AECI Site, Baker Square, Paardevlei, De Beers Avenue, Somerset West, 7130

Postnet Suite 62, Private Bag x15, Somerset West, 7129

Directors: S Smit; R L Shedlock; C Weideman | Reg No: 2012/055565/07 | VAT No. 4040263032

PROOF OF HAND DELIVERED DOCUMENTS TO MR M MA-AWU (LESSEYTON COMMUNITY LEADER) ON THE 13TH OF MARCH 2019



DMR REF NO: EC 30/5/1/3/2/10498 MP

Herewith I, Malking, MA-AWU, received the pamphlets with regard to the Komani Quarry (Pty) Ltd mining permit application that I will present to the Lesseyton Community as part of the initial public participation process of the EIA application.

The intention of the pamphlets are to inform the Lesseyton residents of the mining permit application (EC 30/5/1/3/2/10498 MP) that was lodged with the Department of Mineral Resources, and invite them to register as interested and affected parties on the project should they be interested.

Signature

Datum

the goal isn't to live forever, it is to protect a planet that will

Greenmined Environmental (Pty) Ltd |Tel: 021 851 2673 | Fax: 086 546 0579
Unit M01, Office No 36, AECI Site, Baker Square, Paardeviel, De Beers Avenue, Somerset West, 7130
Postnet Suite 62, Private Bag x15, Somerset West, 7129
Directors: S Smit; R L Shedlock; C Weldsman | Reg No: 2012/055565/07 | VAT No. 4040263032

PROOF OF HAND DELIVERED DOCUMENTS TO MR N MATYEN (LESSEYTON COMMUNITY LEADER) ON THE 13TH OF MARCH 2019



DMR REF NO: EC 30/5/1/3/2/10498 MP

Herewith I, Moderate Mathem received the pamphlets with regard to the Komani Quarry (Pty) Ltd mining permit application that I will present to the Lesseyton Community as part of the initial public participation process of the EIA application.

The intention of the pamphlets are to inform the Lesseyton residents of the mining permit application (EC 30/5/1/3/2/10498 MP) that was lodged with the Department of Mineral Resources, and invite them to register as interested and affected parties on the project should they be interested.

the goal isn't to live forever, it is to protect a planet that will

Greenmined Environmental (Pty) Ltd [Tel: 021 B51 2673 | Fax: 086 545 0579 Unit M01, Office No 36, AECI Site, Baker Square, Paardeviel, De Beers Avenue, Somerset West, 7130 Postnot Suite 62, Private Bag x15, Somerset West, 7129 Directors: S Smit; R L Shedlock; C Weldeman | Reg No: 2012/055555/07 | VAT No. 4040253032

PROOF OF HAND DELIVERED DOCUMENTS TO MR T NATLANIN (LESSEYTON COMMUNITY LEADER) ON THE 13TH OF MARCH 2019



DMR REF NO: EC 30/5/1/3/2/10498 MP

Herewith I, Tavrsier Action received the pamphlets with regard to the Komani Quarry (Pty) Ltd mining permit application that I will present to the Lesseyton Community as part of the initial public participation process of the EIA application.

The intention of the pamphlets are to inform the Lesseyton residents of the mining permit application (EC 30/5/1/3/2/10498 MP) that was lodged with the Department of Mineral Resources, and invite them to register as interested and affected parties on the project should they be interested.

Signature

Datum

the goal isn't to live forever, it is to protect a planet that will

Greenmined Environmental (Pty) Ltd |Tel: 021 851 2573 | Fax: 086 546 0579

Unit M01, Office No 36, AECI Site, Baker Square, Paardevilei, De Beers Avenue, Somerset West, 7130

Postnet Suite 62, Private Beg x15, Somerset West, 7129

Directors: S Smit; R L Shedlock; C Weideman | Reg No: 2012/055565/07 | VAT No. 4040263032

PROOF OF HAND DELIVERED DOCUMENTS TO MR O ZIBAYA (LESSEYTON COMMUNITY LEADER) ON THE 13TH OF MARCH 2019



DMR REF NO: EC 30/5/1/3/2/10498 MP

Herewith I, Colon ZISA YA, received the pamphlets with regard to the Komani Quarry (Pty) Ltd mining permit application that I will present to the Lesseyton Community as part of the initial public participation process of the EIA application.

The intention of the pamphlets are to inform the Lesseyton residents of the mining permit application (EC 30/5/1/3/2/10498 MP) that was lodged with the Department of Mineral Resources, and invite them to register as interested and affected parties on the project should they be interested.

Signature

11-05-2019 Datum

the goal isn't to live forever, it is to protect a planet that will

Greenmined Environmental (Pty) Ltd |Tel: 021 851 2673 | Fax: 086 546 0579

Unit M01, Office No 36, AECI Site, Baker Square, Paardeviel, De Beers Avenue, Somerset West, 7130

Postnot Suite 62, Private Beg x15, Somerset West, 7129

Directors: S Smit; R L Shedlock; C Weldeman | Reg No: 2012/055565/07 | VAT No. 4040263032

PROOF OF HAND DELIVERED DOCUMENTS TO ME AMANDA CHRISTIN (LESSEYTON COMMUNITY LEADER) ON THE 13TH OF MARCH 2019



DMR REF NO: EC 30/5/1/3/2/10498 MP

Herewith I, AMANDA CHRISTIN, received the pamphlets with regard to the Komani Quarry (Pty) Ltd mining permit application that I will present to the Lesseyton Community as part of the initial public participation process of the EIA application.

The intention of the pamphlets are to inform the Lesseyton residents of the mining permit application (EC 30/5/1/3/2/10498 MP) that was lodged with the Department of Mineral Resources, and invite them to register as interested and affected parties on the project should they be interested.

Signature

16-54-55H

the goal isn't to live forever, it is to protect a planet that will

PROOF OF HAND DELIVERED DOCUMENTS TO MR XOLANI JOKA (LESSEYTON COMMUNITY LEADER) ON THE 13TH OF MARCH 2019



DMR REF NO: EC 30/5/1/3/2/10498 MP

Herewith I, XOLAN: JOKA, received the position of the position process of the EIA application.	pamphlets with regard to the Komani Quarry Lesseyton Community as part of the initial
--	--

The intention of the pamphlets are to inform the Lesseyton residents of the mining permit application (EC 30/5/1/3/2/10498 MP) that was lodged with the Department of Mineral Resources, and invite them to register as interested and affected parties on the project should they be interested.

Signature

N - 4

the goal isn't to live forever, it is to protect a planet that will

PROOF OF HAND DELIVERED DOCUMENTS TO MR ZOLANI ZIBAYA (LESSEYTON COMMUNITY LEADER) ON THE 13TH OF MARCH 2019



DMR REF NO: EC 30/5/1/3/2/10498 MP

Herewith I, ZOIAN: ZIBAYA, received the pamphlets with regard to the Komani Quarry (Pty) Ltd mining permit application that I will present to the Lesseyton Community as part of the initial public participation process of the EIA application.

The intention of the pamphlets are to inform the Lesseyton residents of the mining permit application (EC 30/5/1/3/2/10498 MP) that was lodged with the Department of Mineral Resources, and invite them to register as interested and affected parties on the project should they be interested.

Signature

Datum

the goal isn't to live forever, it is to protect a planet that will

Greenmined Environmental (Pty) Ltd |Tel: 021 851 2673 | Fax: 086 546 0579
Unit M01, Office No 36, AECI Site, Baker Square, Paardev lei, De Beers Avenue, Somerset West, 7130
Postnet Suite 52, Private Bag x15, Somerset West, 7129
Directors: S Smit; R L Shedlock: C Weldeman | Reg No: 2012/055565/07 | VAT No. 4040253032

PROOF OF HAND DELIVERED DOCUMENTS TO MR KHOLEKA MBALULA (LESSEYTON COMMUNITY LEADER) ON THE 16TH OF APRIL 2019



DMR REF NO: EC 30/5/1/3/2/10498 MP

Herewith I, KHOLEKA MRALULA received the pamphlets with regard to the Komani Quarry (Pty) Ltd mining permit application that I will present to the Lesseyton Community as part of the Initial public participation process of the EIA application.

The intention of the pamphlets are to inform the Lesseyton residents of the mining permit application (EC 30/5/1/3/2/10498 MP) that was lodged with the Department of Mineral Resources, and invite them to register as interested and affected parties on the project should they be interested.

Signature

16-04-2019

Datum

the goal isn't to live forever, it is to protect a planet that will

Greenmined Environmental (Pty) Ltd [Tel: 021 851 2673 | Fax: 086 646 0579
Unit M01, Office No 36, AECI Site, Baker Square, Paardeviel, De Beers Avenue, Somerset West, 7130
Postnet Suite 62, Private Bag x15, Somerset West, 7129
Directors: S Smit; R L Shedlock; C Weldeman | Reg No: 2012/05556507 | VAT No. 4040263032

PROOF OF HAND DELIVERED DOCUMENTS TO MR ALEX MBALULA (LESSEYTON COMMUNITY LEADER) ON THE 16TH OF APRIL 2019



DMR REF NO: EC 30/5/1/3/2/10498 MP

Herewith I, ALEX NRALULA received the pamphlets with regard to the Komani Quarry (Pty) Ltd mining permit application that I will present to the Lesseyton Community as part of the initial public participation process of the EIA application.

The intention of the pamphlets are to inform the Lesseyton residents of the mining permit application (EC 30/5/1/3/2/10498 MP) that was lodged with the Department of Mineral Resources, and invite them to register as interested and affected parties on the project should they be interested.

Signature

16-04-2019

Datum

the goal isn't to live forever, it is to protect a planet that will

Greenmined Environmental (Pty) Ltd [Tel: 021 851 2673 | Fex: 086 545 0579
Unit M01, Office No 35, AECI Site, Baker Square, Paardeviel, De Beers Avenue, Somerset West, 7130
Postnet Suite 62, Private Bag x15, Somerset West, 7129
Directors: S Smit; R L Shedlock; C Weldeman | Reg No : 2012/055565/07 | VAT No. 4040263032

PROOF OF HAND DELIVERED DOCUMENTS TO MR FEZILE NGONYAMA (LESSEYTON COMMUNITY LEADER) ON THE 16TH OF APRIL 2019



DMR REF NO: EC 30/5/1/3/2/10498 MP

NGON AMA received the pamphlets with regard to the Komani Quarry (Pty) Ltd mining permit application that I will present to the Lesseyton Community as part of the initial public participation process of the EIA application.

The intention of the pamphlets are to inform the Lesseyton residents of the mining permit application (EC 30/5/1/3/2/10498 MP) that was lodged with the Department of Mineral Resources, and invite them to register as interested and affected parties on the project should they be interested.

Datum

the goal isn't to live forever, it is to protect a planet that will

Greenmined Environmental (Pty) Ltd [Tel: 021 851 2673 | Fax: 086 545 0579 Unit M01, Office No 36, AECI Site, Baker Square, Paardeviel, De Beers Avenue, Somerset West, 7130 Postnet Suite 62, Private Bag x15, Somerset West, 7129 Directors: \$ Smil; R L Shedlock; C Weldsman | Reg No: 2012/05565/07 | VAT No. 4040263032

PROOF OF HAND DELIVERED DOCUMENTS TO ME THULANI BONGANI (LESSEYTON COMMUNITY LEADER) ON THE 16TH OF APRIL 2019



DMR REF NO: EC 30/5/1/3/2/10498 MP

. 0 ,
terewith I, THULAN: BONGAN, received the pamphlets with regard to the Komani Quarry
terewith I,
Pty) Ltd mining permit application that I will present to the Lesseyton Community as part of the initial
public participation process of the EIA application.

The intention of the pamphiets are to inform the Lesseyton residents of the mining permit application (EC 30/5/1/3/2/10498 MP) that was lodged with the Department of Mineral Resources, and Invite them to register as interested and affected parties on the project should they be interested.

Datum

Signature

the goal isn't to live forever, it is to protect a planet that will

Greenmined Environmental (Ptyl) Ltd |Tel: 021 851 2673 | Fax: 086 546 0579 Unit M01, Office No 36, AECI Sits, Baker Square, Paardeviel, De Beers Avenus, Somerset West, 7130 Postnet Suite 62, Private Bag x15, Somerset West, 7129 Directors: \$ Smit; R L Shedlock; C Weldeman | Reg No: 2012/055555/07 | VAT No. 4040283032

PROOF OF HAND DELIVERED DOCUMENTS TO ME LINDA BULLER (LESSEYTON **COMMUNITY LEADER) ON THE 16TH OF APRIL 2019**



DMR REF NO: EC 30/5/1/3/2/10498 MP

received the pamphlets with regard to the Komani Quarry (Pty) Ltd mining permit application that I will present to the Lesseyton Community as part of the initial public participation process of the EIA application.

The intention of the pamphlets are to inform the Lesseyton residents of the mining permit application (EC 30/5/1/3/2/10498 MP) that was lodged with the Department of Mineral Resources, and invite them to register as interested and affected parties on the project should they be interested.

Signature

Datum

the goal isn't to live forever, it is to protect a planet that will

Greenmined Environmental (Pty) Ltd |Tel: 0:21 851 2673 | Fax: 086 546 0579 Unit M01, Office No 16, AECI Site, Baker Square, Paardeviel, De Beers Avenue, Someraet West, 7130 Postnet Suite 62, Private Bag x15, Somerset West, 7129 Directors: 5 Smilt; R L Shedlock; C Weldeman | Reg No: 2012/055555/07 | VAT No. 4040263032

PROOF OF HAND DELIVERED DOCUMENTS TO ME MONICA JOKA (LESSEYTON COMMUNITY LEADER) ON THE 16TH OF APRIL 2019



DMR REF NO: EC 30/5/1/3/2/10498 MP

Herewith I, MONICA J.	oKA received the	pamphlets with regard to the Komani Quarry
(Pty) Ltd mining permit applica public participation process of t	tion that I will present to the	Lesseyton Community as part of the initial
The intention of the nameblate	ton to Tofo on the L	91.39 BBS 3.30

The intention of the pamphiets are to inform the Lesseyton residents of the mining permit application (EC 30/5/1/3/2/10498 MP) that was lodged with the Department of Mineral Resources, and invite them to register as interested and affected parties on the project should they be interested.

Signature

the goal isn't to live forever, it is to protect a planet that will

Greenmined Environmental (Pty) Ltd [Tel: 021 B51 2573 | Fax: 086 545 0579 Unit M01, Office No 36, AECI Site, Baker Square, Paardeviel, De Beers Avenue, Somerset West, 7130 Postnet Suite 62, Private Bag x15, Somerset West, 7129 Directors: S Smit; R L Shedlock; C Waldeman | Reg No: 2012/055565/87 | VAT No. 4040283032

CORRESPONDENCE WITH CIVIL AND GENERAL ON THE 11TH OF MARCH 2019



COMMENTS RECEIVED FROM MR MCEWAN (CIVIL AND GENERAL CC) ON 11TH APRIL 2019

CIVIL AND GENERAL

CONTRACTORS CC

TEL: 045-857 8800 FAX: 045-857 8830 E-mail: civgen@glenside.co.za REG NO. 1987/017463/23 VAT.NO. 4290112350 P.O. BOX 286 QUEENSTOWN 5320

10 April 2019

Greenmined Environmental Suite 62 Private Bag X15 SOMERSET WEST 7129

ATTENTION: MARLENE LINGEFELDER

PER EMAIL: admin@greenmined.co.za

Dear Madam

RE: COMMENTS - NOTICE OF APPLICATIONS IN TERMS OF SECTION 27 OF THE MINERALS AND PETROLEUM RESOURCES DEVELOPMENT ACT, 2002 (ACT NO 28 OF 2002) AND THE NATIONAL ENVIRONMENTAL MANAGEMENT ACT, 1998 (ACT NO 107 OF 1998 NEMA) AS WELL AS THE ENVIRONMENTAL IMPACT ASSESSMENT REGULATIONS OF 2014 (AS AMENDED BY GNR 326 EFFECTIVE 7 APRIL 2017) (KOMANI QUARRY (PTY)LTD MINING PERMIT APPLICATION FOR A PORTION OF THE FARM LESSEYTON NO.81)

We refer to the correspondence received on 11 March 2019 regarding the above mentioned mining permit application. We advise that we do not have any objections to the application.

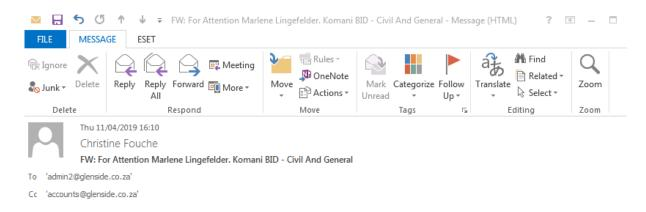
Comments

Regarding comments on the application we advise as follows:

- Due to the proximity of the mining area to our offices all blasting should be done according to the limits of the USBM standards. This will limit the effects of the blasting on our office structures.
- A vibro recorder to be used to record all blasts.
- · We must be notified in advance of any blasting to take place.

I.G McEWAN

RESPONSE TO MR MCEWAN ON 11TH APRIL 2019



Dear Mr and Mrs McEwan

Greenmined herewith acknowledge receipt of and thank you for the comments submitted with regard to the mining permit application on the farm Lesseyton 81, submitted by Komani Quarry (Pty) Ltd.

We have registered you as interested and affected parties and will hence forth keep you posted on the progress of the application as well as provide you with the opportunity to comment on the environmental impact assessment documents.

Your comments were incorporated into the draft basic assessment report that will shortly be distributed for comments.

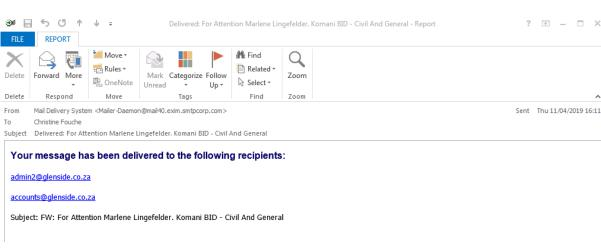
We trust you find this in order. Please do not hesitate to contact me in the event of any uncertainties.

Kind Regards/Vriendelike Groete

Ms Christine Fouche

Senior Environmental Consultant





CORRESPONDENCE WITH MRS YVETTE EDWARDS FROM ADANJA 174 ON THE 14TH OF MARCH 2019

DEPARTMENTAL REFERENCE NO: EC 30/5/1/3/2/10498 MP



Applicant: Komani Quarry (Pty) Ltd P.O. Box 13057 Arboretum Bloemfontein 9305 Tel: 051 433 2964/5 Pax: 086 661 4441

Email: hein@raumix.co.za

BACKGROUND INFORMATION DOCUMENT

14 March 2019

Attention; Mrs Yvette Edwards

Dear madam

RE: NOTICE OF APPLICATION IN TERMS OF SECTION 27 OF THE MINERALS AND PETROLEUM RESOURCES DEVELOPMENT ACT, 2002 (ACT NO 28 OF 2002) AND THE NATIONAL ENVIRONMENTAL MANAGEMENT ACT, 1998 (ACT 107 OF 1998 NEMA) AS WELL AS THE ENVIRONMENTAL IMPACT ASSESSMENT REGULATIONS, 2014 (AS AMENDED 2017).

BACKGROUND INFORMATION

Queenstown Quarry is situated within the Chris Hani District Municipality and the Enoch Mglima Local Municipality. The quarry is located 6 km to the west of Queenstown, adjacent to the N6 national route on a portion of the farm Lesseyton No. 81. The existing quarry has been a constant source of dolerite- and quartzite aggregate since 1970, and is currently operated by Queenstown Quarry (Pty) Ltd. Mining at the existing quarry is performed through open cast mining methods, with the loosened material processed at the crushing and screening plants, from where the various sized aggregates are stockpiled until sold and removed from site.

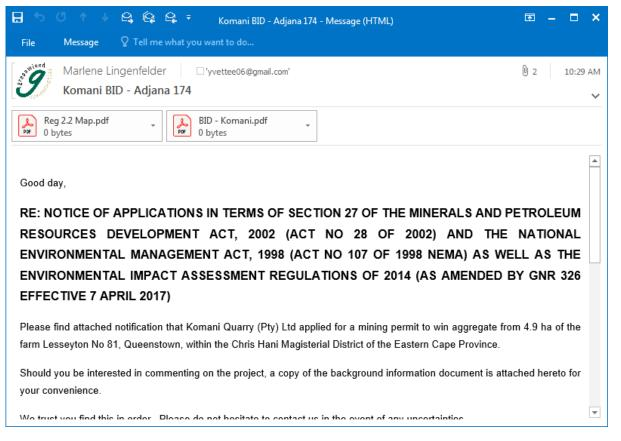
Komani Quarry (Pty) Ltd (hereinafter referred to as "the Applicant") applied for a mine permit to expand the existing dolerite quarry at Queenstown Quarry. The Applicant entered into a mining and offtake agreement with Raumix Aggregates (Pty) Ltd to win dolerite through opencast mining methods from the mining permit footprint area. In light of the said agreement, the Applicant appointed Raumix Aggregates (Pty) Ltd as the entity responsible for the financial and technical aspects of the proposed project, which will include, but not be limited to, the use of the existing equipment, infrastructure, labour force, and services at Queenstown Quarry.

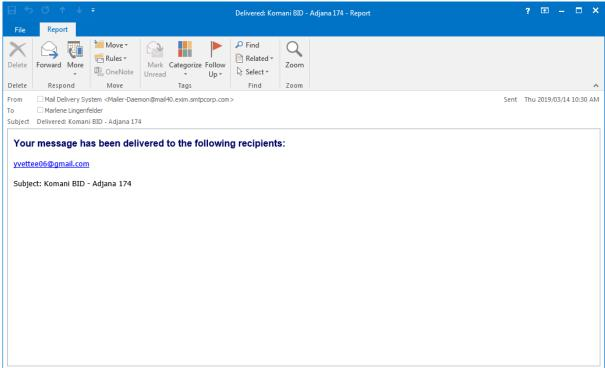
SITE DESCRIPTION

As mentioned the proposed application area will entail the extension of the existing dolerite quarry at Queenstown Quarry, ±6 km west of Queenstown adjacent to the N6. The extent of the proposed mining footprint is 4.9 ha, and the GPS coordinates of the area applied for are as listed below.

the goal isn't to live forever, it is to protect a planet that will

Greenmined Environmental (Pty) Ltd (Tel: 021 861 2873 | Fax: 088 648 0679
Unit M01, Office No 38, AECI Site, Baker Square, Paardevlei, De Beers Avenue, Somerset West, 7180
Postnet Suite 62, Private Bag x16, Somerset West, 7129
Directors: 8 Smit; R L Shedlook; C Weideman | Reg No: 2012/066686/07 | VAT No. 4040268032





CORRESPONDENCE WITH MR GREYVENSTEIN FROM DOORNHOEK 177 ON THE 14^{TH} OF MARCH 2019

DEPARTMENTAL REFERENCE NO: EC 30/5/1/3/2/10498 MP



Applicant: Komani Quarry (Pty) Ltd P.O. Box 13057 Arboretum Bloemfontein 9305 Tel: 051 433 2964/5 Fax: 086 661 4441

Email: hein@raumix.co.za

BACKGROUND INFORMATION DOCUMENT

14 March 2019

Doomhoek Plaas 177 Posbus 419 Queenstown 5320

Attention: Mr Greyvenstein

Dear sir

RE: NOTICE OF APPLICATION IN TERMS OF SECTION 27 OF THE MINERALS AND PETROLEUM RESOURCES DEVELOPMENT ACT, 2002 (ACT NO 28 OF 2002) AND THE NATIONAL ENVIRONMENTAL MANAGEMENT ACT, 1998 (ACT 107 OF 1998 NEMA) AS WELL AS THE ENVIRONMENTAL IMPACT ASSESSMENT REGULATIONS, 2014 (AS AMENDED 2017).

BACKGROUND INFORMATION


Queenstown Quarry is situated within the Chris Hani District Municipality and the Enoch Mglima Local Municipality. The quarry is located 6 km to the west of Queenstown, adjacent to the N6 national route on a portion of the farm Lesseyton No. 81. The existing quarry has been a constant source of dolerite- and quartzite aggregate since 1970, and is currently operated by Queenstown Quarry (Pty) Ltd. Mining at the existing quarry is performed through open cast mining methods, with the loosened material processed at the crushing and screening plants, from where the various sized aggregates are stockpiled until sold and removed from site.

Komani Quarry (Pty) Ltd (hereinafter referred to as "the Applicant") applied for a mine permit to expand the existing dolerite quarry at Queenstown Quarry. The Applicant entered into a mining and offtake agreement with Raumix Aggregates (Pty) Ltd to win dolerite through opencast mining methods from the mining permit footprint area. In light of the said agreement, the Applicant appointed Raumix Aggregates (Pty) Ltd as the entity responsible for the financial and technical aspects of the proposed project, which will include, but not be limited to, the use of the existing equipment, infrastructure, labour force, and services at Queenstown Quarry.

the goal isn't to live forever, it is to protect a planet that will

Greenmined Environmental (Pty) Ltd [Tel: 021 861 2873 | Fax: 088 648 0679
Unit M01, Office No 38, AECI Site, Baker Square, Paardevlei, De Beers Avenue, Somerset West, 7180
Postnet Suite 62, Private Bag x16, Somerset West, 7128
Directors: 3 Smit; R L Shedlook; C Weideman | Reg No: 2012/066686/07 | VAT No. 4040288032

PROOF OF POST SEND TO MR GREYVENSTEIN FROM DOORNHOEK 177 ON THE 14TH OF **MARCH 2019**



CUSTOMER COPY SHOW

Page.

1 of 1

CORRESPONDENCE WITH MR LOURENS MOORCROFT ON THE 25TH OF MARCH 2019





Applicant: Komani Quarry (Pty) Ltd P.O. Box 13057 Arboretum Bloemfontein 9305 Tel: 051 433 2964/5 Fax: 086 661 4441

Email: hein@raumix.co.za

BACKGROUND INFORMATION DOCUMENT

25 March 2019

Attention: Mr Moorcroft

RE: NOTICE OF APPLICATION IN TERMS OF SECTION 27 OF THE MINERALS AND PETROLEUM RESOURCES DEVELOPMENT ACT, 2002 (ACT NO 28 OF 2002) AND THE NATIONAL ENVIRONMENTAL MANAGEMENT ACT, 1998 (ACT 107 OF 1998 NEMA) AS WELL AS THE ENVIRONMENTAL IMPACT ASSESSMENT REGULATIONS, 2014 (AS AMENDED 2017).

BACKGROUND INFORMATION

Queenstown Quarry is situated within the Chris Hani District Municipality and the Enoch Mgijima Local Municipality. The quarry is located 6 km to the west of Queenstown, adjacent to the N6 national route on a portion of the farm Lesseyton No. 81. The existing quarry has been a constant source of dolerite- and quartzite aggregate since 1970, and is currently operated by Queenstown Quarry (Pty) Ltd. Mining at the existing quarry is performed through open cast mining methods, with the loosened material processed at the crushing and screening plants, from where the various sized aggregates are stockpiled until sold and removed from site.

Komani Quarry (Pty) Ltd (hereinafter referred to as "the Applicant") applied for a mine permit to expand the existing dolerite quarry at Queenstown Quarry. The Applicant entered into a mining and offtake agreement with Raumix Aggregates (Pty) Ltd to win dolerite through opencast mining methods from the mining permit footprint area. In light of the said agreement, the Applicant appointed Raumix Aggregates (Pty) Ltd as the entity responsible for the financial and technical aspects of the proposed project, which will include, but not be limited to, the use of the existing equipment, infrastructure, labour force, and services at Queenstown Quarry.

SITE DESCRIPTION

As mentioned the proposed application area will entail the extension of the existing dolerite quarry at Queenstown Quarry, ±6 km west of Queenstown adjacent to the N6. The extent of the proposed mining footprint is 4.9 ha, and the GPS coordinates of the area applied for are as listed below.

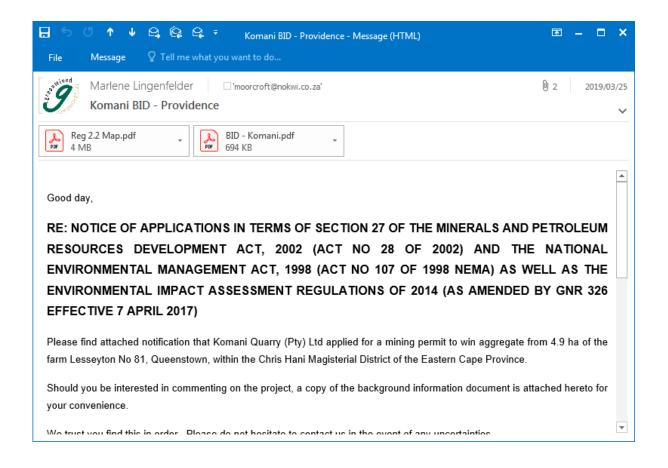
the goal isn't to live forever, it is to protect a planet that will

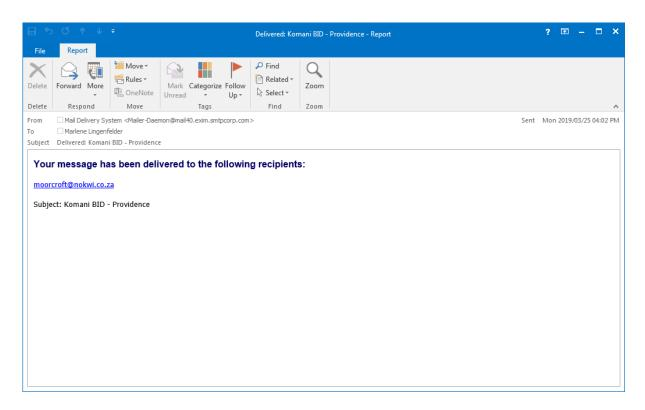
Greenmined Environmental (Pty) Ltd |Tel: 021 851 2673 | Fax: 086 546 0579

Unit M01, Office No 36, AECI Site, Baker Square, Paardevlei, De Beers Avenue, Somerset West, 7130

Postnet Suite 62, Private Bag x15, Somerset West, 7129

Directors: S Smit; R L Shedlock; C Weideman | Reg No: 2012/055565/07 | VAT No. 4040263032





CORRESPONDENCE WITH MR TOBIE VISSER ON THE 26TH OF MARCH 2019

DEPARTMENTAL REFERENCE NO: EC 30/5/1/3/2/10498 MP



Applicant: Komani Quarry (Pty) Ltd P.O. Box 13057 Arboretum Bloemfontein 9305 Tel: 051 433 2964/5 Fax: 086 661 4441

Email: hein@raumix.co.za

BACKGROUND INFORMATION DOCUMENT

26 March 2019

Attention: Mr Toble Visser

Dear sin

RE: NOTICE OF APPLICATION IN TERMS OF SECTION 27 OF THE MINERALS AND PETROLEUM RESOURCES DEVELOPMENT ACT, 2002 (ACT NO 28 OF 2002) AND THE NATIONAL ENVIRONMENTAL MANAGEMENT ACT, 1998 (ACT 107 OF 1998 NEMA) AS WELL AS THE ENVIRONMENTAL IMPACT ASSESSMENT REGULATIONS, 2014 (AS AMENDED 2017).

BACKGROUND INFORMATION

Queenstown Quarry is situated within the Chris Hani District Municipality and the Enoch Mgijima Local Municipality. The quarry is located 6 km to the west of Queenstown, adjacent to the N6 national route on a portion of the farm Lesseyton No. 81. The existing quarry has been a constant source of dolerite- and quartzite aggregate since 1970, and is currently operated by Queenstown Quarry (Pty) Ltd. Mining at the existing quarry is performed through open cast mining methods, with the loosened material processed at the crushing and screening plants, from where the various sized aggregates are stockpiled until sold and removed from site.

Komani Quarry (Pty) Ltd (hereinafter referred to as "the Applicant") applied for a mine permit to expand the existing dolerite quarry at Queenstown Quarry. The Applicant entered into a mining and offtake agreement with Raumix Aggregates (Pty) Ltd to win dolerite through opencast mining methods from the mining permit footprint area. In light of the said agreement, the Applicant appointed Raumix Aggregates (Pty) Ltd as the entity responsible for the financial and technical aspects of the proposed project, which will include, but not be limited to, the use of the existing equipment, infrastructure, labour force, and services at Queenstown Quarry.

SITE DESCRIPTION

As mentioned the proposed application area will entail the extension of the existing dolerite quarry at Queenstown Quarry, ±6 km west of Queenstown adjacent to the N6. The extent of the proposed mining footprint is 4.9 ha, and the GPS coordinates of the area applied for are as listed below.

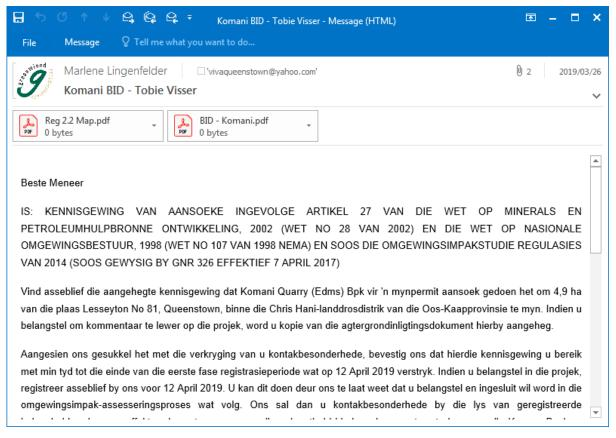
the goal isn't to live forever, it is to protect a planet that will

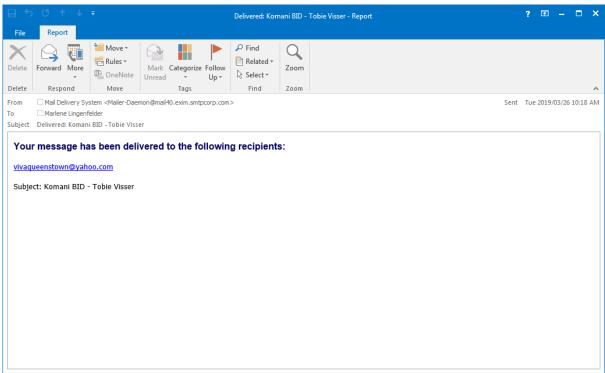
Greenmined Environmental (Pty) Ltd |Tel: 021 851 2673 | Fax: 086 546 0579

Unit M01, Office No 36, AECI Site, Baker Square, Paardevlei, De Beers Avenue, Somerset West, 7130


Postnet Suite 62, Private Bag x15, Somerset West, 7129

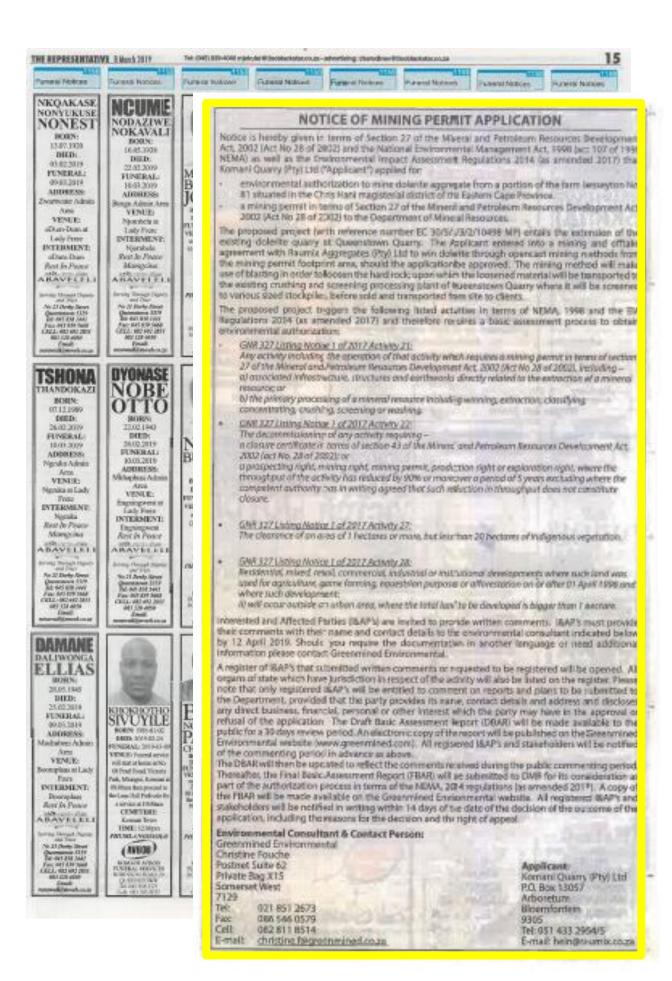
Directors: S Smit; R L Shedlock; C Weideman | Reg No: 2012/055565/07 | VAT No. 4040263032





ADVERTISEMENT PLACED IN THE REP ON THE 8TH OF MARCH 2019





NOTICE OF MINING PERMIT APPLICATION.

Notice is hereby given in terms of Section 27 of the Miseral and Petroleom Resources Bevelopment Act, 2002 (Act No 28 of 2002) and the National Environmental Management Act, 9998 (act 107 of 1998 NEMA) as well as the Districtmental Impact Assessment Regulations 2014 (as amended 2017) that Komani Quarry (Ptyl 136 ("Applicant") applied for:

- environmental authorization to mine dolarite aggregate from a portion of the farm lequeyton No.
 81 situated in the Chris Hani magisterial district of the Eastern Cape Provisce.
- a mining permit in terms of Section 27 of the Mineral and Petroleum Resources Development Act. 2002 (Act No 26 of 2002) to the Oppartment of Mineral Resources.

The proposed project (with reference number EC 36/5/J/3/2/10/38 MP) critals the extension of the existing deletite quarry at Quarristown Quarry. The Applicant entered into a mining and offialle agreement with Raumix Aggregates (Pty). List to win deletite through openicant mining niethods from the mining permit footprint area, should the application be approved. The mining method will make use of blacking in order tollocosen the hard rock upon whim the loosened material will be transported to the existing crushing and screening processing plant of true ensures Quarry where it will be screened to various specific tockpile, before sold and transported from site to clients.

The prodoced project triggers the following listed actuities in terms of NEMA, 1996 and the EIA Regulations 2014 (as amended 2017) and therefore receives a basic assessment process to obtain environmental authorization:

- GNR 327 Litting Notice 1 of 2017 Activity 21:
 - Any activity including the operation of that activity which requires a mining permit in terms of section 27 of the Ministral and Petroleum Resources Development Act, 2002 (Act No 28 of 2002), including a) associated infrastructure, structures and earthweaks directly related to the extraction of a mineral resource or
 - b) the printing processing of a natural resource including winning, extraction, classifying concentrating, croshing, screening or washing.
- GNE 327 Litting Notice 1 of 2017 Activity 22 The decermissioning of any activity requiring
 - in classive conditions in parties of section 43 of the Minute and Petroleum Resources Development Act. 2002 (act No. 28 of 2002); or
 - a prospecting right, making right, mining permit, production right or exploration right, where the throughput of the activity has reduced by 90% or manager a period of 5 years excluding where the comprehent authority bas in writing agreed that such refuction in throughput does not constitute closure.
- GNR 127 Listing Matter Lot 2017 Activity 27:
 The clearance of an area of 1 fectors or more, but intrinan 20 fectors of indigenous vegetation.
- SNR 327 Listing Novice Lof 2017 Activity 28:
 - Residential, mixed, result, commercial, industrial or multivarial developments where such land was used for agriculture, game farming, equestrian purpose or afforestation on or after 01 April 1996 and where such development:
 - A) well occur outside an artion area, where the lotal law to be developed is bigger than I exchang.

interested and Affected Parties (&AP's) are invited to provide written comments. (&AP's must provide their comments with their name and contact details to the environmental consultant indicated below by 12 April 2019. Should you require the documentation in another language or need additional information please contact Greenminod Environmental.

A register of ISAP's that submitted written comments or requested to be registered will be opened. All organs of state which have jurisdiction in respect of the admitty will also be listed on the register. Please note that only registered at AP's will be entitled to comment on reports and plans to be submitted to the Department, provided that the party provides its name, contact details and address and discloses any direct business, financial, personal or other interest which the party may have in the approval or refusal of the application. The Draft Basic Assessment lepton (DBAR) will be made available to the public for a 10 days review period. An electronic copy of the report will be published on the Sevenmined Environmental website (www.greenmined.com). All registered ISAP's and statisholders will be notified of the commenting period in advance as above.

The DBAR will then be updated to reflect the comments releved during the public commenting period. Thereafter, the Final Besic Assessment Report (FBAR) will be submitted to CIVIS for its consideration as part of the authorization process in terms of the NDWA, 2024 regulations (as amended 2017). A copy of the FBAR will be made available on the Greenmined Environmental website. All registered StAP's and Statcholders will be notified in writing within 14 days of the date of the decision of the our some of the application, including the masons for the decision and the right of appeal.

Environmental Consultant & Contact Person:

Greenmined Environmental

Christine Fouche Postnet Suite 62 Private Bag X15 Somerset West 7129

Tel: 021 851 2673 Fax: 086 546 0579 Cell: 082 811 8514

E-mail: christine f@greenmined.co.zn

Applicant
Komani Quany (Pty) Ltd
P.O. Box 13057
Arboretum
Bloemfortein
9305
Tel: 051 433 2954/5

E-mail: hein@reumix.co.za

PROOF OF FNGLISH ON SITE NOTICE

NOTICE OF MINING PERMIT APPLICATION

Notice is hereby given in terms of Section 27 of the Mineral and Petroleum Resources Development Act, 2002 (Act No 28 of 2002) and the National Environmental Management Act, 1998 (act 107 of 1998 NEMA) as well as the Environmental Impact Assessment Regulations 2014 (as amended 2017) that Komani Quarry (Pty) Ltd ("Applicant") applied for:

- environmental authorization to mine dolerite aggregate from a portion of the farm Lesseyton No. 81 situated in the Chris Hani
 magisterial district of the Eastern Cape Province.
- a mining permit in terms of Section 27 of the Mineral and Petroleum Resources Development Act, 2002 (Act No 28 of 2002) to the Department of Mineral Resources.

The proposed project (with reference number EC 30/5/1/3/2/10498 MP) entails the extension of the existing dolerite quarry at Queenstown Quarry. The Applicant entered into a mining and offiake agreement with Raumix Aggregates (Pty) Ltd to win dolerite through opencast mining methods from the mining permit footprint area, should the application be approved. The mining method will make use of blasting in order to loosen the hard rock; upon which the loosened material will be transported to the existing crushing and screening processing plant of Queenstown Quarry where it will be screened to various sized stockpiles, before sold and transported from site to clients.

The proposed project triggers the following listed activities in terms of NEMA, 1998 and the EIA Regulations 2014 (as amended 2017) and therefore requires a basic assessment process to obtain environmental authorization:

GNR 327 Listing Notice 1 of 2017 Activity 21:

Any activity including the operation of that activity which requires a mining permit in terms of section 27 of the Mineral and Petroleum Resources Development Act, 2002 (Act No 25 of 2002), including –

- a) associated infrastructure, structures and earthworks, directly related to the extraction of a mineral resource; or
- b) the primary processing of a mineral resource including winning, extraction, classifying, concentrating, crushing, screening or washing.

GNR 327 Listing Notice 1 of 2017 Activity 22:

The decommissioning of any activity requiring -

- a closure certificate in terms of section 43 of the Mineral and Petroleum Resources Development Act, 2002 (act No. 25 of 2002); or
- a prospecting right, mining right, mining permit, production right or exploration right, where the throughput of the activity has
 reduced by 90% or more over a period of 5 years excluding where the competent authority has in writing agreed that such
 reduction in throughout does not constitute closure.

GNR 327 Listing Notice 1 of 2017 Activity 27:

The clearance of an area of 1 hectares or more, but less than 20 hectares of indigenous vegetation.

GNR: 327 Listing Notice 1 of 2017 Activity 28:

Residential, mixed, retail, commercial, industrial or institutional developments where such land was used for agriculture, game farming, equestrian purposes or afforestation on or after 01 April 1995 and where such development:

II) will occur outside an urban area, where the total land to be developed is bigger than 1 hectare.

Interested and Affected Parties (I&AP's) are invited to provide written comments. I&AP's must provide their comments with their name and contact details to the environmental consultant indicated below by 12 April 2019. Should you require the documentation in another language or need additional information please contact Greenmined Environmental.

A register of I&AP's that submitted written comments or requested to be registered will be opened. All organs of state having jurisdiction in respect of the activity will also be listed on the register. Please note that only registered I&AP's will be entitled to comment on reports and plans to be submitted to the Department, provided that the party provides its name, contact details and address and discloses any direct business, financial, personal or other interest which the party may have in the approval or refusal of the application. The registered I&AP's will, in writing, within 14 days of the date of the decision be notified of the outcome of the application including the reasons for the decision and the right to appeal.

The contact consultant is Greenmined Environmental, Suite 62, Private Bag X15, Somerset West, 7129 or contact Christine Fouche at (082) 811 8514 or Tel (021) 851 2673, (Fax) (086) 546 0579, (email) christine.f@greenmined.co.za.

Applicant:

Komani Quarry (Pty) Ltd P.O. Box 13057 Arboreturm Bioemfontein 9305 Tel: 051 433 2964/5

E-mail: hein@raumix.co.za



PROOF OF XHOSA ON SITE NOTICE

ISAZISO SESICELO SEMVUME YOMGODI

Isaziso siduliselwa ngokuvumelana neCandelo 27 loMthetho Wophuhliso Wezimbiwa NeOil, 2002 (Umthetho No 28 ka-2002) kunye noMthetho Wesizwe Wokulawula izinto Ezisingqongileyo, 1998 (umthetho 107 ka-1998 NEMA) kuquka neMthetho Echanaba Uhiolisiso Lwezinto Ezisingqongileyo 2014 (njengoba ilungiswe ngo-2017) HKomani Quarry(Pty) Ltd ("Ofak" isicelo") Ifaka isicelo ukuze:

- Ifumane isigunyaziso sezinto ezisinggongileyo ukuze yenze umgodi wamatye abanzi kwinxalenye yefama yase-Lesseyton No.
 81 ekho kwisithili somantyi i-Chris Hani wePhondo laseMouma Koloni.
- Ifumane Isigunyaziso sezinto ezisingongileyo somgodi ngokuvumelana neCandelo 27 loMthetho Wophuhliso Wezimbiwa.
 NeOli. 2002 (Umthetho No 28 ka-2002) kwiSebe Lezimbiwa.

Le projekthi ecetywayo (enenombolo yembekiselo ethi EC 30/5/1/3/2/10498 MP) iquiethe ukongezelelwa kwekwari ekhoyo ebanzi kwiKwari yaseKomani. Ofaki isicelo ungene waza wathatha isivumelwano kunye ne-Raumix Aggregates (Pty) Ltd ukuze baphumelele kwindlela ezivulekileyo zomgodi semvume yomgodi kule ndawo, ukuba eso sicelo sinokugunyaziswa. Iindlela zomgodi ziza kusebenzisa ukuqhushumbisa ukuze kususwe amatye aqinileyo; ezo zinto ezisusiweyo ziza kuthuthelwa kwindawo etyumzayo nokuhiolwa kwenkqubo yendawo yeKwari eseKomani, nalapho ziza kuhiolisiswa ukuze zibe zimfumba ezincinane ezibekiweyo, noaghambi kokuthengiswa zize zithuthelwe kwiziza zabathengi.

Le projekthi ecetywayo ichukumisa olu ludwe iwemisebenzi ngokuvumela ne-NEMA, 1998 neMithetho ye-EIA 2014 (njengoba ilungiswe ngo-2017) yaye emva koko iza kufuna inkqubo yohiolisiso esisiseko ukuze kufunyanwe isigunyaziso sezinto ezisinggonolievo:

I-GNR 327 Uluhlu Lwesaziso 1 sika-2017 Umsebenzi 21;

Nawuphi na umsebenzi oguka Indiela yokusebenza kwawo, nto leyo efuna imvume yomgodi ngokuvumelana necandelo 27 IoMthetho Woohuhiiso Wezimbiwa NeOli. 2002 (Umthetho No 25 ka-2002). kuguka --

- a) Izibonelelo ezinxulumeneyo, Izintiu nokusetyenzwa komhlaba, zinxulumene nggo nokuthathwa kwezimbiwa; okanye
- b) Injongo yenkgubo yezimbiwa iguka ukukholisa ukuthatha, ukucazulula, ukujolisa, ukutyumza, ukuthola okanye ukucoca.

I-GNR 327 Uluhlu Lwesaziso 1 sika-2017 Umsebenzi 22:

Ukurhoxiswa kwawo nawuphi na umsebenzi kufuna --

- Isatifikethi sokuvala ngokuvumelana necandelo 43 Somthetho Wophuhliso Wezimbiwa NeCii, 2002 (umthetho No. 26 ka-2002): okanve
- ilungelo lesithembiso, ilungelo lomgodi, ipemthi yomgodi, ilungelo lemveliso okanye ilungelo lokuhiolisisa, apho ukwenziwa komsebenzi kuye kwancipha ngeepesenti ezingama-90 okanye ezingaphezu kweminyaka emihlanu ezingaquki igunya elifanelekileyo eliye labhala ihuma ukuba oko kuncipha akuauki ukuvalwa.

I-GNR 327 Uluhlu Lwesaziso 1 sika-2017 Umsebenzi 27:

Ukucocwa kwendawo eyihektare enye okanye ngaphezulu, kodwa engaphanisi kwechektare ezingama-20 enezityalo zalapho.

I-GNR 327 Uluhlu Lwesaziso 1 sika-2017 Umsebenzi 28:

Ilindawo zokuhlala, ukudityaniswa, livenkile, ezorhwebo, amashishini okanye amaziko ophuhliso apho umhlaba usetyenziselwa ezolimo, ukufuywa kwezilwanyana, ukukhwelwa kwamahashe okanye ukutyalwa kwemithi emininzi okanye ngemva komhla woku-1 kuApril 1995 vave apho olo phuhliso:

II) luza kwenziwa ngaphandle kweedolophu, apho isimbuku somhlaba oza kuphuhiliswa umkhulu ngaphezu kwehektare enye.

Abantu Abanomda Nababandakanyekileyo (I&AP's) bamenywa ukuba badiulisele amagqabaza abo ngokubhalisa. H&AP imele idiulisele amagqabaza ayo negama iayo neenkcukacha zoqhagamshelwano kumcebisi wemvelo oboniswe ngezantsi ngomhia wesi-12 kuAprili 2019. Ukuba ungathanda ukufumana uxwebhu ngolunye ulwimi okanye ufuna inkcazelo engakumbi, nceda unxibelelane ne-Greenmined Environmental.


Ubhaliso lwe-I&AP oluthumele amagqabaza abhaliweyo okanye ecele ukubhaliswa iza kuvulwa. Onke amaziko karhulumente anegunya ngokunxulumene nomsebenzi, nawo aza kudweliswa kubhaliso. Nceda uphawule ukuba kuphela zi-I&AP ezibhalislieyo eziza kuvunyelwa ukuba zigqabaze kwilngxelo nakwilpiani eziza kuthunyelwa kwiSebe, logama nje lqela lichala igama lalo, linkcukacha zonxibelelwano neadresi lize lichaze naliphi na ishishini lalo, imali, abantu abasebenzayo okanye izinto lqela elinomdia kuzo ukuze kugunyaziswe okanye kukhatywe isicelo. II-I&AP ezibhalislieyo ziza kubhalelwa kwiintsuku ezil-14 zomhla esenziwe ngawo isigqibo zize zichazelwe nangemiphumo yesicelo, kuguka izizathu seso sigqibo nangelungelo lokubhena.

Ughagamshelwano lomcebisi yi-Greenmined Environmentai, Suite 62,Private Bag X15, Somerset West, 7129 okanye nighagamshele u-Christine Fouche kule nombolo ethi (082) 811 8514 okanye Tel (021) 8512673, (Feksi) (086) 546 0579, (Imeyillichristine Alborreenmined.co.za.

Ofak' Isloelo: Komani Quarry(Pty) Ltd P.O. Box 13057 Arboreturm

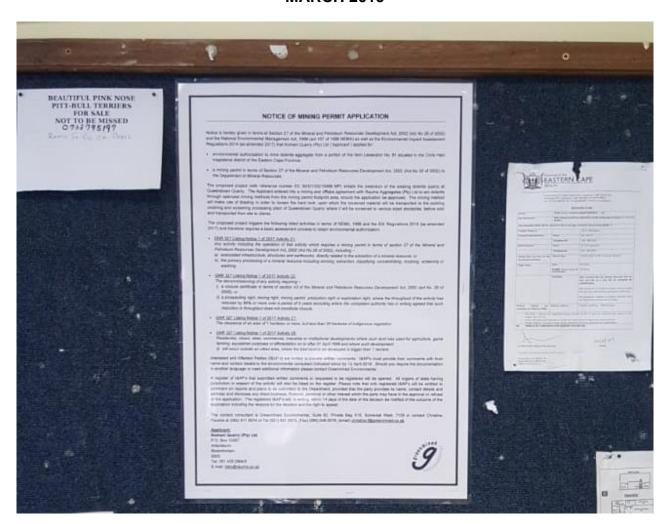


ON-SITE NOTICE PLACED AT THE ENTRANCE TO QUEENSTOWN QUARRY ON THE 8TH OF MARCH 2019





ON-SITE NOTICE PLACED AT THE ENOCH MGIJIMA LOCAL MUNICIPALITY ON THE 8TH OF MARCH 2019



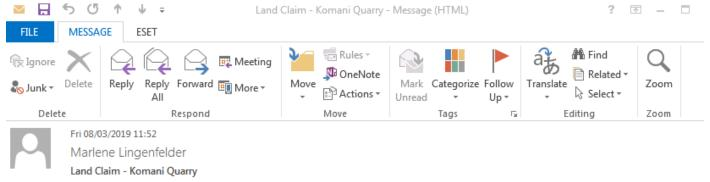


ON-SITE NOTICE PLACED AT THE LESSEYTON COMMUNITY CENTRE ON THE 8^{TH} OF MARCH 2019





PROOF THAT THE REQUEST FOR LAND CLAIM WAS SENT TO THE DEPARTMENT OF RURAL DEVELOPMENT AND LAND REFORM ON 8 MARCH 2019



To 'Phiwokuhle,Balekile@drdlr,gov,za'

Good day

This is to enquire if the following property are under claim:

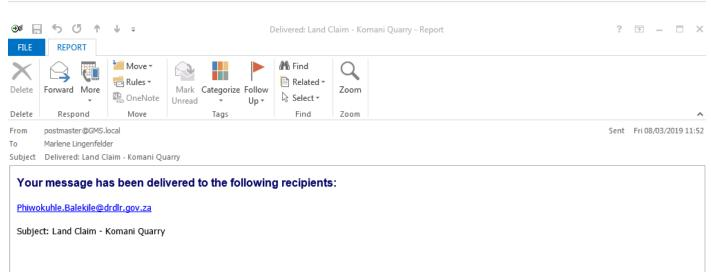
Komani Quarry (Pty) Ltd applied for a mining permit to win aggregate from 4.9 ha of the farm Lesseyton No 81, Queenstown, within the Chris Hani Magisterial District of the Eastern Cape Province.

It would be greatly appreciated if you could assist us with the information required, in a form of a letter, at your earliest convenience.

Kind Regards/Vriendelike Groete Marlene Lingenfelder Project Administrator







EXAMPLE OF THE DRAFT BASIC ASSESSMENT REPORT NOTIFICATION SENT TO INFORM THE STAKEHOLDERS AND I&AP'S ON THE 16TH OF APRIL 2019



Ref No: EC 30/5/1/3/2/10498 MP

To Whom It May Concern

16 April 2019

Dear sir/madam

RE: DRAFT BASIC ASSESSMENT REPORT AND ENVIRONMENTAL MANAGEMENT PROGRAMME REPORT FOR PUBLIC COMMENTS FOR THE MINING PERMIT APPLICATION ON A PORTION OF LESSEYTON FARM 81, QUEENSTOWN, EASTERN CAPE PROVINCE

The draft Basic Assessment Report (DBAR) and Environmental Management Programme Report (EMPR) for the propose mining of dolerite aggregate from a portion of Lesseyton farm No 81, Queenstown, is now available for your perusal. A copy of the document can be obtained from Greenmined Environmental upon request, or downloaded from the company website at www.greenmined.com.

Should you be interested your comments are kindly requested on the DBAR & EMPR. A thirty-day commenting period, ending on 20 May 2019, will be allowed for comments. Your comments must be in writing and can be submitted via facsimile, e-mail and/or post. Please do not hesitate to contact us in the event of any uncertainties and please ensure that your contact details are included with your comments.

If we do not receive any comments from you before the end of the commenting period it will be accepted that you do not have any additional objections/comments with regard to the project. We trust that you find it in order and kindly await your comments on this report.

Please contact Christine Fouche at 082 811 8514 (Cell) or 021 851 2673 (Tel), 086 546 0579 (Fax), or christine.f@greenmined.co.za should you require any additional information.

Kind Regards

Christine Fouche

Greenmined Environmental

the goal isn't to live forever, it is to protect a planet that will

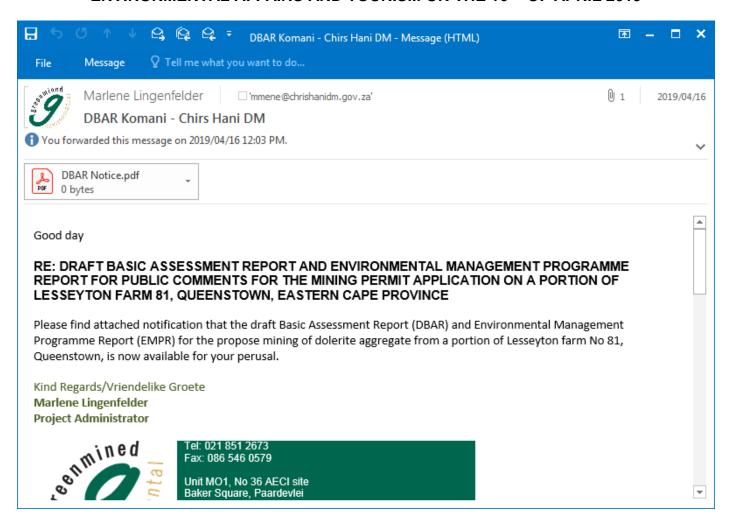
Greenmined Environmental (Pty) Ltd [Tel: 021 851 2673 | Fax: 086 546 0579
Office No 36, MO1 Baker Square Block, De Beers Avenue, Paardevlei, Somerset West, 7130
Postnet Suite 62, Private Bag x15, Somerset West, 7129
Directors: S Smit; R L Shedlock; C Weideman | Reg No: 2012/055565/07 | VAT No. 4040263032

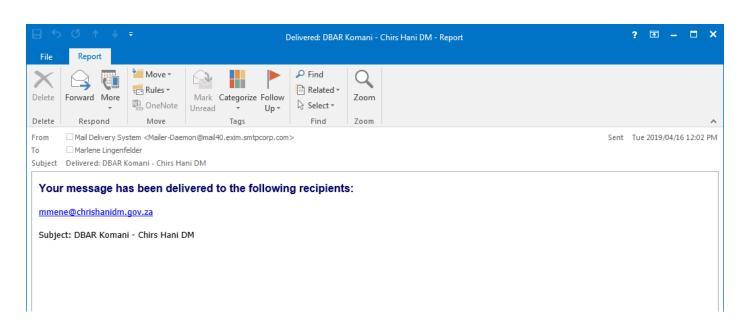
NOTIFICATION OF STAKEHOLDERS

Organisation	Name
Department of Economic Development, Environmental Affairs and Tourism	Mr. Cira Ngetu
Department of Transport	Mr J Mhlomi
Department of Rural Development and Agrarian Reform	Mrs ZB Makina
Department of Rural Development and Land Reform	Mr Babini Mbewu
Department of Rural Development and Land Reform – Land Claim Enquiry	Me P Balekile
Department of Labour	Mr Yawa
Department of Water and Sanitation	Ms P Makhanya
Department of Public Works	Mr MD Qwase
Chris Hani District Municipality	Mr Moppo Mene
Enoch Mgijima Local Municipality	Mr S Nomandela
Enoch Mgijima Local Municipality Ward 18	Councillor Unathi Carlos Mlindazwe
Department of Education	M Ntandazo Matika

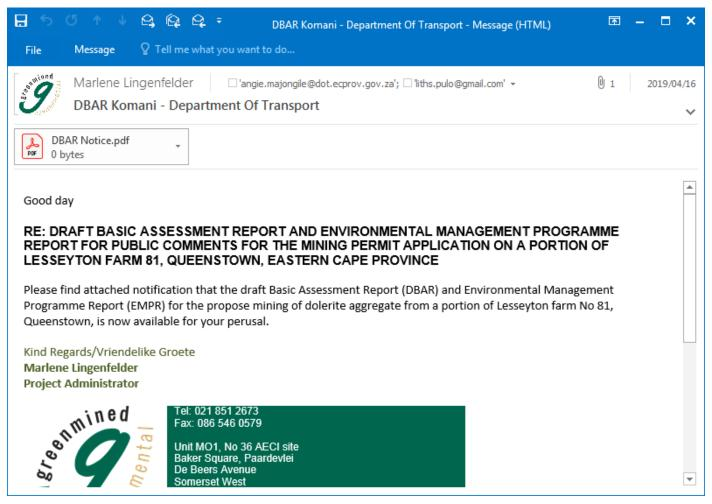
SANRAL	Me Chumisa Njingana
South African Heritage Resource Agency	Heritage Officer

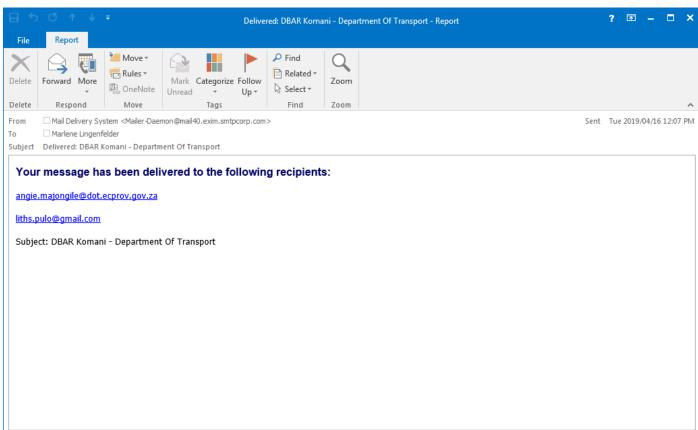
CORRESPONDENCE WITH DEPARTMENT OF ECONOMIC DEVELOPMENT, ENVIRONMENTAL AFFAIRS AND TOURISM ON THE 16TH OF APRIL 2019



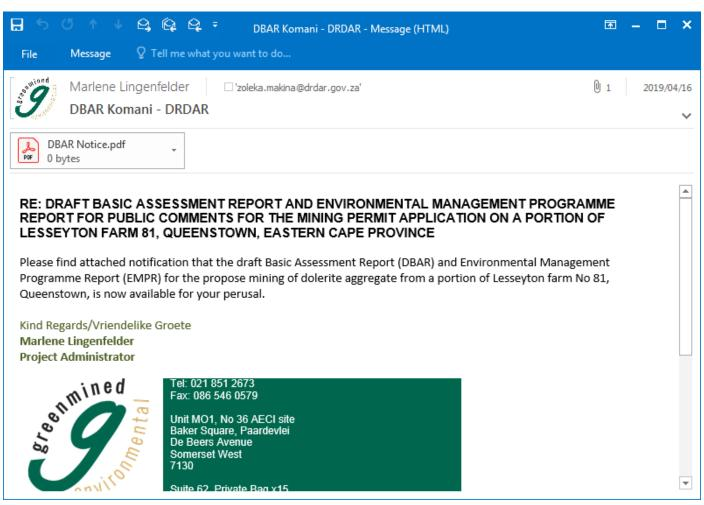


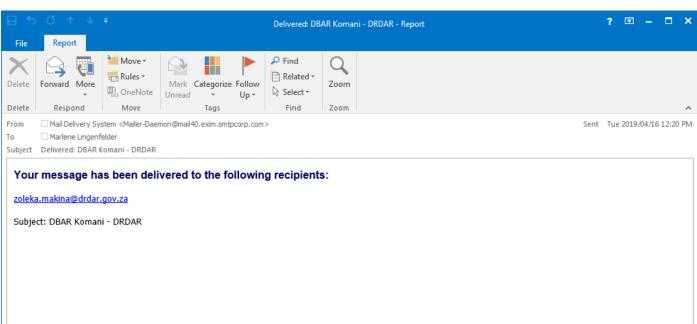
CORRESPONDENCE WITH DEPARTMENT OF TRANSPORT ON THE 16TH OF APRIL 2019



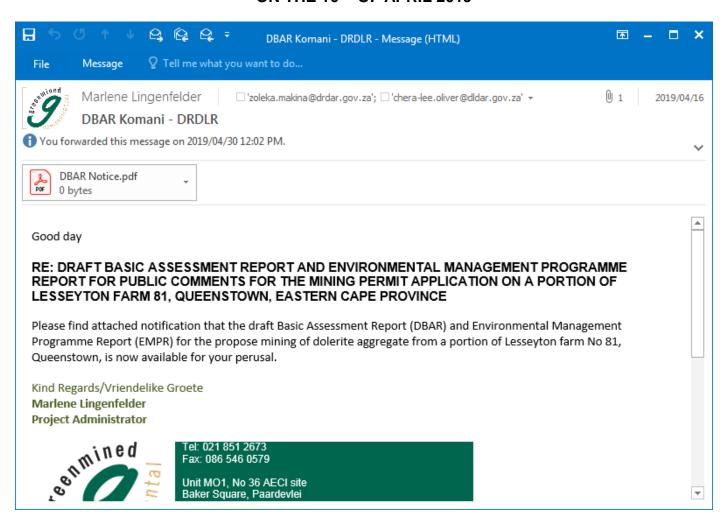


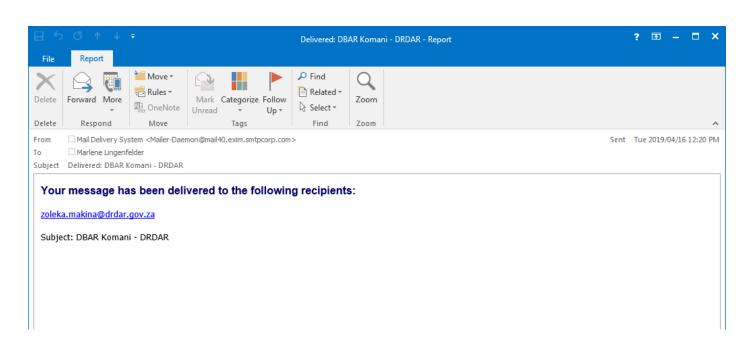
CORRESPONDENCE WITH DEPARTMENT OF RURAL DEVELOPMENT AND AGRARIAN REFORM ON THE 16TH OF APRIL 2019



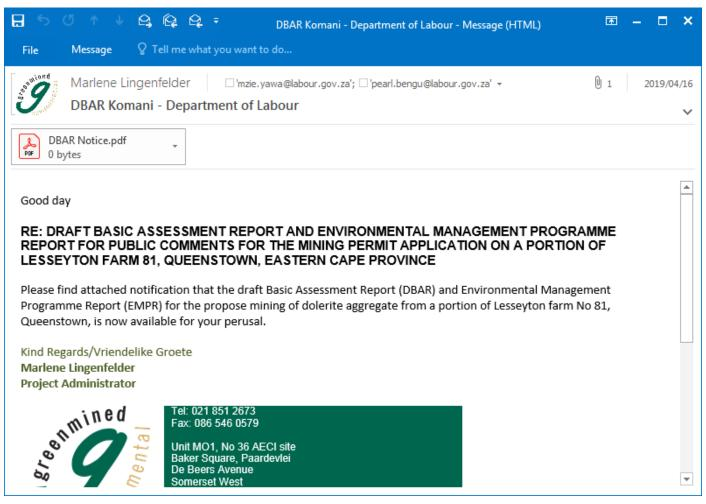


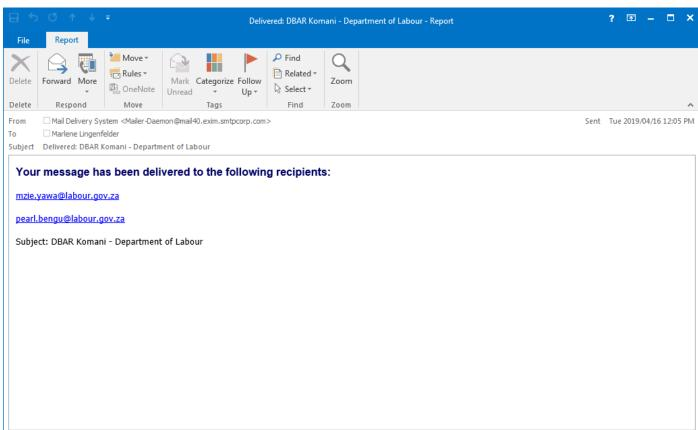
CORRESPONDENCE WITH DEPARTMENT OF RURAL DEVELOPMENT AND LAND REFORM ON THE 16^{TH} OF APRIL 2019



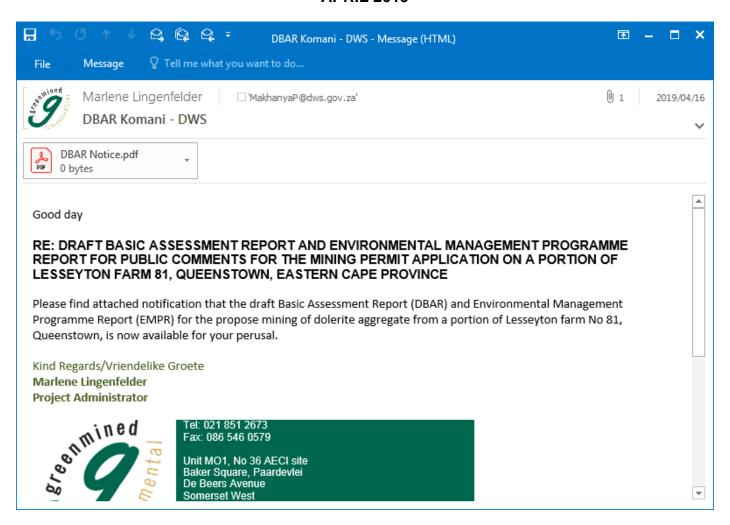


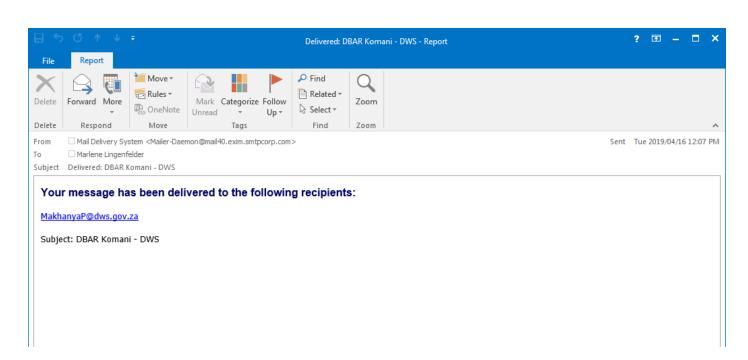
CORRESPONDENCE WITH DEPARTMENT OF LABOUR ON THE 16TH OF APRIL 2019



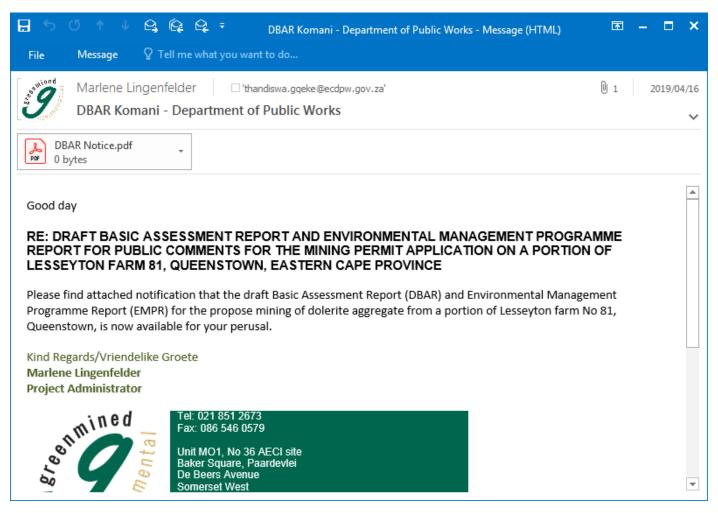


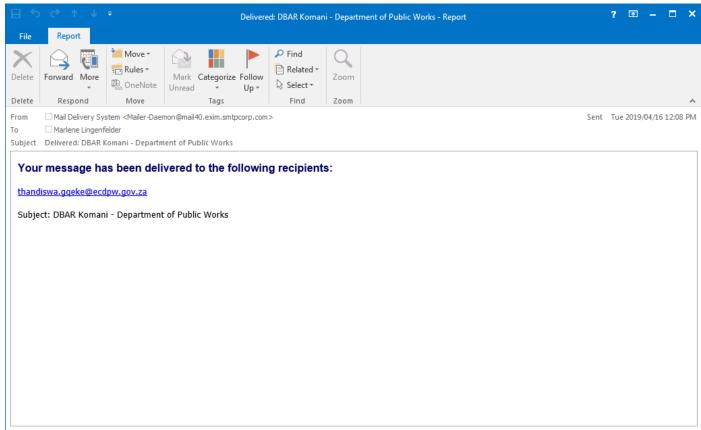
CORRESPONDENCE WITH DEPARTMENT OF WATER AND SANITATION ON THE 16TH OF APRIL 2019



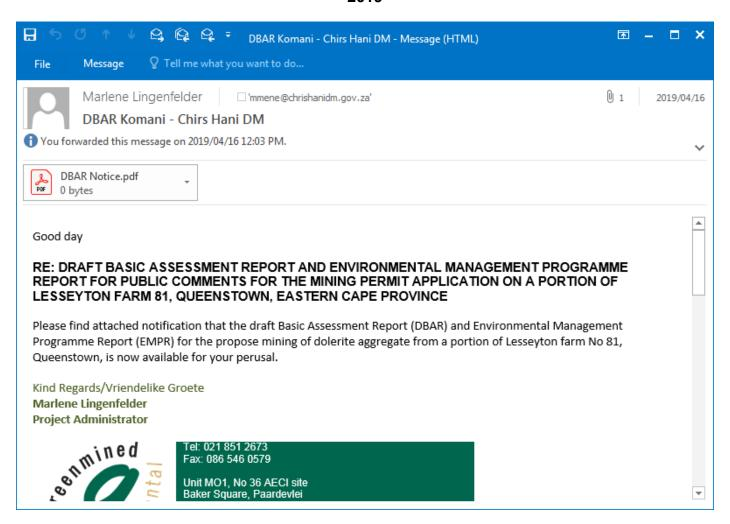


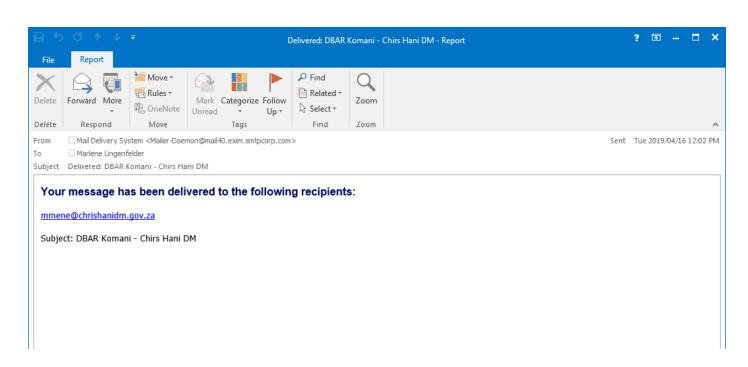
CORRESPONDENCE WITH DEPARTMENT OF PUBLIC WORKS ON THE 16TH OF APRIL 2019



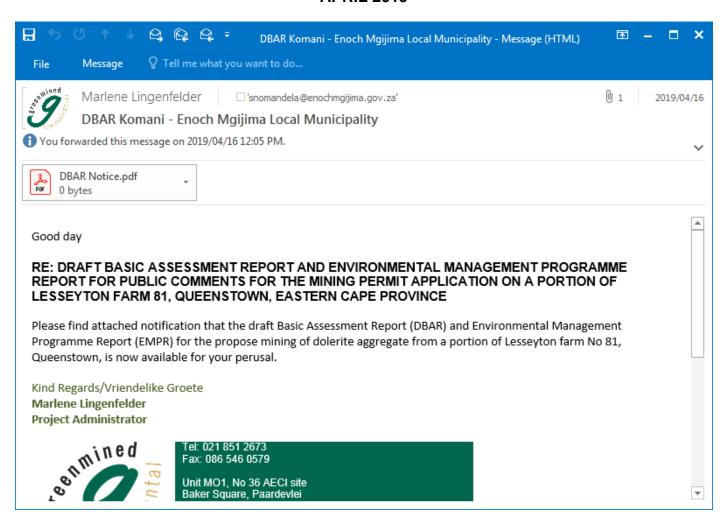


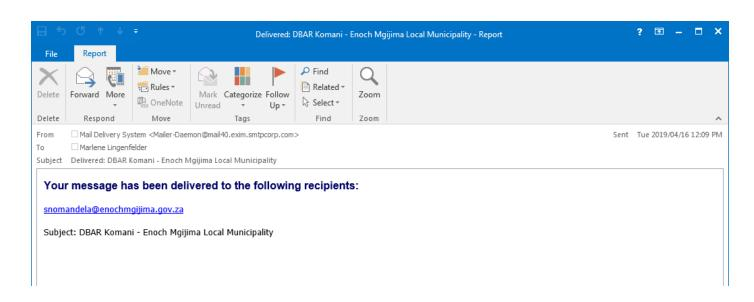
CORRESPONDENCE WITH CHRIS HANI DISTRICT MUNICIPALITY ON THE 16TH OF APRIL 2019





CORRESPONDENCE WITH ENOCH MGIJIMA LOCAL MUNICIPALITY ON THE 16TH OF APRIL 2019





RESPOSE RECEIVED FROM ENOCH MGIJIMA LOCAL MUNICIPALITY ON THE 24^{TH} OF APRIL 2019

From: noxolo fatuse [mailto:fatusenoxolo@gmail.com]

Sent: 24 April 2019 07:57 To: Christine Fouche Cc: Gcobani Mashiyi

Subject: EC 30/5/1/3/2/10498 MP

Dear Christine

Reference: EC 30/5/1/3/2/10498 MP

This serves to kindly request the draft Basic Assessment Report (DBAR) and Environmental Management Programme Report (EMPR) for the proposed mining of dolerite aggregate from a portion of Lesseyton farm No. 81, Queenstown now known as Komani in Enoch Mgijima Municipality.

This is for the Municipality to engage the report and embark upon preparing comments in consultation with the relevant stakeholders before the 20th of May 2019. Kindly email it to <u>fatusenoxolo@gmail.com</u> or contact me on 0838713657.

It is with hope that you will find the above in order.

Kind regards

Ms. Noxolo Fatuse

Manager

Office of the Speaker

Enoch Mgijima Municipality

0838713657

RESPONSE SEND TO ENOCH MGIJIMA LOCAL MUNICIPALITY ON THE 24TH OF APRIL 2019

Dear Ms Fatuse

Greenmined herewith thank you for, and acknowledge receipt of your correspondence received 24 April 2019 with regard to the Komani Quarry (Pty) Ltd mining permit application.

Kindly note that due to size restraints the DBAR & EMPR cannot be emailed. However, you can download the documents from our website at www.greenmined.com or alternatively we can courier you a CD of the documents. Please indicate which option you prefer, and should you require a CD will you please provide us with your physical address?

We look forward to your response. Please do not hesitate to contact me in the event of any uncertainties.

Kind Regards/Vriendelike Groete

Ms Christine Fouche

Senior Environmental Consultant

RESPONSE RECEIVED FROM ENOCH MGIJIMA LOCAL MUNICIPALITY ON THE 24TH OF APRIL 2019

From: noxolo fatuse <fatusenoxolo@gmail.com>

 Sent:
 24 April 2019 09:31 AM

 To:
 Christine Fouche

Cc: Gcobani Mashivi: Marlene Lingenfelder

Subject Re: EC 30/5/1/3/2/10498 MP

Attachments: image001.png

Dear Ms Fouche

Thank you for your prompt response. We would appreciate if you can make the CD available and courier it to No. 70 Cathcart Road, Komani 5320 at your soonest convenience time.

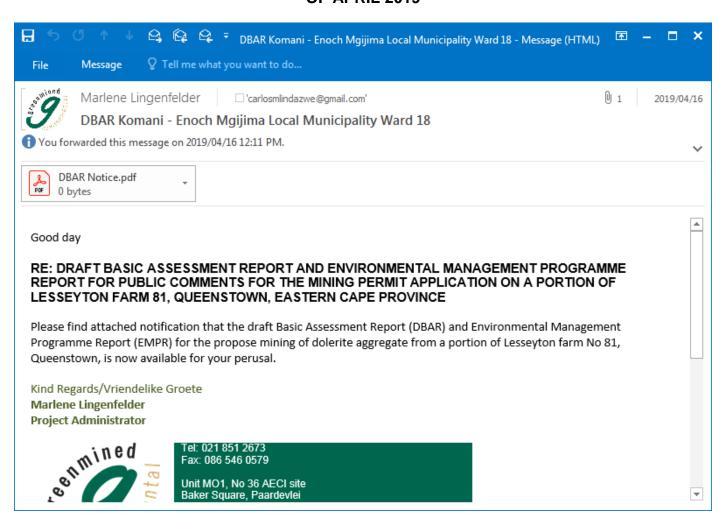
In the meantime we will downsize the report for our perusal.

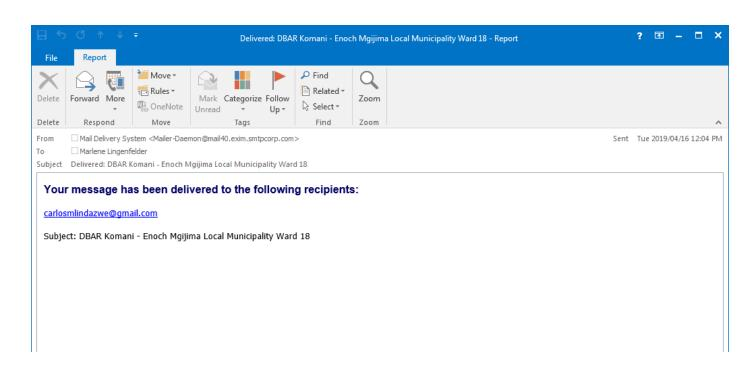
Regards Ms Fatuse

PROOF OF ELECTRONIC COPY THAT WAS SEND TO ENOCH MGIJIMA LOCAL MUNICIPALITY ON THE 24TH OF APRIL 2019

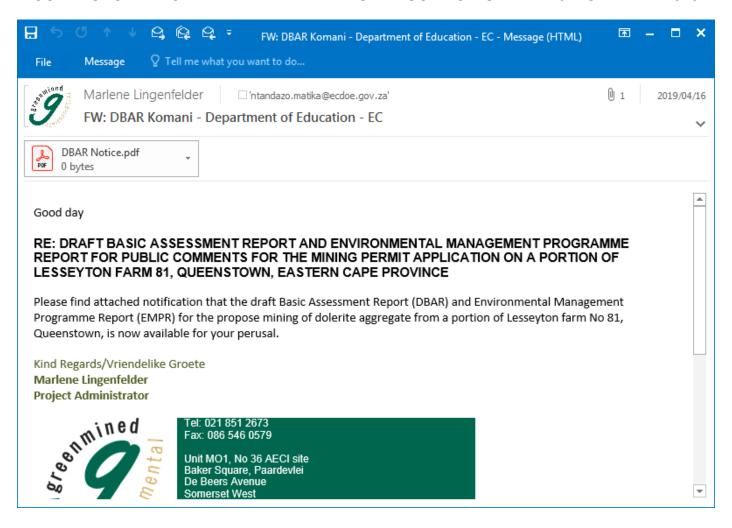


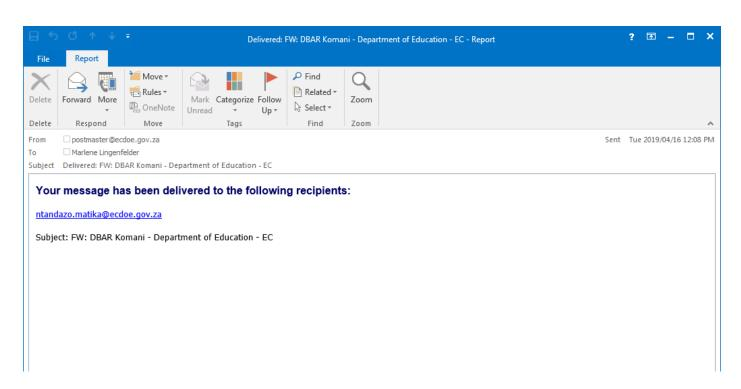
CORRESPONDENCE WITH ENOCH MGIJIMA LOCAL MUNICIPALITY WARD 18 ON THE 16TH OF APRIL 2019





CORRESPONDENCE WITH DEPARTMENT OF EDUCATION ON THE 16TH OF APRIL 2019





CORRESPONDENCE WITH SANRAL ON THE 16TH OF APRIL 2019



Ref No: EC 30/5/1/3/2/10498 MP

Sanral

Statutory Control

20 Shoreward Drive

Baywest

Port Elizabeth

6025 16 April 2019

Attention: Chumisa Njingana

045 857 8800

Dear sir/madam

RE: DRAFT BASIC ASSESSMENT REPORT AND ENVIRONMENTAL MANAGEMENT PROGRAMME REPORT FOR PUBLIC COMMENTS FOR THE MINING PERMIT APPLICATION ON A PORTION OF LESSEYTON FARM 81, QUEENSTOWN, EASTERN CAPE PROVINCE

The draft Basic Assessment Report (DBAR) and Environmental Management Programme Report (EMPR) for the propose mining of dolerite aggregate from a portion of Lesseyton farm No 81, Queenstown, is now available for your perusal. Herewith please receive an electronic copy of the draft BAR & EMPR.

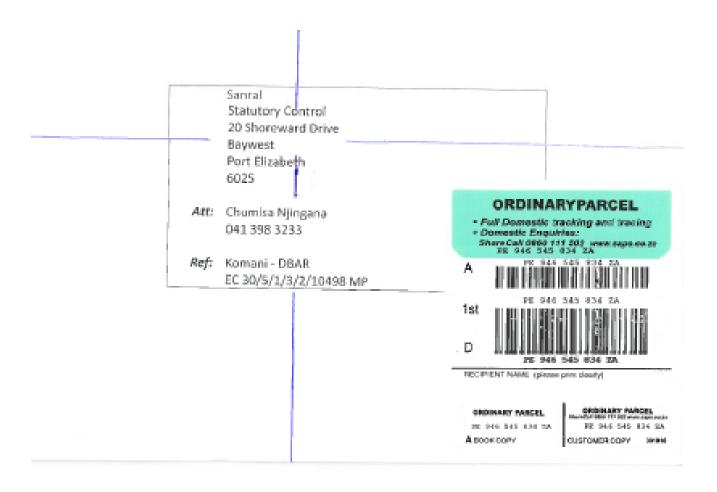
Should you be interested your comments are kindly requested on the DBAR & EMPR. A thirty-day commenting period, ending on 20 May 2019, will be allowed for comments. Your comments must be in writing and can be submitted via facsimile, e-mail and/or post. Please do not hesitate to contact us in the event of any uncertainties and please ensure that your contact details are included with your comments.

If we do not receive any comments from you before the end of the commenting period it will be accepted that you do not have any additional objections/comments with regard to the project. We trust that you find it in order and kindly await your comments on this report.

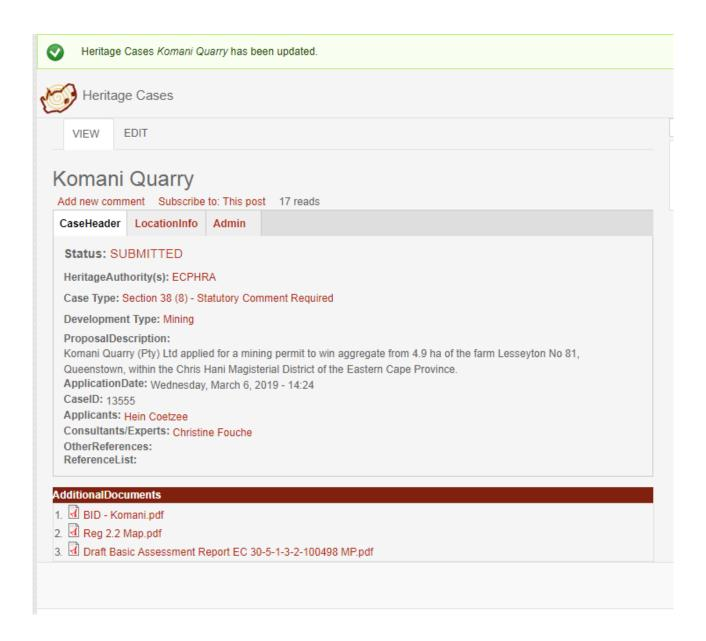
the goal isn't to live forever, it is to protect a planet that will

Greenmined Environmental (Pty) Ltd [Tel: 021 851 2673 | Fax: 088 548 0579
Office No 38, MO1 Baker Square Blook, De Beers Avenue, Paardeviei, Somerset West, 7180
Postnet Suite 62, Private Bag x16, Somerset West, 7129
Directors: 3 Smit; R L Shedlook; C Weideman | Reg No: 2012/056586/07 | VAT No. 4040263032

PROOF OF POST SANRAL ON THE 16TH OF APRIL 2019



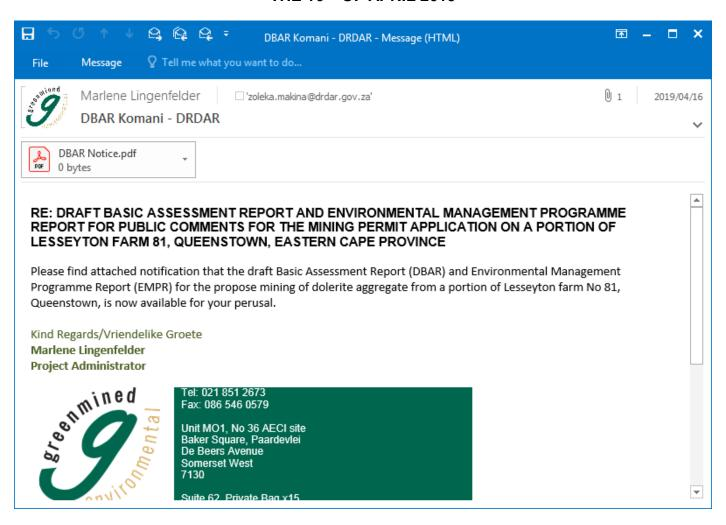
UPLOAD OF THE DBAR NOTICE ONTO SAHRIS ON THE 16TH OF APRIL 2019

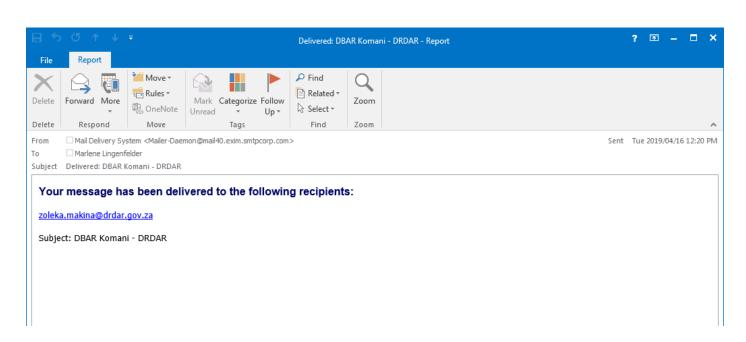


NOTIFICATION OF LANDOWNER, NEIGHBOURS AND OTHER I&AP'S OF THE DBAR

Organisation	Name
Department of Public Works on behalf of the Department of Rural Development and Agragrian Reform (landowner)	Mr MD Qwase
Lesseyton Community	Mr Tony Odwa Zibaya
Portion 0 (Remaining Extent) of the farm Doornhoek 177	Mr Greyvenstein
Portion 0 (Remaining Extent) of the farm Weltevreeden North 175	Mr T Visser
Civil and General CC	Mr I McEwan
Portion 31 of the farm Weltevreeden North 175	Mr M Green
Portion 46 of the farm Weltevreeden North 175	Mr L Nel
Portion 8 of the farm Adanja 174	Mrs Y Edwards
Portion 0 (Remaining Extent) of the farm Providence 149	Mr L Moorcroft
Portino 38 of the farm Weltevreeden North 175	Mr A Green
Transnet Limited	Mr Sibabalwe Nwelende

CORRESPONDENCE WITH DEPARTMENT OF PUBLIC WORKS ON BEHALF OF THE DEPARTMENT OF RURAL DEVELOPMENT AND AGRAGRIAN REFORM (LANDOWNER) ON THE 16^{TH} OF APRIL 2019





PROOF OF HAND DELIVERED DBAR TO MR TONY ODWA ZIBAYA FROM THE LESSEYTON COMMUNITY ON THE 24TH OF APRIL 2019



Herewith I, Tom Ool A 218AVA , received a hard copy of the draft basic assessment report with regard to the Komani Quarry (Pty) Ltd mining permit to be placed at the Lesseyton Community Hall for public perusal until 20 May 2019.

Signature

26-04-2019

Datum

CORRESPONDENCE WITH MR GREYVENSTEIN OF THE FARM DOORNHOEK 177 ON THE 16TH OF APRIL 2019

or mined sental paul and a sental paul a sental a sental

Ref No: EC 30/5/1/3/2/10498 MP

Doomhoek Plaas 177

Poshus 419

Queenstown

5320 16 April 2019

Attention: Mr Greyvenstein 082 442 5167

Dear sin

RE: DRAFT BASIC ASSESSMENT REPORT AND ENVIRONMENTAL MANAGEMENT PROGRAMME REPORT FOR PUBLIC COMMENTS FOR THE MINING PERMIT APPLICATION ON A PORTION OF LESSEYTON FARM 81. QUEENSTOWN, EASTERN CAPE PROVINCE

The draft Basic Assessment Report (DBAR) and Environmental Management Programme Report (EMPR) for the propose mining of dolerite aggregate from a portion of Lesseyton farm No 81, Queenstown, is now available for your perusal. A copy of the document can be obtained from Greenmined Environmental upon request, or downloaded from the company website at www.greenmined.com.

Should you be interested your comments are kindly requested on the DBAR & EMPR. A thirty-day commenting period, ending on 20 May 2019, will be allowed for comments. Your comments must be in writing and can be submitted via facsimile, e-mail and/or post. Please do not hesitate to contact us in the event of any uncertainties and please ensure that your contact details are included with your comments.

If we do not receive any comments from you before the end of the commenting period it will be accepted that you do not have any additional objections/comments with regard to the project. We trust that you find it in order and kindly await your comments on this report.

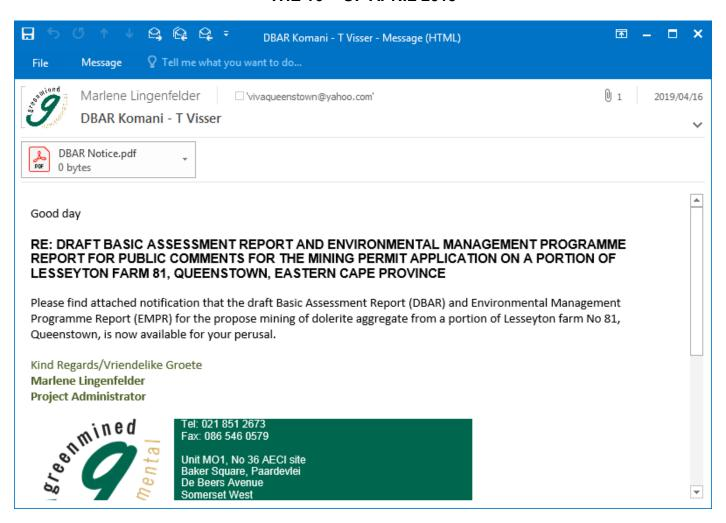
the goal isn't to live forever, it is to protect a planet that will

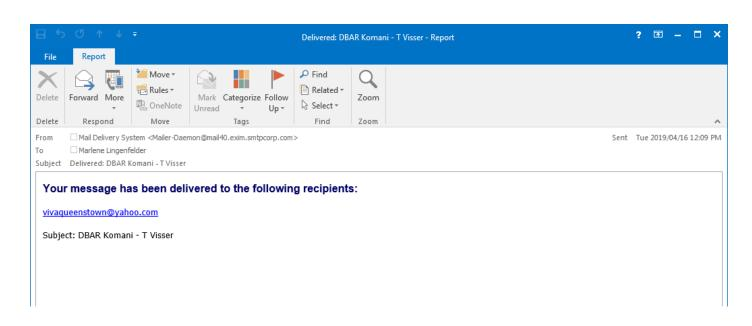
Greenmined Environmental (Pty) Ltd |Tel: 021 851 2673 | Fax: 086 546 0579
Office No 36, MO1 Baker Square Block, De Beers Avenue, Paardevlei, Somerset West, 7130
Postnet Suite 62, Private Bag x15, Somerset West, 7129
Directors: S Smit; R L Shedlock; C Weideman | Reg No: 2012/055565/07 | VAT No. 4040263032

PROOF OF POST SEND TO MR GREYVENSTEIN OF THE FARM DOORNHOEK 177 ON THE 16^{TH} OF APRIL 2019



CORRESPONDENCE WITH MR T VISSER OF THE FARM WELTEVREEDEN NORTH 175 ON THE 16^{TH} OF APRIL 2019





CORRESPONDENCE WITH CIVIL AND GENERAL CC ON THE 16TH OF APRIL 2019

ormined panime

Ref No: EC 30/5/1/3/2/10498 MP

CIVII & General Contractors co

PO Box 286

Queenstown

5320 16 April 2019

Attention: Mr McEwan 045 857 8800

Dear sir

RE: DRAFT BASIC ASSESSMENT REPORT AND ENVIRONMENTAL MANAGEMENT PROGRAMME REPORT FOR PUBLIC COMMENTS FOR THE MINING PERMIT APPLICATION ON A PORTION OF LESSEYTON FARM 81, QUEENSTOWN, EASTERN CAPE PROVINCE

The draft Basic Assessment Report (DBAR) and Environmental Management Programme Report (EMPR) for the propose mining of dolerite aggregate from a portion of Lesseyton farm No 81, Queenstown, is now available for your perusal. Herewith please receive an electronic copy of the draft BAR & EMPR.

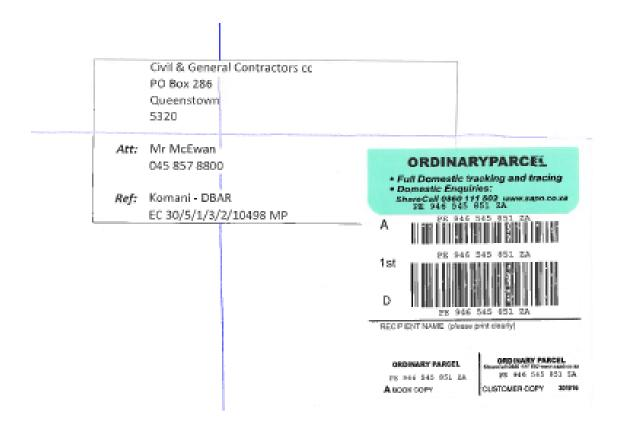
Should you be interested your comments are kindly requested on the DBAR & EMPR. A thirty-day commenting period, ending on 20 May 2019, will be allowed for comments. Your comments must be in writing and can be submitted via facsimile, e-mail and/or post. Please do not hesitate to contact us in the event of any uncertainties and please ensure that your contact details are included with your comments.

If we do not receive any comments from you before the end of the commenting period it will be accepted that you do not have any additional objections/comments with regard to the project. We trust that you find it in order and kindly await your comments on this report.

the goal isn't to live forever, it is to protect a planet that will

Greenmined Environmental (Pty) Ltd |Tel: 021 851 2673 | Fax: 086 546 0579
Office No 36, MO1 Baker Square Block, De Beers Avenue, Paardevlei, Somerset West, 7130
Postnet Suite 62, Private Bag x15, Somerset West, 7129
Directors: S Smit; R L Shedlock; C Weideman | Reg No: 2012/055565/07 | VAT No. 4040263032

PROOF OF ELECTRONIC COPY SEND TO CIVIL AND GENERAL CC ON THE 16^{TH} OF APRIL 2019



PROOF OF HAND DELIVERED DOCUMENTS TO MR M GREEN OF THE FARM WELTEVREEDEN NORTH 175 ON THE 7TH OF MAY 2019



DEPARTMENTAL REFERENCE NUMBER EC 30/5/1/3/2/10498 MP

Herewith I, (as signed below), was informed that the draft basic assessment report with regard to the mining permit application lodged by Komani Quarry (Pty) Ltd on a portion of the farm Lesseyton 81, Chris Hani Eastern Cape Province is available for comments until 20 May 2019.

SIGNATURE	EMAIL ADDRESS AND CONTACT NUMBER	NAME AND SURNAME	DATE
PW.	(adwig e stochmansa,	! hudwig Nel.	12 U
(A)	archard greassawmine caza / 1	AMOREN + MURRAY GREEN	7/05/19
On	archerol greasawnine co. Za	HASTEN + MURRAY GREEN	175/19

PROOF OF HAND DELIVERED DBAR NOTICE TO MR L NEL OF THE FARM WELTEVREEDEN NORTH 175 ON THE 29TH OF APRIL 2019

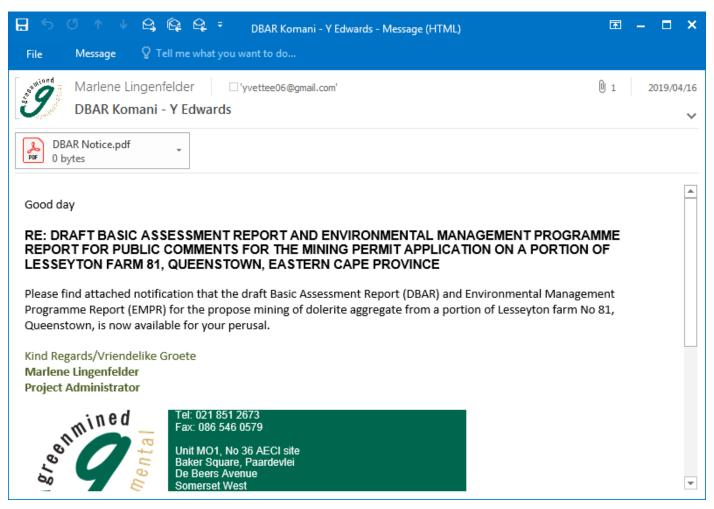


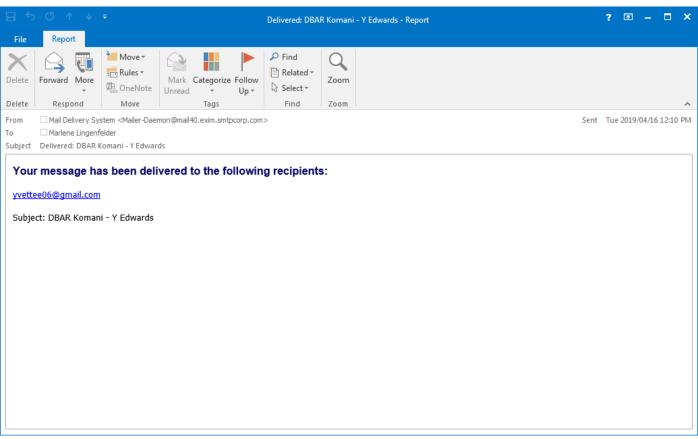
DEPARTMENTAL REFERENCE NUMBER EC 30/5/1/3/2/10498 MP

Herewith I, (as signed below), was informed that the draft basic assessment report with regard to the mining permit application lodged by Komani Quarry (Pty) Ltd on a portion of the farm Lesseyton 81, Chris Hani Eastern Cape Province is available for comments until 20 May 2019.

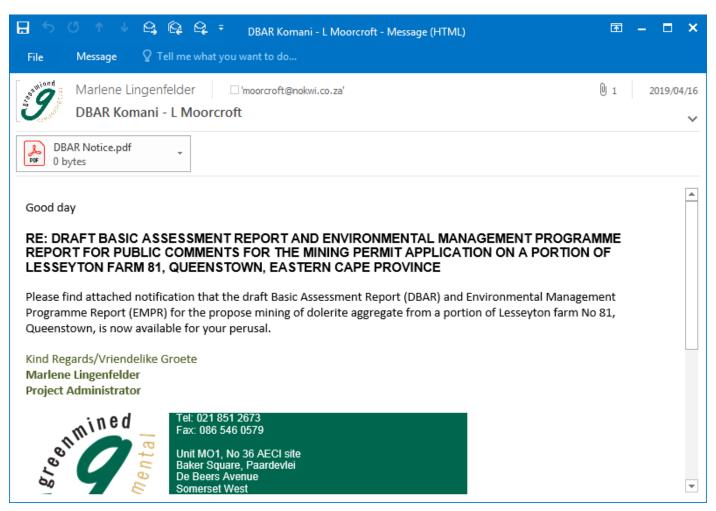
29.04.16	NAME AND SURNAME Ludwig Del,	email address and contact number (admig C stochman sa	SIGNATURE
7/05/19	ANDEN + MURRAY GREEN	archent greensawme caza	Bu

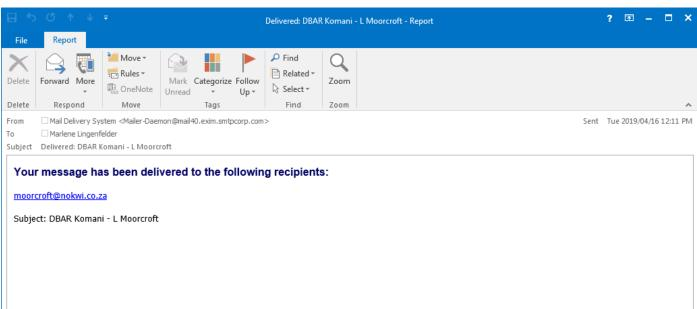
CORRESPONDENCE WITH MRS Y EDWARDS OF THE FARM ADANJA 174 ON THE 16TH OF APRIL 2019





CORRESPONDENCE WITH MR L MOORCROFT OF THE FARM PROVIDENCE 149 ON THE 16TH OF APRIL 2019





PROOF OF HAND DELIVERED DBAR NOTICE TO MR A GREEN OF THE FARM WELTEVREEDEN NORTH 175 ON THE 7TH OF MAY 2019



DEPARTMENTAL REFERENCE NUMBER EC 30/5/1/3/2/10498 MP

Herewith I, (as signed below), was informed that the draft basic assessment report with regard to the mining permit application lodged by Komani Quarry (Pty) Ltd on a portion of the farm Lesseyton 81, Chris Hani Eastern Cape Province is available for comments until 20 May 2019.

SIGNATURE	EMAIL ADDRESS AND CONTACT NUMBER	NAME AND SURNAME	DATE
PW.	(adwig e stochmansa,	! hudwig Nel.	12 U
(A)	archard greassawmine caza / 1	AMOREN + MURRAY GREEN	7/05/19
On	archerol greasawnine co. Za	HASTEN + MURRAY GREEN	175/19

CORRESPONDENCE WITH TRANSNET ON THE 16TH OF APRIL 2019



Ref No: EC 30/5/1/3/2/10498 MP

Transnet

C/O Flamming and Strand Road

Sturrock Building

Room 611

Port Elizabeth

6000 16 April 2019

Attention: Sibabalwe Nwelende

Dear sir

RE: DRAFT BASIC ASSESSMENT REPORT AND ENVIRONMENTAL MANAGEMENT PROGRAMME REPORT FOR PUBLIC COMMENTS FOR THE MINING PERMIT APPLICATION ON A PORTION OF LESSEYTON FARM 81, QUEENSTOWN, EASTERN CAPE PROVINCE

The draft Basic Assessment Report (DBAR) and Environmental Management Programme Report (EMPR) for the propose mining of dolerite aggregate from a portion of Lesseyton farm No 81, Queenstown, is now available for your perusal. Herewith please receive an electronic copy of the draft BAR & EMPR.

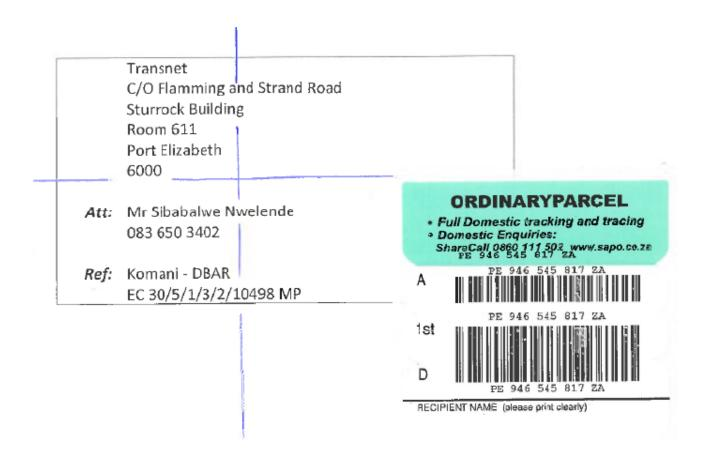
Should you be interested your comments are kindly requested on the DBAR & EMPR. A thirty-day commenting period, ending on 20 May 2019, will be allowed for comments. Your comments must be in writing and can be submitted via facsimile, e-mail and/or post. Please do not hesitate to contact us in the event of any uncertainties and please ensure that your contact details are included with your comments.

If we do not receive any comments from you before the end of the commenting period it will be accepted that you do not have any additional objections/comments with regard to the project. We trust that you find it in order and kindly await your comments on this report.

the goal isn't to live forever, it is to protect a planet that will

Greenmined Environmental (Pty) Ltd |Tel: 021 851 2673 | Fax: 086 546 0579
Office No 36, MO1 Baker Square Block, De Beers Avenue, Paardevlei, Somerset West, 7130
Postnet Suite 62, Private Bag x15, Somerset West, 7129
Directors: S Smit; R L Shedlock; C Weideman | Reg No: 2012/055565/07 | VAT No. 4040263032

PROOF OF ELECTRONIC COPY SEND TO TRANSNET ON THE 16TH OF APRIL 2019



-END OF PUBLIC PARTICIPATION PROCESS-