RIVIERA TUNGSTEN MINING PROJECT, BERGRIVIER MUNICIPAL AREA, WESTERN CAPE PROVINCE

PROOF OF THE PUBLIC PARTICIPATION PROCESS CONDUCTED DURING THE SCOPING PHASE

DEPARTMENT REFERENCE NUMBER: WC 30/5/1/2/2/10110 MR

JANUARY 2019

PART 2 OF 2





LIST OF REGISTERED STAKEHOLDERS UP UNTIL 9 JANUARY 2019 (REGISTRATION OPEN UNTIL 5 FEBRUARY 2019)

	STAKEHOLDERS				
х	Agri Western Cape				
х	Bergrivier Local Municipality				
х	CapeNature				
ж	Cape West Coast Biosphere				
х	Department of Environmental Affairs and Development Planning				
х	Eskom				
х	Krom Antonies Bewarea				
ж	West Coast District Municipality				
ж	Western Cape Department of Agriculture				

CORRESPONDENCE RECEIVED FROM AGRI WESTERN CAPE ON 6 DECEMBER 2018

File G ↑ ↓ ♀ ♀ FW: Background Information Document - Bongani Minerals (Pty) Ltd- Agri File Message Q Tell me what you want to do	×
Ilana de Klerk <ilana@awk.co.za> □ Christine Fouche; □ Marlene Lingenfelder • 0 1 2018/12/0 FW: Background Information Document - Bongani Minerals (Pty) Ltd- Agri Western Cape/Wes-Kaap Piketberg •</ilana@awk.co.za>)6
You replied to this message on 2018/12/07 07:58 AM. Bongani Minerals Regi 0 bytes	~
Dear Christine We would like to register the following 2 representatives from Agri Western Cape as an interested and/or affected party:	
Mr Jannie Strydom jannie@awk.co.za Mr Louis Wessels louis@awk.co.za	
Can you kindly confirm our registration. Regards	
Ilana de Klerk Persoonlike Assistent vir HUB / Personal Assistant to CEO	¥



DMR Reference Number: To be confirmed



BACKGROUND INFORMATION DOCUMENT

Are there any other organisations or individuals that you feel should be invited to comment? If so, please provide their contact details:

Contact name:	Jannie Strydom & Louis Wessels Agri Western Cape
Organisation (if applicable):	Agri Western Cape
Address ii Mai	kitistreet, Paarl
	/
Tel: 021 860	3800
Fax	,
E-mail jannie 2 a	WK-CO-ZA / LOWS DANK CO-ZA.

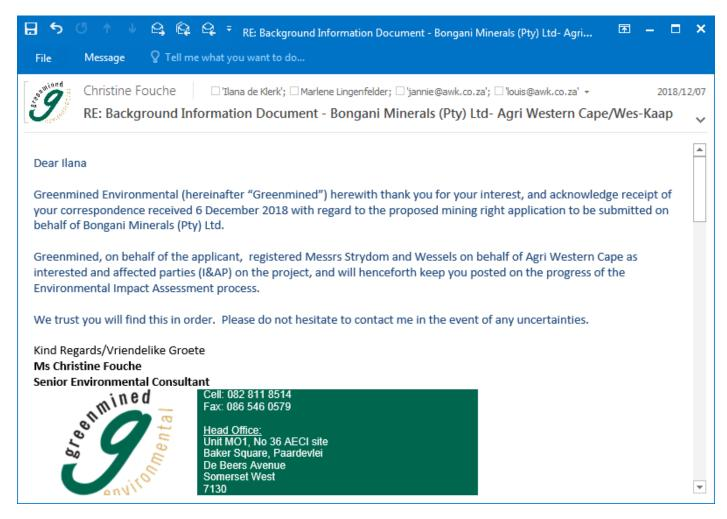
Your feedback is valued and will be addressed appropriately.

Kind Regards

Jauch

Christine Fouche Greenmined Environmentel

PROOF OF RESPONSE TO AGRI WESTERN CAPE ON 7 DECEMBER 2018



8 S	🔚 🕤 🗇 👎 🚽 🗧 Read: Background Information Document - Bongani Minerals (Pty) Ltd- Agri Western Cape/Wes-Kaap - Report 🔋 🖪 🗕 🗖 🗙							
File	Report							
X Delete	Forward More	Move ▼ Rules ▼ OneNote	Mark Categorize Follow Unread • Up •	 Find Related * Select * 	Zoom			
Delete	Respond	Move	Tags	Find	Zoom			^
From To	Sent Fri 2018/12/07 08:21 AM Christine Fouche							
Subject								
Your message To: Subject: Background Information Document - Bongani Minerals (Ptv) Ltd. Agri Western Cane/Wes-Kaan								

Subject: Background Information Document - Bongani Minerals (Pty) Ltd- Agri Western Cape/Wes-Kaap Sent: Friday, December 7, 2018 8:21:40 AM (UTC+02:00) Harare, Pretoria

was read on Friday, December 7, 2018 8:20:56 AM (UTC+02:00) Harare, Pretoria.

CORRESPONDENCE RECEIVED FROM BERGRIVIER LOCAL MUNICIPALITY ON 5 DECEMBER 2018

🖬 🕤 🕐 🔍 🛱 🛱 🗧 🗧 Feedback from Bergrivier Municipality - Message (HTML) 🗖 🗕	□ ×					
File Message Q Tell me what you want to do						
Angila Joubert < JoubertA@Bergmun.org.za>	018/12/07					
Piketberg						
1 You forwarded this message on 2018/12/11 10:09 AM.	~					
Letter Bergrivier Munic Contact details 1.pdf 0 bytes 0 bytes 0 bytes 0 bytes						
Further IAPs to be notif 0 bytes						
Ai Marlene/ Christine Please find attached letter from Bergrivier Municipality on the Background information which was provided for the proposed project.						
Also attached the contact details for the Town Planner and Environmental Planning Management Officer, with the list of further Interested and Affected parties to be notified of this proposed project.						
This was also sent via post to you.						
Thank you						
Kind regards	*					

🗜 🗲 🖑 🙏 🤚 🛱 🛱 🤻 RE: 1&(APs for proposed mining right application Bongani Minerals - Messag 🖬	i – 🗆 🗙
File Message Q Tell me what you want to do	
Marlene Lingenfelder Angila Joubert; Christine Fouche	2018/12/05
RE: I&APs for proposed mining right application Bongani Minerals	
Piketberg	~
Hi Marlene	
Kon die volgende persone ook in kennis gestel word van hierdie projek:	
Cindy Ganten- Bein	
West Coast District Municipality	
Manager: Air Quality Tel: 022 713 5950	
Email: cgbein@wcdm.co.za	
Charles Malherbe	
Head: Environmental Management	
Tel: 022 433 8536 Email: cjmalherbe@wcdm.co.za	
Baie dankie	
Groete	
Kind regards	•



DMR Reference Number: To be confirmed



BACKGROUND INFORMATION DOCUMENT

CONTACT DETAILS

Name/Name	Hannes Vermeulen
Organisation/Instancie	Bergywier Municipality
interest/Belange	Land use planning
Postal Address/Pos Adres	P.O. Sun 60, Piletionry, 7320
Tel	072 413 6000 / 072 783 112
FахіFэ k a	072 018 1406
E-mail/E-pos	vermeulentiebergnin.org-za

COMMENTS/ OPMERKINGS

Object / No Objection:	• • • • • • • • • • • • • • • • • • •		
Request additional information:			
Concerns:	 	2	

Signature



OMR Reference Number: To be confirmed

BACKGROUND INFORMATION DOCUMENT



CONTACT DETAILS

Name/Name	Angila Justiers
Organisation/Instansie	Bergnivier Munisipuliteit
Interest/Belange	Environmental Planning Munagement Officer.
Postal Address/Pos Adres	P.O Box 60 , Pluetberg , 7320
Tel	(022) 783 1112
FaxiFaks	/
E-mail/E-pos	Juliert A & bergmun. org. 20

COMMENTS/ OPMERKINGS

Object / No Objection:	Writig letter and event correspondence	
Request additional information:		
Concerns:		

Signature: Alunt

Marlene Lingenfelder

From:	Angila Joubert < JoubertA@Bergmun.org.za>
Sent:	05 December 2018 04:25 PM
To:	Marlene Lingenfelder
Cc:	Christine Fouche
Subject:	RE: I&APs for proposed mining right application Bongani Minerals

Hi Marlene

Net nog verdere kandidate asb:

Johan Burger Conservation Services Manager (022) 931 2900 jburger@capenature.co.za

Felicity Strange Friends of Verlorenvlei (022) 972 1431 strangedesigns@telkomsa.net

Nick Taylor Friends of Verlorenvlei (022) 972 1431 tingum@telkomsa.net

Philippa Huntly WESSA/ Verlorenvlei Coalition (021) 701 1397

Sharon C. February Cape West Coast Biosphere Reserve (NPC) 083 536 2067 sharonfebs@gmail.com

Dankie by voorbaat,

Groete

Angila Joubert Environmental Management Officer Cell no: 082 783 7643 Email: joubertA@bergmun.org.za

From: Marlene Lingenfelder [mailto:admin@greenmined.co.za] Sent: Wednesday, December 5, 2018 12:13 PM To: Angila Joubert Cc: Christine Fouche Subject: RE: I&APs for proposed mining right application Bongani Minerals

Baie dankie vir jou epos. Ek stuur vir hulle die nodige dokumentasie.

1

MUNISIPALITEIT BERGRIVIER MUNICIPALITY

Rig alle korrespondensie aan: Die Munisipale Bestuurder

Address all correspondence to: The Municipal Manager



P O Box 60 PIKETBERG 7320

Phone/Tel.: (022) 91 36000 Fax/Faks: (022) 91 31406 E-pos / E-mail: bergrivier@telkomsa.net

Verwysing/Reference

Navrae/Enguiries

Farm 76/6 & 21 & Farm 297/1 H. Vermeulen / A. Joubert

07 December 2018

REGISTERED MAIL

Greenmined Environmental (Pty) Ltd Postnet Suite 62 Private Bag X15 SOMERSER WEST 7129

RE: NOTICE OF APPLICATION IN OF SECTION 22 OF THE MINERALS AND PETROLEUM RESOURCES DEVELOPMENT ACT, 2002 (ACT 28 OF 2002) AND THE NATIONAL ENVIRONMENTAL MANAGEMENT ACT, 1998 (ACT 107 OF 1998) AS WELL AS THE ENVIRONMENTAL IMPACT ASSESSMENT REGULATIONS, 2014 (AS AMENDED) RELATING TO:

PORTION 1 OF FARM NO. 297, DIVISION PIKETBERG PORTION 6 OF FARM NAMAQUASFONTEIN NO. 76, DIVISION PIKETBERG PORTION 21 OF FARM NAMAQUASFONTEIN NO. 76, DIVISION PIKETBERG

Your notice in abovementioned regard, dated 3 December 2018, refers.

It is acknowledged that a scoping report on the proposed development is not available at present, and therefore our comment is limited to the information contained in the background information document provided.

Environmental comment:

"A hydrogeological assessment will be performed ... "

Comment:

Immediate and long term effects of the ground water abstraction should be taken into account as this will affect the water table and also affect natural surface water systems within this area. The hydrogeological assessment should take into account the effects on the environmental integrity of the Verlorenvlei, designated RAMSAR site (Ramsar Convention on Wetlands of International Importance especially as Waterfowl Habitat). The prospecting site is situated in the area of Verlorenvlei catchment, as rivers and water courses affect and influence each other from many kilometres away. The assessment should also consider the affects to the sustainable, ecological functioning of the catchment areas for the Kruis, Bergvallei, the Krom Antonies and the Hol river systems. The potential tungsten contamination of groundwater and aquifers should also be taken into account.

Afrikaanse weergawe op aanvraag beskikbaar / English copy available on request

"An Ecologist was appointed to conduct a full ecological study of the proposed footprint area."

Comment:

This area falls within the Greater Cederberg Biodiversity Corridor and the impact on Critical Biodiversity Areas must be considered in any specialist studies. The Verlorenvlei system supports several rare bird species and indigenous fish species and the conservation thereof is imperative and any effects of the proposed development should take this into consideration as irreversible impacts on the environment will result in habitat loss and species loss in this area.

"An agricultural impact assessment will assess the potential impacts of the proposed mining operation on soils, agricultural potential and production."

Comment:

Blasting and the dispersion of dust particles could disturb or terminate ecosystem functioning and consequently the agricultural potential of the affected area. Abstraction and pollution of water resources could also lower the potential for sustainable agricultural practises, in an already drought prone area. Potential impacts on food security and agricultural yield could also affect human wellbeing.

..."a traffic impact study will assess the impact that the proposed project will have on the road infrastructure and traffic of the study area."

Comment:

The traffic impact study should also take into account all routes to be used for the transport of the mined material to other destinations, and traffic through urban settlements. Alternative modes of transport, such as railway transport, should be considered. The traffic impact study should consider the effect of heavy vehicle traffic on the longevity of road and urban infrastructure. Heavy vehicle traffic through urban areas and the effect thereof on road and pedestrian safety, noise and air pollution should also be considered.

Planning comment:

The background information document states that a land development application has to be submitted to the Department of Environmental Affairs and Development Planning in terms of the Land Use Planning Act, 2014 (Act No 13 of 2014). It must be noted that in terms of Section 53(5) of the Land Use Planning Act, 2014 (LUPA) An approval by the Head of Department (the head of the provincial department responsible for land use planning) of a land development application does not release an applicant from the obligation to obtain the required approval from the municipality for the land development.

The subject farms are located within the jurisdictional area of Bergrivier Municipality and are currently zoned as Agriculture Zone 1 in terms of the Bergrivier Municipality: Integrated Zoning Scheme By-Law. The current zoning of the subject farms does not allow for mining or prospecting and therefore land use planning applications must be submitted to Bergrivier Municipality for both instances. In terms of Section 86(1)(b) of the Bergrivier Municipality: By-Law Relating to Municipal Land Use Planning it is an offence to utilise land in a manner other than prescribed by a zoning scheme without the approval of the Municipality.

Regards

MR JWA KOTZEE (VIVIAN) DIRECTOR CORPORATE SERVICES

Afrikaanse weergawe op aanvraag beskikbaar / English copy available on request

2

PROOF OF RESPONSE TO BERGRIVIER LOCAL MUNICIPALITY ON 11 DECEMBER 2018

문 ち ♂ ↑ ↓ 으ୁ ତିହୁ 으ୁ ₹ RE: Feedback from Bergrivier Municipality - Message (HTML)	□ ×
File Message Q Tell me what you want to do	
Christine Fouche 'Angila Joubert'; Hannes Vermeulen; Marlene Lingenfelder -	2018/12/11
RE: Feedback from Bergrivier Municipality	~
Dear Me Joubert	
Greenmined herewith acknowledge receipt of your correspondence, received 7 December 2018, with regard to the proposed mining right application to be submitted on behalf of Bongani Minerals (Pty) Ltd.	
Greenmined takes note of the comments tendered by the Bergrivier Municipality, and will communicate it to the releva specialists, in particular the hydrogeologist, ecologist, rangeland specialist, traffic engineer, and town and regional plan	
We have added both yourself as well as Mr Vermeulen as Bergrivier Municipal representatives to the registered stake list and will continue to update you on the project. I can also confirm that the follow persons, as identified by yourself v already contacted and informed of the proposed project:	
 Me Ganten-Bein, Mr Malherbe, 	
 Mr Burger, 	
Me Strange,	
Mr Taylor,	
Me Huntly, and	
Me February	
We trust you will find this in order. Please do not hesitate to contact me in the event of any uncertainties.	
	*

🖶 🗲 🕐 🛧 🤟 🛱 🛱 🧧 🗧 RE: Feedback from Bergrivier Municipality - Message (HTML)	📼 – 🗖 🗙
File Message Q Tell me what you want to do	
Angila Joubert < JoubertA@Bergmun.org.za> Christine Fouche; Hannes Vermeulen; + 1 - RE: Feedback from Bergrivier Municipality	2018/12/11
Hi Christine Thank you for the feedback, its appreciated. Kind regards Angila Joubert Environmental Management Officer Cell no: 082 783 7643	
Email: joubertA@bergmun.org.za	



SCIENTIFIC SERVICES

postal	Private Bag X5014 Stellenbosch 7599		
physical	Assegaaibosch Nature Reserve Jonkershoek		
website	www.capenature.co.za		
enquiries	Alana Duffell-Canham		
telephone	+27 21 866 8000 fax +27 21 866 1523		
email	aduffell-canham@capenature.co.za		
reference	SSD14/2/6/1/8/1/76-(1&6&21)&297-1_Mine_Tungsten_Bongani		
date	13 December 2018		

Christine Fouche Greenmined Environmental (Pty) Ltd Unit MO1 Office No 36 AECI Site Baker Square Paardevlei De Beers Avenue Somerset West 7130

By email: Christine.f@greenmined.co.za

Dear Ms Fouche

RE: Application for mining of tungsten in the Moutonshoek Valley on portions 1 of Farm 297 and portions 6 and 21 of Farm Namaquasfontein No. 76 – Background Information Document. DMR Ref: TBC

CapeNature would like to thank you for the opportunity to comment on the Background Information Document for this mining application and would like to make the following comments:

 The Moutonshoek Valley area is of extremely high conservation value, not only for protection of terrestrial ecosystems which support many Species of Conservation Concern but also for provision of water and other ecosystem services. The area has been declared as a Protected Environment and the reasons for this will be discussed in more detail below. However, we first wish to clarify the process that was followed to declare the area as a Protected Environment (PE):

The public participation process for the Moutonshoek Protected Environment was started on the 15th of January 2016 and advertised in the Provincial Gazette. In addition, the provincial notice was published in two national newspapers as is required by Section 33 of the National Environmental Management: Protected Areas Act 57 of 2003.

As required by Section 32 of the National Environmental Management: Protected Areas Act 57 of 2003, the necessary state departments were consulted. These included the national Minister of Environmental Affairs, the Department of Mineral Resources, the Department of Water Affairs and Forestry, the Department of Environmental Affairs and Development Planning, South African Heritage Resources Agency, the Department of Agriculture, Berg River Municipality, the Regional Land Claims Commission and the South African National Biodiversity Institute.

The Western Cape Nature Conservation Board trading as CapeNature

Board Members: Prof Denver Hendricks (Chairperson), Prof Gavin Maneveldt (Vice Chairperson), Ms Marguerite Bond-Smith, Mr Mervyn Burton, Dr Colin Johnson, Prof Aubrey Redlinghuis, Mr Paul Slack

For the purpose of this application, we have attached a copy of the letter sent to the Department of Mineral Resources dated 11 February 2016. Letters and notifications to the other departments were also sent on the 11th of February 2016. The notices to the surrounding landowners were issued on the 22nd of February 2016 and sent out accordingly. Given that the consultative notices were sent out over a period of 1 month, all comments received up until the 10th of April 2016 were taken into account.

There were no objections received during the public participation process and subsequently after getting all landowners of the Landowner Association to sign their notarial agreements and Memorandum of Agreements the Protected Environment was declared on 20 April 2018 with an erratum notice published on 25 May 2018 given that page 2 of the property list was omitted in the original declaration notice. These documents have also been attached for your information and records.

As required as part of the consultation process the Moutonshoek Protected Environment was presented to the Joint Planning Task Team (JPTT) on the 29th of September 2017.

The public participation process for the approval of the Management Plan was completed mid-March 2018 with notices having been published in the Sunday Times, City Press and Rapport on 11 February 2018. No objections to the Management Plan were received through these processes.

- 2. The site is located within the highly sensitive and already water stressed Verlorenvlei catchment. One of the major tributaries which feeds into the Verlorenvlei is the Krom Antonies River which is in the mining application study area. The impacts of the mining activities will extend beyond the area which will be directly transformed. The proposed area is located at the source of the Verlorenvlei, which is internationally recognised as a Ramsar site (one of 19 wetlands in South Africa which have been designated to be of international importance) and is one of the largest natural wetlands along the West Coast of South Africa. Based on the ecological importance of the Verlorenvlei system and recognising the duty South Africans have at a national level to protect and conserve the wetlands associated with the Ramsar site, all new activities within the Krom Antonies River valley should result in active upgrading and rehabilitation of the riverine ecosystems. Groundwater is also an important source of water for the Verlorenvlei and any additional activities which will reduce the amount of groundor surface water available or pose a serious risk of contamination should not be permitted. Agriculture is already highly dependent on groundwater due to limited surface flow and it is unlikely that additional uses can be accommodated.
- 3. Although a portion of the area that would be impacted directly by the proposed mining activities has largely been transformed by agricultural activities, there are still important areas supporting indigenous vegetation, including Leipoldtville Sand Fynbos, which is Endangered, Swartland Shale Renosterveld, which is Critically Endangered, Piketberg Quartz Succulent Shrubland which qualifies as Critically Endangered according to the latest analysis¹ conducted by CapeNature (only 11.7% of its original very small extent is remaining), Piketberg Sandstone Fynbos which is listed as Vulnerable, Cape Lowland Alluvial Vegetation, which is listed as Critically Endangered, and Cape Lowland Freshwater Wetlands. CapeNature does not support any further loss of any Endangered or Critically Endangered vegetation types.

¹ The 2016 assessment of habitat loss primarily utilized CapeNature's revised 2013/14 land cover product, as well as the 2010 Western Cape Biodiversity Framework land cover data. All land cover classes representing the outright loss of natural habitat (e.g. cultivated areas, forestry plantations, mines, dams, urban or built-up areas) or areas of severe degradation (e.g. pure invasive alien plant stands, significantly over-grazed or heavily eroded areas devoid of vegetative cover) were removed from the ecosystem map described above o create a remaining natural habitat layer. In addition, all areas falling within DAFF's 2007, 2013, or 2015 field crop boundary datasets were removed from the remnant layer described above.

The Western Cape Nature Conservation Board trades as CapeNature

Board Members: Prof Aubrey Redlinghuis (Chairperson), Dr Colin Johnson (Vice Chairperson), Mr David Frandsen, Dr Edmund February, Mr Elton Jefthas, Ms Francina du Bruyn, Mr Hoosain Kagee, Mr Johan van der Merwe, Adv. Mandla Mdiudlu, Mr Mark Botha, Ms Nomtha Dilima, Prof Sulaiman Gool

- 4. The Western Cape Biodiversity Spatial Plan has determined terrestrial and aquatic Critical Biodiversity Areas (CBAs) as well as Ecological Support Areas (ESAs) within and adjacent to the application area. The management objectives of these CBAs and ESAs are vital to consider in order to prevent ecosystem collapse and loss of ecosystem services.
- 5. Verlorenvlei supports at least 177 bird species including several Red Data Book species including, inter alia, Ludwig's Bustard, Black Stork, Black Harrier and the Secretary Bird. The Verlorenvlei system (which includes the Krom Antonies) also supports four indigenous freshwater fish species, of which three species have not been found anywhere else. These are the Endangered Verlorenvlei redfin (now part of the Pseudobarbus group), the Cape kurper (the Verlorenvlei population is genetically very distinct) and Cape Galaxias (two species, one genetically very distinct and restricted to the Verlorenvlei). The Krom Antonies River has a considerable number of critically endangered Verlorenvlei redfin in its upper reaches where the proposed mining footprint is located. Any mining activities that impact the river could cause extinction of this species which is completely endemic to this site. Although this area is degraded in certain areas, with environmentally sensitive farming practices and proper rehabilitation, this river could return to a good condition with a highly conservation worthy fish assemblage. The Verlorenvlei system is already under high levels of water stress, with fish and other water dependent biota confined to small pools in summer. The indigenous fish in these pools are very susceptible to changes in water quality and water temperature during these periods.
- 6. The Moutonshoek Valley supports a large number of threatened plant species and animal species from many phyla and it is impractical to list all of them in this letter. However, it must be noted that extensive work has already been undertaken in this area which has highlighted the ecological importance of the Moutonshoek Valley. Lists of species confirmed to be present can be found in the Management Plan for the Moutonshoek Protected Environment.
- 7. CapeNature would also like to draw your attention to the significant investment already made in projects and initiatives in this area. For example, the Working for Wetlands project which has already had millions of rand invested for clearing alien vegetation from the Verlorenvlei system. There are also a range of eco-tourism initiatives being developed and implemented within the Verlorenvlei system, which are dependent on the long-term functioning of the wetland system. Should mining activities go ahead, this would almost certainly negate these positive efforts. Even before the area was declared as a Protected Environment, it formed part of the Greater Cederberg Biodiversity Corridor, which aims to conserve and restore the unique biodiversity of this region and encourage sustainable land use practices.
- 8. CapeNature was not aware that a prospecting right had been awarded for this area. No notifications were received regarding any application for prospecting since 2010. The last letter we submitted with regard to a prospecting application in Moutonshoek valley was to DMR on 17th of June 2010. As a commenting authority we should have been notified and given the opportunity to provide information on the biodiversity importance of the site and raise concerns prior to the prospecting right being issued.

Conclusion:

- 9. The proposed mining activities pose direct and indirect threats to biodiversity and ecological infrastructure found in the Moutonshoek Valley and the Verlorenvlei catchment. CapeNature is of the opinion that the proposed mining activities and associated impacts such as an increase in population (which will bring with it the need for additional roads, water supply, sewage and waste disposal) poses a high level of risk to the terrestrial and aquatic ecosystems in the area and their functioning and high negative irreversible impacts will occur if mining is authorised.
- 10. Furthermore, the mining site is located in the centre of the declared Moutonshoek Protected Environment. The Protected Environment status of the Moutonshoek area is underpinned by the extremely high conservation importance and ecological sensitivity of the area. The proposed mining activities are in direct conflict with the management objectives of the Moutonshoek Protected Environment.

The Western Cape Nature Conservation Board trading as CapeNature

Board Members: Prof Denver Hendricks (Chairperson), Prof Gavin Maneveldt (Vice Chairperson), Ms Marguerite Bond-Smith, Mr Mervyn Burton, Dr Colin Johnson, Prof Aubrey Redlinghuis, Mr Paul Slack

11. CapeNature therefore strongly objects to this application for mining within the Moutonshoek Protected Environment and urges that it not be given any further consideration.

CapeNature reserves the right to revise initial comments and request further information based on any additional information that may be received.

Yours sincerely

Dr Ernst HW Baard Executive Director: Biodiversity Support

The Western Cape Nature Conservation Board trades as CapeNature

Board Members: Prof Aubrey Redlinghuis (Chairperson), Dr Colin Johnson (Vice Chairperson), Mr David Frandsen, Dr Edmund February, Mr Elton Jefthas, Ms Francina du Bruyn, Mr Hoosain Kagee, Mr Johan van der Merwe, Adv. Mandla Mdludlu, Mr Mark Botha, Ms Nomtha Dilima, Prof Sulaiman Gool



postal

enquiries M Keys email date

Private Bag X29 Gatesville 7766 physical PGWC Shared Services Center Volstruis Streets Bridgetown 776 website www.capenature.co.za telephone +27 21 483 0157 mkeys@capenature.co.za reference 1/2/4/2/1 (Porterville) 11 February 2016

REGISTERED MAIL

The Director-General Department of Mineral Resources Private Bag X59 PRETORIA 0001

Dear Sir/Madam

INTENTION TO DECLARE THE MOUTONSHOEK PROTECTED ENVIRONMENT

STEWARDSHIP BACKGROUND

The Western Cape Nature Conservation Board uses the Conservation Stewardship Programme to achieve the conservation expansion of privately owned properties in the province.

This programme is a strategic approach to reaching biodiversity targets by ensuring that conservation-worthy sites on private owned land receive the appropriate levels of security. The ultimate goal of the Conservation Stewardship programme is to safeguard threatened habitats and to create secure biodiversity corridors within productive landscapes. These contractual arrangements with landowners form a part of CapeNature's protected area expansion strategy.

An application for the establishment of the Moutonshoek Protected Environment in terms of section 28(1) of the National Environmental Management: Protected Areas Act, No. 57 of 2003 was received in this office.

Approval was given by the Minster to commence formal procedures to declare the said protected environment.

The Western Cape Nature Conservation Board trading as CapeNature

Board Members: Prof Gavin Maneveldt (Chairperson), Mr Carl Lotter (Vice Chairperson), Mr Mervyn Burton, Prof Francois Hanekom, Dr Bruce McKenzie, Ms Merle McOmbring-Hodges, Adv Mandla Mdludlu, Mr Danie Nel, Prof Aubrey Redlinghuis, Mr Paul Slack

Subsequently a notice of intention to declare was published in English, Afrikaans and isiXhosa in the *Provincial Gazette* on 15 January 2016 under Notice Number 3/2016. A copy of the English notice setting out the property details is attached for your perusal.

In terms of section 33(1) of the above mentioned Act the matter must also be advertised in two national newspapers. Section 32 of the said Act furthermore states that a consultative and public participation process must be followed.

In view of the above mentioned your comments and recommendation regarding the said application would be appreciated.

If no reply is received within sixty (60) days of the date of this letter it will be accepted that there is no objection in respect of this application.

Yours faithfully,

CHIEF EXECUTIVE OFFICER



Western Cape Government • Wes-Kaapse Regering

Nr.

23

15

PROVINCE OF WESTERN CAPE

Provincial Gazette

7553

Friday, 15 January 2016

Registered at the Post Office as a Newspaper

CONTENTS

(*Reprints are obtainable at Room M21, Provincial Legislature Building, 7 Wale Street, Cape Town 8001.)

No. Page

Provincial Notices

Western Cape Government: Call for Comments on the Draft Western Cape Coastal Management Programme.... Western Cape Nature Conservation Board: Notice 2 3

Tenders:

Notices.....

ŀ

Local Authorities

Beaufort West Municipality: Proposed Alienation and		
Rezoning	21	
Dergitvici ividincipality, Dratt integrated		
Zoning Scheme By-Law	17	
Bitou Municipality: Rezoning	25	
blou Municipality: Rezoning and Subdivision	45	
Bitou Municipality: Rezoning, Subdivision and		
Departure	46	
Bitou Municipality: Rezoning	32	
Bilou Municipality: Rezoning	32	
City of Cape Town (Southern District). Closure	24	
City of Cape Town (Tygerberg District). Removal of	24	
Restrictions, Consolidation and Rezoning	39	
City of Cape Iown (Tygerberg District): Rezoning Deporture	55	
Consent and Amendment	40	
Garden Koule Blosphere Reserve	33	
George Municipality: Consent Use	23	
George Municipality: Removal of Restrictions and	2.5	
Rezoning	27	
George Municipality: Removal of Restrictions,	37	
Subdivision and Departure	20	
George Municipality: Rezoning and Departure	38	
George Municipality: Rezoning and Lease/Encroachment	47	
Agreement	0.00	
Agreement	43	
George Municipality: Rezoning	41	
Hessequa Municipality: Consent Use	22	
Hessequa Municipality: Consolidation and Consent Use	16	
Hessequa Municipality: Rezoning and Departure	15	
Hessequa Municipality: Rezoning, Subdivision and		
Departure	36	
Kannaland Municipality: Closure	34	ļ

PROVINSIE WES-KAAP

Provinsiale Koerant

7553

Vrydag, 15 Januarie 2016

As 'n Nuusblad by die Poskantoor Geregistreer

INHOUD

(*Herdrukke is verkrygbaar by Kamer M21, Provinsiale Wetgewing-gebou. Waalstraat 7, Kaapstad 8001.)

Bladsy

15

Provinsiale Kennisgewings

2	Wes-Kaapse Regering: Versoek om Kommentaar op die	
	Konsep wes-Kaapse Kusbestuursprogram	2
3	Wes-Kaapse Natuurbewaringsraad: Kennisgewing	

Tenders:

Kennisgewings

Plaaslike Owerhede

Beaufort-Wes Munisipaliteit: Voorgestelde Vervreemding en	
nersoning	21
Bergrivier Munisipaliteit: Voorlopige Geïntegreerde	21
Soneringskema Verordening	17
Bhou Munisipanien. Hersonering	25
Blou Munisipaliteit: Hersonering en Onderverdeling	45
Bitou Munisipaliteit: Hersonering, Onderverdeling en	43
AIWVKINg	40
Bitou Munisipaliteit: Hersonering	46
Ditou Mullisipalitell: Hersonering	32
Stad Kaapstad (Suidelike Distrik): Sluiting	32
Stad Kaapstad (Tygerberg-Distrik): Opheffing van Beperkings,	24
Konsolidasie en Hersonering	20
Stad Kaapstad (Tygerberg-Distrik): Hersonering Afwalting	39
vergunning en Wysiging	40
Tuinroete Biosfeerreservaat	40
George Munisipaliteit: Vergunningsgebruik	33
George Munisipaliteit: Opheffing van Beperkings en	23
nersonering	27
George Munisipaliteit: Opheffing van Beperkings,	37
Onderverdeling en Afwyking	20
George Munisipaliteit: Hersonering en Afwyking	38
George Munisipaliteit: Hersonering en Huur/Oorskrydings-	47
ooreenkoms	10
George Munisipaliteit: Hersonering	43
Hessequa Munisipaliteit: Vergunningsgebruik	41
Hessequa Munisipaliteit: Konsolidasie en Vergunningsgebruik	22
Hessequa Munisipaliteit: Hersonering en Afwyking	16
Hessequa Munisipaliteit: Hersonering. Onderverdeling en	15
Alwyking	24
Kannaland Municipality: Closure (English Only)	36
party, crosure (English Olly)	34

(Continued on page 92)

(Vervolg op bladsy 92)

LS. 2/2016

15 kweyoMqungu 2016

3

ISIMEMO SOVAKALISO-ZIMVO NGENKQUBO YOLAWULO LWAMANXWEME IWestern Cape Coastal Management Programme EOULUNOWAYO

Mna, Anton Bredell, uMphathiswa weSebe kaRhulumente woMmandla, iMicimbi yokuSingqongileyo noCwangciso loPhuhliso eNtshona Koloni. ngokwenjenje ndikhupha iSaziso seNjongo yam yokwamkela inkqubo yolawulo lwamanxweme iWestern Cape Coastal Management Programme (WCCMP) ngokwemiqathango yoMthetho weSizwe iNational Environmental Management: Amended Integrated Coastal Management Act (uMthetho Nomb. 36 ka-2014), kunye nenkqubo kazwelonke yolawulo lwamanxweme iNational Coastal Management Programme, yaye ngaxeshanye ndikhupha isibhengezo esisisimemo sokuba ozivayo eluntwini avakalise uluvo kwakhe ngayo le nkqubo iqulunqwayo iyiWestern Cape Coastal Management Programme.

I-WCCMP equlunqwayo ifumaneka kwiwebhusayithi kaRhulumente weNtshona Koloni ethi: eadp.westerncape.gov.za okanye kwiwebhusayithi yeRoyal HaskoningDHV ethi: www.rhdhv.co.za/pages/services/environmental/current-projects.php. Kanti, umntu angafumana iikopi ezimbini kwezi ndawo zilandelayo:

kuMasipala weSithili soNxweme lweNtshona, 58 Long Street, eMoorreesburg kuMasipala wase-Overberg. 26 Long Street, eBredasdorp kuMasipala weSithili sase-Eden, 54 York Street, eGeorge kwi-DEA&DP: 1 Dorp Street, eKapa

Ukongeza, kuza kubanjwa neentlanganiso zisedlangalala eziza kube zichophele kwalo mbandela we-WCCMP esaqulunqwayo kwezi ndawo zilandelayo zikwezi dolophu zingezantsi:

eKapa: 25 kweyoMqungu 2016, 16:00 – 18:00 Indawo: Igumbi leeNgxoxo leBhunga: 44 Wale Street, eKapa	eMoorreesburg 26 kweyoMqungu 2016, 16:00 – 18:00 Indawo: Igumbi leeNgxoxo leBhunga: 58 Long Street, eMoorreesburg	eBredasdorp: 27 kweyoMqungu 2016, 16:00 – 18:00 Indawo: Igumbi leeNgxoxo leBhunga 26 Long Street, eBredasdorp	eGeorge: 28 kweyoMqungu 2016 16:00 – 18:00 Indawo: Iholo yeDolophu yeaseGeorge: Cnr of Gale & Progress Street, eGeorge
--	--	--	---

Abantu bayacelwa ukuba izimvo zabo ezibhaliweyo bazithumele kuMphathiswa zingaphelanga iintsuku ezingamashumi amathathu (-30) emva kokupapashwa kwesaziso kwiGazethi, ngezi dilesi zingezantsi zilandelayo:

Ngokuziposela apha: Royal HaskoningDHV

Igama loza kuzamkela: Rafeeqah Alexander PO Box 5195 Tyger Valley 7536

Nge-imeyili: wccmp@westerncape.gov.za: okanye rafeeqah.alexander@rhdhv.com

Yonke imibuzo ephathelene nale-WCCMP iqulunqwayo mayibhekiswe kuNksz Rafeeqah Alexander ngokumtsalela kule nombolo yomnxeba (021) 936 7657.

P.N. 3/2016

15 January 2016

WESTERN CAPE NATURE CONSERVATION BOARD

NOTICE

PROVINCE OF THE WESTERN CAPE

NATIONAL ENVIRONMENTAL MANAGEMENT: PROTECTED AREAS ACT, 57 OF 2003: INTENTION TO DECLARE THE MOUTONSHOEK PROTECTED ENVIRONMENT

I. Anton Bredell. in my capacity as Provincial Minister of Local Government, Environmental Affairs and Development Planning in the Western Cape, under section 33(1)(a) of the National Environmental Management: Protected Areas Act, 57 of 2003, hereby give notice that:-

(a) I intend declaring a protected environment on the properties as indicated in the Schedule.

(b) I invite members of the public to submit written representations on or objections to the proposed declaration within 60 days from the date of this notice to the following address;

The Chief Executive Officer CapeNature Private Bag X29 Gatesville 7766

Attention: Ms. M Keys Email: mkeys@capenature.co.za

Signed at Cape Town this 3rd day of December 2015.

MR A BREDELL, MINISTER OF LOCAL GOVERNMENT, ENVIRONMENTAL AFFAIRS AND DEVELOPMENT PLANNING

SCHEDULE

Owners	Name of Protected Environment	Description of Property
Little Swift Investments 56 (Pty) Ltd. Reg. No. 2004/002322/07	Moutonshoek Protected Environment	Portion 1 of the Farm Piketberg No. 297, situated in the Bergrivier Municipality, Division Piketberg, Western Cape Province. In extent: 175,3849 (One Hundred and Seventy Five comma Three Eight Four Nine) hectares held by Tille Deed No. T113120/ 2004. The property is situated 53km north of Piketberg, in the south-eastern sector of the Krom Antonies River Valley. The R366 is located approximately 10km north of the property.
Karsten Boerdery Proprietary Limited Reg. No. 2005/033870/07	Moutonshoek Protected Environment	Remaining extent of Portion 2 (Krom Vlei) of the Farm Namaquasfontein No. 76, situated in the Bergrivier Municipality. Division Piketberg, Western Cape Province. In extent: 547,2682 (Five Hundred and Forty Seven comma Two Six Eight Two) hectares, held by Title Deed No. T28610/2014. The property is situated 53km north of Piketberg. in the south-eastern sector of the Krom Antonies River Valley. The R366 is located approximately 12km north of the property.
Karten Boerdery Proprietary Limited Reg. No. 2005/033870/07	Moutonshoek Protected Environment	Portion 5 (a portion of portion 1) of the Farm Wilgenhoutdrift No. 48, situated in the Bergrivier Municipality, Division Piketberg, Western Cape Province. In extent: 654,6773 (Six Hundred and Fifty Four comma Six Seven Seven Three) hectares, held by Title Deed No. T24542/2012. The property is situated 53km north of Piketberg. in the south-eastern sector of the Krom Antonies River Valley. The R366 is located approximately 12km north of the property.
Karsten Boerdery Proprietary Limited Reg. No. 2005/033870/07	Moutonshoek Protected Environment	Portion 13 of the Farm Namaquasfontein No. 76, situated in the Bergrivier Municipality, Division Piketberg, Western Cape Province. In extent: 38,1820 (Thirty Eight comma One Eight Two Zero) hectares, held by Title Deed No. T31560/2015. The property is situated 53km north of Piketberg, in the south-eastern sector of the Krom Antonies River Valley. The R366 is located approximately 12km north of the property.
Windheuwel Trust Reg. No. IT3775/99	Moutonshoek Protected Environment	Remaining extent of Portion 1 (Moutons Hoek) of the Farm Namaquasfontein No. 76, situated in the Bergrivier Municipality, Division Piketberg, Western Cape Province. In extent: 456,7671 (Four Hundred and Fifty Six comma Seven Six Seven One) hectares and held by Title Deed No. T12161/2014. The property is situated 53km north of Piketberg, in the south-eastern sector of the Krom Antonies River Valley. The R366 is located approximately 10km north of the property.
Windheuwel Trust leg. No. IT3775/99	Moutonshoek Protected Environment	Portion 1 (Scheppie Sous) of the Farm No. 77, situated in the Bergrivier Municipality. Division Piketberg, Western Cape Province. In extent: 284,2016 (Two Hundred and Eighty Four comma Two Zero One Six) hectares and held by Title Deed No. T12161/2014. The property is situated 53km north of Piketberg. in the south-eastern sector of the Krom Antonies River Valley. The R366 is located approximately 10km north of the property.
Vindheuwel Trust eg. No. IT3775/99	Moutonshoek Protected Environment	Remaining extent of the Farm No. 78, situated in the Bergrivier Municipality. Division Piketberg, Western Cape Province. In extent: 495,0977 (Four Hundred and Ninety Five comma Zero Nine Seven Seven) hectares and held by Title Deed No. T12161/ 2014. The property is situated 53km north of Piketberg, in the south-eastern sector of the Krom Antonies River Valley. The R366 is located approximately 10km north of the property.

Windheuwel Trust Reg. No. IT3775/99	Moutonshoek Protected Environment	Remaining extent of Portion 3 (Wildebosch Drift) of the Farm Wilgenhoutdrift No. 48, situated in the Bergrivier Municipality, Division Piketberg, Western Cape Province. In extent: 798,6170 (Seven Hundred and Ninety Eight comma Six One Seven Zero) hectares and held by Title Deed No. T41751/ 2000. The property is situated 53km north of Piketberg, in the south-eastern sector of the Krom Antonies River Valley. The R366 is located approximately 10km north of the property.
H L Coetzee Trust Reg. No. IT8050/2005	Moutonshoek Protected Environment	Remaining extent of Farm Piketberg No. 297, situated in the Bergrivier Municipality, Division Piketberg, Western Cape Province. In extent: 498,7449 (Four Hundred and Ninety Eight comma Seven Four Four Nine) hectares and held by Title Deed No. T39811/2009. The property is situated 53km north of Piketberg, in the south-eastern sector of the Krom Antonies River Valley. The R366 is located approximately 12km north of the property.
H L Coetzee Trust Reg. No. IT8050/2005	Moutonshoek Protected Environment	Portion 5 (a portion of portion 4) of the Farm Zebra Mount No. 75, situated in the Bergrivier Municipality, Division Piketberg, Western Cape Province. In extent: 531,3964 (Five Hundred and Thirty One comma Three Nine Six Four) hectares and held by Title Deed No. 771585/2011. The property is situated 53km north of Piketberg, in the south-eastern sector of the Krom Antonies River Valley. The R366 is located approximately 12km north of the property.
H L Coetzee Trust Reg. No. IT8050/2005	Moutonshoek Protected Environment	Remaining extent of Portion 11 (a portion of portion 7) of the Farm Namaquasfontein No. 76, situated in the Bergrivier Municipality, Division Piketberg, Western Cape Province. In extent: 94. 0873 (Ninety Four comma Zero eight Seven Three) hectares and held by Title Deed No. T63289/ 2013. The property is situated 53km north of Piketberg, in the south-eastern sector of the Krom Antonies River Valley. The R366 is located approximately 12km north of the property.
Sitella Investments (Pty) Ltd Reg. No. 1997/002594/07	Moutonshoek Protected Environment	Remaining extent of the Farm Ezelfontein No. 47, situated in the Bergrivier Municipality, Division Piketberg, Western Cape Province. In extent: 244, 3042 (Two Hundred and Forty Four comma Three Zero Four Two) hectares and held by Title Deed No. T78304/2003. The property is situated 53km north of Piketberg, in the south-eastern sector of the Krom Antonies River Valley. The R366 is located approximately 6km north of the property.
Sitella Investments (Pty) Ltd Reg. No. 1997/002594/07	Moutonshoek Protected Environment	Portion 4 (a portion of portion 1) of the Farm Ezelfontein No. 47, situated in the Bergrivier Municipality, Division Piketberg, Westem Cape Province. In extent: 285,1462 (Two Hundred and Eighty Five comma One Four Six Two) hectares and held by Title Deed No. T78304/2003. The property is situated 53km north of Piketberg, in the south-eastern sector of the Krom Antonies River Valley. The R366 is located approximately 6km north of the property.
Sitella Investments (Pty) Ltd Reg. No. 1997/002594/07	Moutonshoek Protected Environment	Portion 5 of the Farm Ezelfontein No. 47, situated in the Bergrivier Municipality, Division Piketberg, Western Cape Province. In extent: 26,8961 (Twenty Six comma Eight Nine Six One) hectares and held by Title Deed No. T78304/2003. The property is situated 53km north of Piketberg, in the south-eastern sector of the Krom Antonies River Valley. The R366 is located approximately 6km north of the property.

Sitella Investments (Pty) Ltd Reg. No. 1997/002594/07	Moutonshoek Protected Environment	Portion 8 (Hamerkop) of the Farm Ezelfontein No. 47, situated in the Bergrivier Municipality. Division Piketberg, Western Cape Province. In extent: 214,7039 (Two Hundred and Fourteen comma Seven Zero Three Nine) hectares and held by Title Deed No. T78304/2003. The property is situated 53km north of Piketberg, in the south-eastern sector of the Krom Antonies River Valley. The R366 is located approximately 6km north of the property.
Sitella Investments (Pty) Ltd Reg. No. 1997/002594/07	Moutonshoek Protected Environment	Farm Wilgerbosdrift No. 51, situated in the Bergrivier Municipality, Division Piketberg, Western Cape Province. In extent: 901,5078 (Nine Hundred and One comma Five Zero Seven Eight) hectares and held by Title Deed No. T27399/1998. The property is situated 53km north of Piketberg, in the south-eastern sector of the Krom Antonies River Valley. The R366 is located approximately 6km north of the property.
Jacobus Johannes Smit	Moutonshoek-Protected Environment	Remaining extent of Portion 2 (Konkelbosch) of the Farm Wilgenhoutdrift No. 48, situated in the Bergrivier Municipality, Division Piketberg, Western Cape Province. In extent: 341,9876 (Three Hundred and Forty One comma Nine Eight Seven Six) hectares and held by Title Deed No. T15104/1987. The property is situated 53km north of Piketberg, in the south-eastern sector of the Krom Antonies River Valley. The R366 is located approximately 9km north of the property.
Hermanus Engelbrecht Smit	Moutonshoek-Protected Environment	Remaining extent of the Farm Namaquasfontein No. 76, situated in the Bergrivier Municipality. Division Piketberg, Western Cape Province. In extent: 245,7302 (Two Hundred and Forty Five comma Seven Three Zero Two) hectares and held by Title Deed No. T25126/1966. The property is situated 53km north of Piketberg, in the south-eastern sector of the Krom Antonies River Valley. The R366 is located approximately 12km north of the property.
Riviera Trust Reg. No. IT3773/99	Moutonshoek-Protected Environment	Portion 6 (a portion of portion 2) of the Farm Wilgenhoutdrift No. 48, situated in the Bergrivier Municipality, Division Piketberg, Western Cape Province. In extent: 415.0326 (Four Hundred and Fifteen comma Zero Three Two Six) hectares and held by Title Deed No. T42211/2000. The property is situated 53km north of Piketberg, in the south-eastern sector of the Krom Antonies River Valley. The R366 is located approximately 10km north of the property.
David Farrel Rothquel	Moutonshoek-Protected Environment	Remaining extent of Portion 7 (a portion of portion 2) of the Farm Namaquasfontein No. 76, situated in the Bergrivier Municipality, Division Piketberg, Western Cape Province. In extent: 94.5075 (Ninety Four comma Five Zero Seven Five) hectares and held by Title Deed No. T7484/2014. The property is situated 53km north of Piketberg, in the south-eastern sector of the Krom Antonies River Valley. The R366 is located approximately 13km north of the property.
Namaquasfontein Boerdery Trust Reg. No. IT6110/96	Moutonshoek-Protected Environment	Portion 4 of the Farm Namaquasfontein No. 76, situated in the Bergrivier Municipality, Division Piketberg, Western Cape Province. In extent: 491,6499 (Four Hundred and Ninety One comma Six Four Nine Nine) hectares and held by Title Deed No. T54409/1998. The property is situated 53km north of Piketberg, in the south-eastern sector of the Krom Antonies River Valley. The R366 is located approximately 11km north of the property.

Namaquasfontein Boerdery Trust Reg. No. IT6110/96	Moutonshoek-Protected Environment	Portion 5 (Scholzdrift) of the Farm Namaquasfontein No. 76, situated in the Bergrivier Municipality, Division Piketberg Western Cape Province. In extent: 245,8265 (Two Hundred and Forty Five comma Eight Two Six Five) hectares and held by Title Deed No. T20378/1999. The property is situated 53km north of Piketberg, in the south-eastern sector of the Krom Antonies River Valley. The R366 is located approximately 11km north of the property.
Namaquafontein 297 (Pty) Ltd Reg. No. 2009/006012/07	Moutonshoek Protected Environment	Portion 21 of the Farm Namaquasfontein No. 76, situated in the Bergrivier Municipality, Division Piketberg, Western Cape Province. In extent: 256,6314 (Two Hundred and Fifty Six comma Six Three One Four) hectares and held by Title Deed No, T12500/2012. This property is situated 53km north of Piketberg, in the south eastern section of the Krom Antonies River Vally. The R366 is located approximately 13km north of the property.

P.K. 3/2016

15 Januarie 2016

WES-KAAPSE NATUURBEWARINGSRAAD

KENNISGEWING

PROVINSIE WES-KAAP

WET OP NASIONALE OMGEWINGSBESTUUR: BESKERMDE GEBIEDE, 57 VAN 2003: VOORNEME OM DIE MOUTONSHOEK AS BESKERMDE OMGEWING TE VERKLAAR

Ek, Anton Bredell, Provinsiale Minister van Plaaslike Regering, Omgewingsake en Ontwikkelingsbeplanning van die Wes-Kaap, handelend ingevolge artikel 33(1)(a) van die Wet op Nasionale Omgewingsbestuur: Beskermde Gebiede, No. 57 van 2003, gee hiermee kennis dat:---

(a) Ek van voorneme is om 'n beskermde omgewing te verklaar op die eiendomme soos aangedui in die Skedule.

(b) Ek lede van die publiek uitnooi om skriftelike vertoë te rig oor of beswaar aan te teken teen die voorgestelde verklaring binne 60 dae vanaf die datum van hierdie kennisgewing en dit by die volgende adres in te dien:

Die Hoof-Uitvoerende Beampte apeNature Privaatsak X29 Gatesville 7766

Vir aandag: Me. M Keys Epos: mkeys@capenature.co.za

Geteken te Kaapstad hierdie 3de dag van Deseber 2015.

MNR. A BREDELL, MINISTER VAN PLAASLIKE REGERING, OMGEWINGSAKE EN ONTWIKKELINGSBEPLANNING

SKEDULE

Eienaar	Naam van Beskermde Omgewing	Beskrywing van Eiendom/me
Little Swift Investments 56 (Edms) Bpk. Reg. Nr. 2004/002322/07	Moutonshoek Beskermde Omgewing	Gedeelte 1 van die Plaas Piketberg Nr. 297, geleë in die Bergrivier Munisipaliteit, Afdeling Piketberg, Provinsie Wes-Kaap, groot: 175.3849 (Een Honderd Vyf en Sewentig komma Drie Agt Vier Nege) hektaar. Gehou kragtens Titelakte Nr. T113120/2004. Dié eiendom is geleë ongeveer 53km noord van Piketberg, in die suid-oostelike gedeelte van die Krom Antoniesrivier Vallei. Die R366 is geleë ongeveer 10km noord van die eiendom.
Karsten Boerdery Eiendoms Beperk Reg. Nr. 2005/033870/07	Moutonshoek Beskermde Omgewing	Restant van Gedeelte 2 (Krom Vlei) van die Plaas Namaquasfontein Nr. 76, geleë in die Bergrivier Munisipaliteit, Afdeling Piketberg, Provinsie Wes-Kaap, groot: 547,2682 (Vyf Honderd Sewe en Veertig komma Twee Ses Agt Twee) hektaar. Gehou kragtens Titelakte Nr. T28610/2014. Dié eiendom is geleë ongeveer 53km noord van Piketberg, in die suid-oostelike gedeelte van die Krom Antoniesrivier Vallei. Die R366 is geleë ongeveer 12km noord van die eiendom.



Western Cape Government • Wes-Kaapse Regering

PROVINCE OF WESTERN CAPE

Provincial Gazette

7916

Friday, 20 April 2018

Registered at the Post Office as a Newspaper

CONTENTS

(*Reprints are obtainable at Room M21, Provincial Legislature Building, 7 Wale Street, Cape Town 8001.)

No.		Page
	Proclamation	
3	West Coast District Municipality: Closure	270
	Provinsiale Kennisgewings	
55	Western Cape Education Department: Closure of Public School	271
56	Department of Environmental Affairs and Development Planning: Declaration of Moutonshoek	271
	Protected Environment	272
	Tenders:	
Not	ices	286
	Local Authorities	
	grivier Municipality: Consent Use and Removal of	
Bito	estrictions u Municipality: Municipal Planning Tribunal:	286
A	ppointment of Members	295
Bito	u Municipality: Public Notice	296
	ede Valley Municipality: Removal of	
City	estrictions of Cape Town Metropolitan Municipality: Extension	295
City	f a Local State of Disaster of Cape Town Metropolitan Municipality: Extension of	295
	eclaration of a Local State of Disaster	295
	of Cape Town: Deletion of Condition	301
City	of Cape Town (Blaauwberg District): Closure	300
City	of Cape Town: Deletion and Amendment of Condition	300
City	of Cape Town: Deletion of Restriction	298
City	of Cape Town: Municipal Planning By-Law	299
City	of Cape Town: Removal of Condition	293
City	of Cape Town: Removal of Condition	296
	of Cape Town: Removal of Condition	295
Drak	censtein Municipality: Removal of Restrictions	200

PROVINSIE WES-KAAP

Provinsiale Koerant

7916

Vrydag, 20 April 2018

As 'n Nuusblad by die Poskantoor Geregistreer

INHOUD

(*Herdrukke is verkrygbaar by Kamer M21, Provinsiale Wetgewing-gebou, Waalstraat 7, Kaapstad 8001.)

Nr.	Bladsy
Proklamasie	
3 Weskus Distriksmunisipaliteit: Sluiting	270
Provinsiale Kennisgewings	
55 Wes-Kaapse Onderwysdepartement: Sluiting van Openbare Skool	271
56 Departement van Omgewingsake en Ontwikkelingsbeplanning: Verklaring van Moutonshoek	
Beskermde Ömgewing	276
renders.	
Kennisgewings	286
Plaaslike Owerhede	
Bergrivier Munisipaliteit: Vergunningsgebruik en Opheffing	
van Beperkings	286
Bitou Munisipaliteit: Municipal Planning Tribunal:	200
Appointment of Members (English only)	295
Bitou Munisipaliteit: Publieke Kennisgewing	296
Breedevallei Munisipaliteit: Removal of	
Restrictions (English only) Stad Kaapstad Metropolitaanse Munsipaliteit: Extension	295
of a Local State of Disaster (English only)	295
Stad Kaapstad Metropolitaanse Munsipaliteit: Extension of	295
Declaration of a Local State of Disaster (English only)	295
Stad Kaapstad: Skrapping van Voorwaarde	301
Stad Kaapstad (Blaauwberg-Distrik): Sluiting	300
Stad Kaapstad: Skrapping en Wysiging van Voorwaarde	300
Stad Kaapstad: Skrapping van Beperking	298
Stad Kaapstad: Verordening op Munisipale Beplanning	299
Stad Kaapstad: Opheffing van Voorwaarde	293
Stad Kaapstad: Opheffing van Voorwaarde	296
Stad Kaapstad: Removal of Condition (English only)	295

Drakenstein Munisipaliteit: Opheffing van Beperkings.....

299

PROVINCIAL NOTICE

20 April

DEPARTMENT OF ENVIRONMENTAL AFFAIRS AND DEVELOPMENT PLANNING

NATIONAL ENVIRONMENTAL MANAGEMENT: PROTECTED AREAS ACT, 2003 (ACT 57 OF 2003)

DECLARATION OF MOUTONSHOEK PROTECTED ENVIRONMENT

I, Anton Bredell, Provincial Minister of Local Government, Environmental Affairs and Development Planning in the Western Cape, under section 28(1)(a)(i) of the National Environmental Management: Protected Areas Act, 2003 (Act 57 of 2003), declare a protected environment on:

- Portion 1 of the Farm Piketberg No. 297, situated in the Bergrivier Municipality, Division Piketberg, Western Cape Province; In extent: 175,3849 (One Hundred and Seventy-Five comma Three Eight Four Nine) hectares; Held by Title Deed No. T113120/2004;
- Remaining extent of Portion 1 (Moutons Hoek) of the Farm Namaquasfontein No. 76, situated in the Bergrivier Municipality, Division Piketberg, Western Cape Province; In extent: 456,7671 (Four Hundred and Fifty-Six comma Seven Six Seven One) hectares; Held by Title Deed No. T12161/2014;
- Portion 1 (Scheppie Sous) of the Farm No. 77, situated in the Bergrivier Municipality, Division Piketberg, Western Cape Province; In extent: 284,2016 (Two Hundred and Eighty-Four comma Two Zero One Six) hectares; Held by Title Deed No. T12161/2014;
- Remaining extent of the Farm No. 78, situated in the Bergrivier Municipality, Division Piketberg, Western Cape Province; In extent: 495,0977 (Four Hundred and Ninety-Five comma Zero Nine Seven Seven) hectares; Held by Title Deed No. T12161/2014;
- Remaining extent of Portion 3 (Wildebosch Drift) of the Farm Wilgenhoutdrift No. 48, situated in the Bergrivier Municipality, Division Piketberg, Western Cape Province; In extent: 798,6170 (Seven Hundred and Ninety-Eight comma Six One Seven Zero) hectares; Held by Title Deed No. T41751/2000;

- Farm Wilgerbosdrift No. 51, situated in the Bergrivier Municipality, Division Piketberg, Western Cape Province; In extent: 901,5078 (Nine Hundred and One comma Five Zero Seven Eight) hectares; Held by Title Deed No. T27399/1998;
- Remaining extent of Portion 2 (Konkelbosch) of the Farm Wilgenhoutdrift No. 48, situated in the Bergrivier Municipality, Division Piketberg, Western Cape Province; In extent: 341,9876 (Three Hundred and Forty-One comma Nine Eight Seven Six) hectares; Held by Title Deed No. T15104/1987;
- Remaining extent of the Farm Namaquasfontein No. 76, situated in the Bergrivier Municipality, Division Piketberg, Western Cape Province; In extent: 245,7302 (Two Hundred and Forty-Five comma Seven Three Zero Two) hectares; Held by Title Deed No. T25126/1966;
- Portion 6 (a portion of Portion 2) of the Farm Wilgenhoutdrift No. 48, situated in the Bergrivier Municipality, Division Piketberg, Western Cape Province; In extent: 415,0326 (Four Hundred and Fifteen comma Zero Three Two Six) hectares; Held by Title Deed No. T42211/2000;
- Remaining extent of Portion 7 (a portion of Portion 2) of the Farm Namaquasfontein No. 76, situated in the Bergrivier Municipality, Division Piketberg, Western Cape Province; In extent: 94,5075 (Ninety-Four comma Five Zero Seven Five) hectares; Held by Title Deed No. T45766/2017;
- Portion 4 of the Farm Namaquasfontein No. 76, situated in the Bergrivier Municipality, Division Piketberg, Western Cape Province; In extent: 491,6499 (Four Hundred and Ninety-One comma Six Four Nine Nine) hectares; Held by Title Deed No. T54409/1998;
- Portion 5 (Scholzdrift) of the Farm Namaquasfontein No. 76, situated in the Bergrivier Municipality, Division Piketberg Western Cape Province; In extent: 245,8265 (Two Hundred and Forty-Five comma Eight Two Six Five) hectares; Held by Title Deed No. T20378/1999; and

 Portion 21 of the Farm Namaquasfontein No. 76, situated in the Bergrivier Municipality, Division Piketberg, Western Cape Province; In extent: 256,6314 (Two Hundred and Fifty-Six comma Six Three One Four) hectares; Held by Title Deed No, T12500/2012.

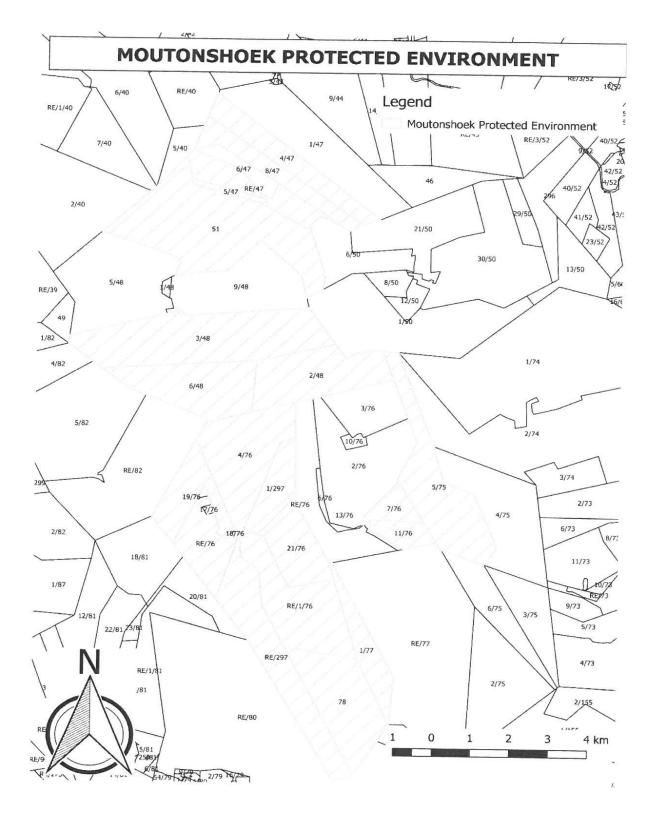
I assign the name "Moutonshoek Protected Environment" to the protected area, of which the boundaries are reflected on the map as set out in the Schedule.

The approved Surveyor-General diagrams in respect of the properties which comprise the Moutonshoek Protected Environment, with numbers 3328/2004, 1455/1898, A3579/1928, 1040/1993, 1454/1898, 2068/1901, 91/1869, 2229/1909, 3327/2004, 4934/1953, 7370/1959, 494/1839, A3608/1930, 3005/1951, A3607/1930, A3951/1931, 1143/1965, 2228/1909, 3053/1938, 5062/1938, A3129/1928, 3055/1938, 3054/1938 and 1249/2011, are available for inspection at CapeNature's head office, cnr. Bosduif and Volstruis Streets, Bridgetown, Athlone.

Signed at Cape Town this 9th day of April 2018.

A BREDELL PROVINCIAL MINISTER OF LOCAL GOVERNMENT, ENVIRONMENTAL AFFAIRS AND DEVELOPMENT PLANNING

SCHEDULE



P.N. 73/2018

25 May 2018

RECTIFICATION

CITY OF CAPE TOWN (TABLE BAY DISTRICT):

REMOVAL OF RESTRICTIONS ACT, 1967 (ACT 84 OF 1967)

Notice is hereby given that the Minister of Local Government, Environmental Affairs and Development Planning properly designated as competent authority in terms of paragraph (a) of State President Proclamation No. 160 of 31 October 1994, in terms of section 2(1) of the Removal of Restrictions Act, 1967 (Act 84 of 1967), and on application by the owner of Erf 5577, Gordons Bay, removes conditions I. B. 4 (a) and (b) all. B.4.(a) and (b) and 1V. B.4. (a) and (b) and amend conditions I. B. 4. (c), Ill.B.4. (c) and IV. B.4. (c), as contained in Deed of Transfer No. T. 45327 of 2004 to read as follow:

Condition I B. 4. (c): a maximum coverage of 50% will apply";

Provincial Notice No. P.N. 341/2016 dated 16 September 2016 is hereby withdrawn.

P.K. 73/2018 REGSTELLING

STAD KAAPSTAD (TAFELBAAI-DISTRIK):

WET OP OPHEFFING VAN BEPERKINGS, 1967 (WET 84 VAN 1967)

Kennis geskied hiermee dat die Minister van Plaaslike Bestuur, Omgewingsake en Ontwikkelingsbeplanning, behoorlik as bevoegde gesag ingevolge paragraaf (a) van Staatspresident Proklamasie Nr. 160 van 31 Oktober 1994, kragtens artikel 2(1) van die Wet op Opheffing van Beperkings, 1967 (Wet 84 van 1967), en op aansoek van die eienaar van Erf 5577, Gordonsbaai, hef voorwaardes . B. 4 (a) en (b), 111. B.4.(a) en (b) en IV. B.4. (a) en (b) en wysig voorwaardes I. B. 4. (c), 111.B.4. (c) en IV. B.4. (c), soos vervat in Transportakte Nr. T. 45327 en 2004, om as volg te lees:

Condition I B. 4. (c): a maximum coverage of 50% will apply";

Provinsiale Kennisgewing P.K. 341/2016 gedateer 6 September 2016 word hiermee teruggetrek.

ERRATUM

Please be advised that page 2 of Provincial Notice 56/2018 as published in the Western Cape *Provincial Gazette* 20 April 2018 was erroneously omitted during publication. The full English notice in respect of the said provincial notice appears hereunder:—

PROVINCIAL NOTICE

P.N. 74/2018

25 May 2018

DEPARTMENT OF ENVIRONMENTAL AFFAIRS AND DEVELOPMENT PLANNING

NATIONAL ENVIRONMENTAL MANAGEMENT: PROTECTED AREAS ACT, 2003 (ACT 57 OF 2003)

DECLARATION OF MOUTONSHOEK PROTECTED ENVIRONMENT

I, Anton Bredell, Provincial Minister of Local Government, Environmental Affairs and Development Planning in the Western Cape, under section 28(1)(a)(i) of the National Environmental Management: Protected Areas Act, 2003 (Act 57 of 2003), declare a protected environment on:

- Portion 1 of the Farm Piketberg No. 297, situated in the Bergrivier Municipality, Division Piketberg, Western Cape Province; In extent: 175, 3849 (One Hundred and Seventy-Five comma Three Eight Four Nine) hectares; Held by Title Deed No. T113120/2004;
- Remaining extent of Portion 1 (Moutons Hoek) of the Farm Namaquasfontein No. 76, situated in the Bergrivier Municipality, Division Piketberg, Western Cape Province; In extent: 456, 7671 (Four Hundred and Fifty-Six comma Seven Six Seven One) hectares; Held by Title Deed No. T12161/2014;
- Portion 1 (Scheppie Sous) of the Farm No. 77, situated in the Bergrivier Municipality, Division Piketberg, Western Cape Province; In extent: 284, 2016 (Two Hundred and Eighty-Four comma Two Zero One Six) hectares; Held by Title Deed No. T12161/2014;

- Remaining extent of the Farm No. 78, situated in the Bergrivier Municipality, Division Piketberg, Western Cape Province; In extent: 495, 0977 (Four Hundred and Ninety-Five comma Zero Nine Seven Seven) hectares; Held by Title Deed No. T12161/2014;
- Remaining extent of Portion 3 (Wildebosch Drift) of the Farm Wilgenhoutdrift No. 48, situated in the Bergrivier Municipality, Division Piketberg, Western Cape Province; In extent: 798, 6170 (Seven Hundred and Ninety-Eight comma Six One Seven Zero) hectares; Held by Title Deed No. T41751/2000;
- Remaining extent of Farm Piketberg No. 297, situated in the Bergrivier Municipality, Division Piketberg, Western Cape Province; In extent: 498, 7449 (Four Hundred and Ninety-Eight comma Seven Four Four Nine) hectares; Held by Title Deed No. T39811/2009;
- Portion 5 (a portion of Portion 4) of the Farm Zebra Mount No. 75, situated in the Bergrivier Municipality, Division Piketberg, Western Cape Province; In extent: 531, 3964 (Five Hundred and Thirty-One comma Three Nine Six Four) hectares; Held by Title Deed No. T71585/2011;
- Remaining extent of Portion 11 (a portion of portion 7) of the Farm Namaquasfontein No. 76, situated in the Bergrivier Municipality, Division Piketberg, Western Cape Province; In extent: 94, 0873 (Ninety-Four comma Zero Eight Seven Three) hectares; Held by Title Deed No. T63289/2013;
- Remaining extent of the Farm Ezelfontein No. 47, situated in the Bergrivier Municipality, Division Piketberg, Western Cape Province; In extent: 244, 3042 (Two Hundred and Forty-Four comma Three Zero Four Two) hectares; Held by Title Deed No. T78304/2003;
- Portion 4 (a portion of Portion 1) of the Farm Ezelfontein No. 47, situated in the Bergrivier Municipality, Division Piketberg, Western Cape Province; In extent: 285, 1462 (Two Hundred and Eighty-Five comma One Four Six Two) hectares; Held by Title Deed No. T78304/2003;

- Portion 5 of the Farm Ezelfontein No. 47, situated in the Bergrivier Municipality, Division Piketberg, Western Cape Province; In extent: 26, 8961 (Twenty Six comma Eight-Nine Six One) hectares; Held by Title Deed No. T78304/2003;
- Portion 8 (Hamerkop) of the Farm Ezelfontein No. 47, situated in the Bergrivier Municipality, Division Piketberg, Western Cape Province; In extent: 214, 7039 (Two Hundred and Fourteen comma Seven Zero Three Nine) hectares; Held by Title Deed No. T78304/2003;
- Portion 5 of the Farm Goergap No. 40, situated in the Bergrivier Municipality, Division Piketberg, Western Cape Province. In extent: 40, 0490 (Forty comma Zero Four Nine Zero) hectares and held by Title Deed No. T78304/2003;
- Farm Wilgerbosdrift No. 51, situated in the Bergrivier Municipality, Division Piketberg, Western Cape Province; In extent: 901, 5078 (Nine Hundred and One comma Five Zero Seven Eight) hectares; Held by Title Deed No. T27399/1998;
- Remaining extent of Portion 2 (Konkelbosch) of the Farm Wilgenhoutdrift No. 48, situated in the Bergrivier Municipality, Division Piketberg, Western Cape Province; In extent: 341, 9876 (Three Hundred and Forty-One comma Nine Eight Seven Six) hectares; Held by Title Deed No. T15104/1987;
- Remaining extent of the Farm Namaquasfontein No. 76, situated in the Bergrivier Municipality, Division Piketberg, Western Cape Province; In extent: 245, 7302 (Two Hundred and Forty-Five comma Seven Three Zero Two) hectares; Held by Title Deed No. T25126/1966;
- Portion 6 (a portion of Portion 2) of the Farm Wilgenhoutdrift No. 48, situated in the Bergrivier Municipality, Division Piketberg, Western Cape Province; In extent: 415, 0326 (Four Hundred and Fifteen comma Zero Three Two Six) hectares; Held by Title Deed No. T42211/2000;
- Remaining extent of Portion 7 (a portion of Portion 2) of the Farm Namaquasfontein No. 76, situated in the Bergrivier Municipality, Division Piketberg, Western Cape Province; In extent: 94, 5075 (Ninety-Four comma Five Zero Seven Five) hectares; Held by Title Deed No. T45766(2017;

- Portion 4 of the Farm Namaquasfontein No. 76, situated in the Bergrivier Municipality, Division Piketberg, Western Cape Province; In extent: 491, 6499 (Four Hundred and Ninety-One comma Six Four Nine Nine) hectares; Held by Title Deed No. T54409/1998;
- Portion 5 (Scholzdrift) of the Farm Namaquasfontein No. 76, situated in the Bergrivier Municipality, Division Piketberg Western Cape Province; In extent: 245, 8265 (Two Hundred and Forty-Five comma Eight Two Six Five) hectares; Held by Title Deed No. T20378/1999; and
- Portion 21 of the Farm Namaquasfontein No. 76, situated in the Bergrivier Municipality, Division Piketberg, Western Cape Province; In extent: 256, 6314 (Two Hundred and Fifty-Six comma Six Three One Four) hectares; Held by Title Deed No, T12500/2012.

I assign the name "Moutonshoek Protected Environment" to the protected area, of which the boundaries are reflected on the map as set out in the Schedule.

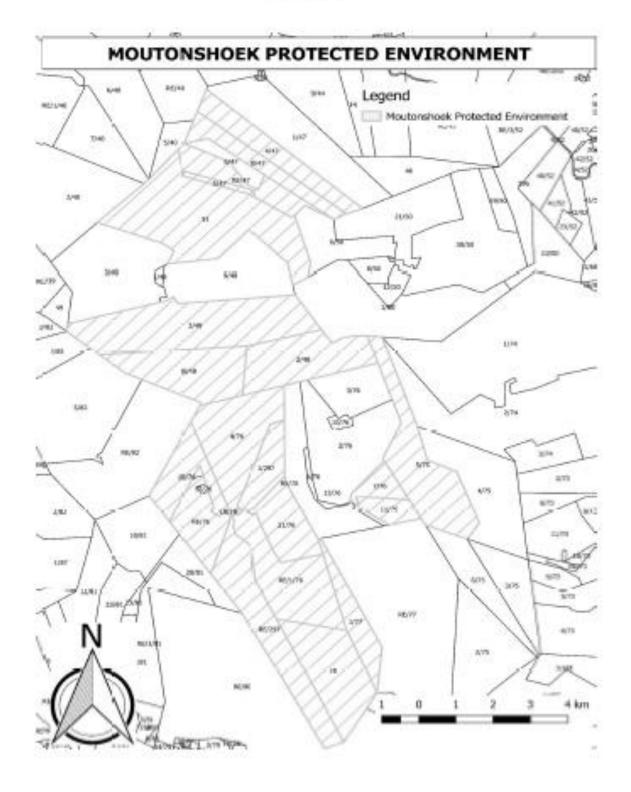
The approved Surveyor-General diagrams in respect of the properties which comprise the Moutonshoek Protected Environment, with numbers 3328/2004, 1455/1898, A3579/1928, 1040/1993, 1454/1898, 2068/1901, 91/1869, 2229/1909, 3327/2004, 4934/1953, 7370/1959, 494/1839, A3608/1930, 3005/1951, A3607/1930, A3951/1931, 1143/1965, 2228/1909, 3053/1938, 5062/1938, A3129/1928, 3055/1938, 3054/1938 and 1249/2011, are available for inspection at CapeNature's head office, cnr. Bosduif and Volstruis Streets, Bridgetown, Athlone.

Signed at Cape Town this 9th day of April 2018.

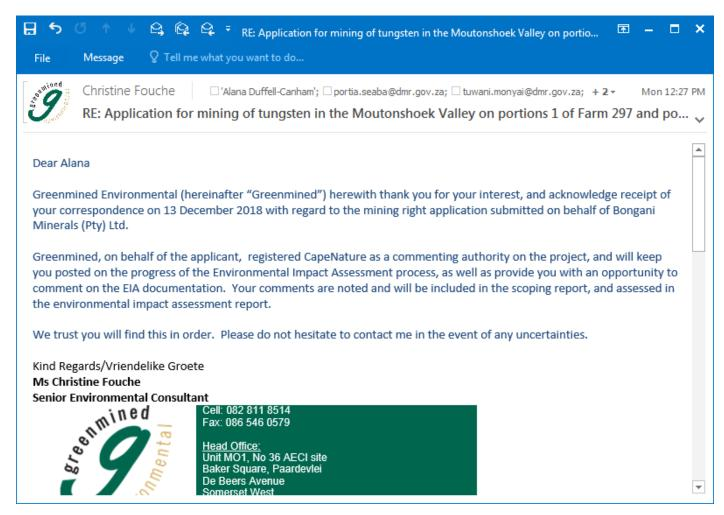
A BREDELL

PROVINCIAL MINISTER OF LOCAL GOVERNMENT, ENVIRONMENTAL AFFAIRS AND DEVELOPMENT PLANNING

SCHEDULE



PROOF OF RESPONSE TO CAPENATURE ON 7 JANUARY 2018

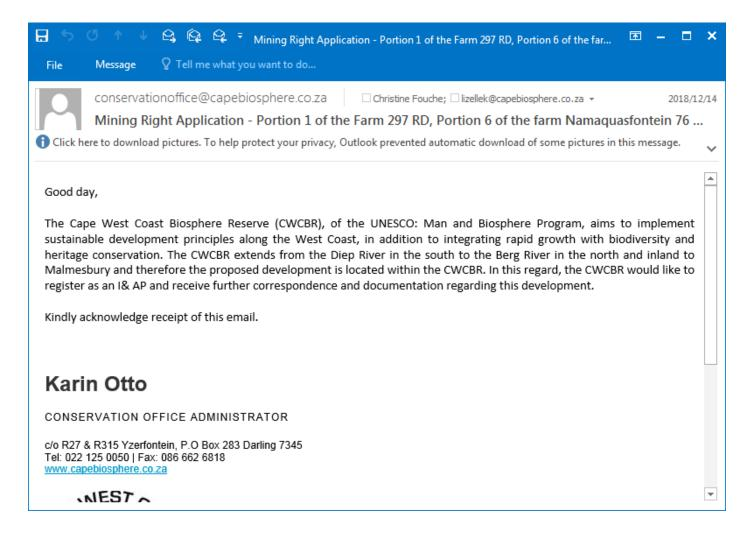


8 S			E: Application for mining of tu	ungsten in the M	loutonsho	ek Valley on portions 1 of Farm 297 and portions 6 and 21 of Fa	? 📧	- 🗆 ×
File	Report							
X Delete	Forward More	Move - E Rules - ConeNote	Mark Categorize Follow Unread • Up •	✓ Find Image: Related ▼ Image: Related ▼ Image: Related ▼	Zoom			
Delete	Respond	Move	Tags	Find	Zoom			~
From To	postmaster@w Christine Fouch	esterncape.gov.za e	3			Sent	Mon 2019/01	1/07 12:28 PM
Subject			ing of tungsten in the Mouton			of Farm 297 and portions 6 and 21 of Farm Namaquasfontein No. 76	- Backgroun	ld Information


Adri La Meyer

Subject: RE: Application for mining of tungsten in the Moutonshoek Valley on portions 1 of Farm 297 and portions 6 and 21 of Farm Namaquasfontein No. 76 -Background Information Document.

CORRESPONDENCE RECEIVED FROM CAPE WEST COAST BIOSPHERE ON 14 DECEMBER 2018



PROOF OF RESPONSE TO CAPE WEST COAST BIOSPHERE ON 7 JANUARY 2018



8 S	ଏ ↑ ଏ	Delivered: Mining	Right Application - P	ortion 1	of the Farm 297	RD, Porti	on 6 of the f	arm Nar	naquasfontein 7	5 RD, Port	ion 21 of th	? 📧		×
File	Report													
X Delete	Forward More	Hortons ⊡ Team Email ♀ Reply & Delete	← To Manager ✓ Done 梦 Create New		Move • Rules •	Mark Unread	Categorize	Follow Up •	✓ Find Related ▼ Select ▼	Zoom				
Delete	Respond	Qui	ck Steps	E.	Move		Tags		Find	Zoom				~
From To	Mail Delivery Sy Christine Foucher	stem <mailer-daemon@n e</mailer-daemon@n 	nail40.exim.smtpcorp.co	> m >							Sent	Mon 201	9/01/07 11	:22 AM
Subject	Delivered: Mining	Right Application - Po	rtion 1 of the Farm 29	7 RD, Po	rtion 6 of the fa	rm Namaq	uasfontein 7	76 RD, Po	rtion 21 of the fa	arm Namad	quasfontein 76	RD		
	-	as been delivere	d to the follow	ing re	cipients:									

lizellek@capebiosphere.co.za

Subject: RE: Mining Right Application - Portion 1 of the Farm 297 RD, Portion 6 of the farm Namaquasfontein 76 RD, Portion 21 of the farm Namaquasfontein 76 RD

CORRESPONDENCE RECEIVED FROM DEPARTMENT OF ENVIRONMENTAL AFFAIRS AND DEVELOPMENT PLANNING ON 6 DECEMBER 2018

File	이 수 나 오, 오 오 ㅋ Message 및 Tell me what you want to do	RE: Background Information Document - Bongani Minerals (Pty) Ltd- DEADP - Message (HTML)	
•	Adri La Meyer <adri.lameyer@westerncap RE: Background Information Document -</adri.lameyer@westerncap 		2018/12/0
You fo	orwarded this message on 2018/12/06 08:28 AM.		
Лоrni	ng Marlene,		4
		Kindly register the Department of Environmental Affairs and Development Planning as a commenting authority for the appli I 4 x CDs of any reports, marked for my attention please.	cation. Please
		a copy of the prospecting right (WC30/5/1/1/2/10197PR) that was issued to the proponent? Also please indicate which wa ne proposal. Please further note that the Waste Act, 2008 requires publication in two newspapers.	iste
	e further be advised to also consult with C ipality.	apeNature, DWS, Department of Agriculture, HWC, West Coast Biosphere Reserve, BirdLife South Africa and West Coast Dist	rict
Veno	ote the proposed specialist studies – pleas	e be advised that a Socio-Economic Specialist Study is highly recommended.	
he D	epartment will provide more preliminary c	omment upon receipt of the PR decision.	
(ind r \dri	egards,		
Direct Depa	a Meyer orate: Development Facilitation rtment of Environmental Affairs and Devel rn Cape Government	opment Planning	
	oor, Utilitas Building, 1 Dorp Street, Cape T e Bag X9086, Cape Town, 8000	own, 8001	
ax: 0 -mai	1 483 2887 21 483 4185 : AdriLameyer@westemcape.gov.za te: www.westemcape.gov.za/eado		

PROOF OF RESPONSE TO DEPARTMENT OF ENVIRONMENTAL AFFAIRS AND **DEVELOPMENT PLANNING ON 6 DECEMBER 2018**

표 5 () ↑ ↓ 육 6 年 =	RE: Background Information Document - Bongani Minerals (Pty) Ltd- DEADP - Message (HTML)	x - 5 x
File Message Q Tell me what you want to do		
Christine Fouche I d'Adri La Meyer'; Deter Van Z RE: Background Information Document - Bon	yl; 🗆 Eldon van Boom; 🗆 Zaahir Toefy; 🗆 Marlene Laros; 📄 Albert Ackhurst; 📄 Alana Duffell-Canham (aduffell-canham@capenature.co.za); 📄 Marlene Lingenfelder 👻 Igani Minerals (Pty) Ltd- DEADP	
Prospecting right - Jul Viviera Prospecting rig		
Morning Adri		
Thank you for your response to our email.		
of Bongani Minerals (Pty) Ltd. Greenmined, on behalf of the	with acknowledge receipt of your correspondence received 6 December 2018 with regard to the proposed mining right application to be sul applicant, registered the Department of Environmental Affairs and Development Planning as a competent authority for the application, and t Assessment process. We also take note of the document requirements.	
Attached hereto please find a copy of the prospecting right h	eld by Bogani Minerals (Pty) Ltd.	
The proposed project will trigger Category A(1) The storage of that have, or are likely to have a detrimental effect on the ended of the storage of the stor	f general waste in lagoons in terms of the National Environmental Management: Waste Act, 2008 read together with the List of Waste Mana vironment, 2013.	gement Activities
Greenmined confirms that we have already notified CapeNat	ure, DWS, DoA, HWC, WCBR, BLSA and WCDM of the proposed project, and will stay in constant communications with them, thank you.	
We note your remark with regard to a socio-economic specia	list study, and can confirm that the specialist has already been appointed and that their report will form part of the EIA documents to be circ	ulated for perusal.

We trust you will find this in order. Please do not hesitate to contact me in the event of any uncertainties.

Kind Regards/Vriendelike Groete



	Read: Background Information Document - Bongani Minerals (Pty) Ltd- DEADP - Report	? 🗹 – 🗖 🗙
File Report		
Delete Forward More	Move ▼ Image: Aules ▼ Image: Aules ▼ Image: Aules ∇ Image: Aules ∇	
Delete Respond	Move Tags Find Zoom	*
To Christine Foud	:Pieter.vanZyl@westerncape.gov.za> e d Information Document - Bongani Minerals (Pty) Ltd- DEADP	Sent Fri 2018/12/07 08:43 PM
Your message		
Sent: Friday, Dece	d Information Document - Bongani Minerals (Pty) Ltd- DEADP nber 7, 2018 8:43:08 PM (UTC+02:00) Harare, Pretoria December 7, 2018 8:42:48 PM (UTC+02:00) Harare, Pretoria.	



MARLENE LINGENFELDER GREENMINED ENVIRONMENTAL

Date: 14-12 - 2018

Enquires: Phumeza Qwashu Tel: 021 980 3269 Fax: 021 980 3053

SIR/MADAM

PROPOSED DELOPMENT: MINING RIGHT TO MINE TUNGSTEN AND MOLYBDENUM, WEST COAST MAGISTERIAL DISTRICT.

OUR REF: 04662-18

Eskom has no objection to the proposed work as indicated in your application provided that the following conditions are adhered to:

- No building may be erected within 9 (NINE) metres from either side of the centre line from any Eskom 11 / 22kV power line crossing the property involved or within 6 (SIX) metres from any structure supporting mechanism.
- No building may be erected within 3 (THREE) metres from any Eskom underground cable.
- III. The location of the cable from the Eskom transformer to the distribution box must be pointed out to the contractor by the owner and is the owner's responsibility.
- IV. A copy of this letter / documentation must be handed to the contractor who must have it available on site.
- V. That existing Eskom power lines and infrastructure are acknowledged as established infrastructure on the properties and <u>any rerouting or relocation would be for the cost of the</u> <u>applicant/developer.</u>

That Eskom rights or servitudes, including agreements with any of the landowners, obtained for the operation and maintenance of these existing power lines and infrastructure be acknowledged and honoured throughout its lifecycle which include, but are not limited to:

- Having 24 hour access to its infrastructure according to the rights mentioned in (a) above.
- To perform maintenance (structural as well as servitude vegetation management) on its infrastructure according to its maintenance programmes and schedules.
- To upgrade or refurbish its existing power lines and infrastructure as determined by Eskom.
- To perform any other activity not listed above to ensure the safe operation and maintenance of the Eskom power lines or infrastructure.

Wectern Region Eskom Road, Brackenfell, 7560 PO Box 222, Brackenfell, 7561

Eskom Holdings SOC Limited Reg No 2002/015527/08



- v. Eskom shall not be liable for the death or injury of any person, or for loss of or damage to any property, whether as a result of the encroachment or use of the area where Eskom has its services, by the applicant, his/her agent, contractors, employees, successors in title and assignee.
- The applicant indemnifies Eskom against loss, claims or damages, including claims pertaining to interference with Eskom services, apparatus or otherwise.
- vil. Eskom shall at all times have unobstructed access to and egress from its services.
- Any development which necessitates the relocation of Eskom's services will be to the account of the developer.

PLEASE CONTACT AND MAKE APPOINTMENT: PIKETBERG CNC- BUKS BURGER 022 913 6311, 082 771 7646 BEFORE WORKING IN CLOSE PROXIMITY TO ANY ESKOM OVERHEAD POWER LINES.

The above is a requirement under the Occupational Health and Safety Act (Act No. 85 of 1993) to ensure safety.

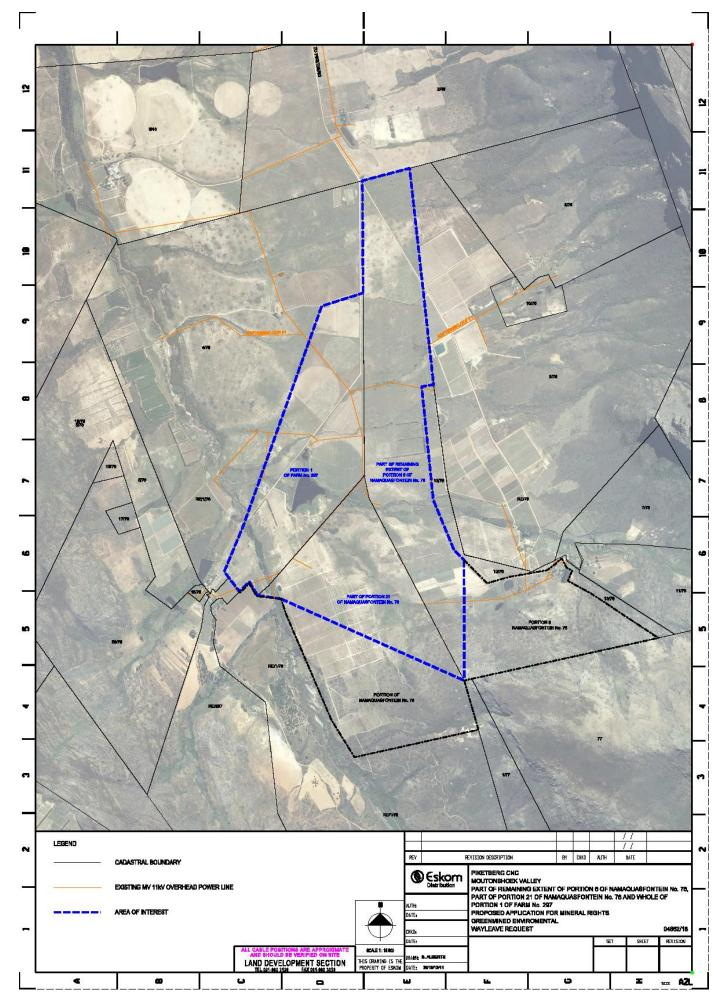
Please apply to your local Eskom office (Sales and Customers) for a new electricity connection or an increase in your supply.

Should it be necessary to move any of the Eskom services a written request must be given to the local Eskom office. It must be noted that it will take 3 month or longer to move any power line and that the cost of moving a power line will be for the applicant's account.

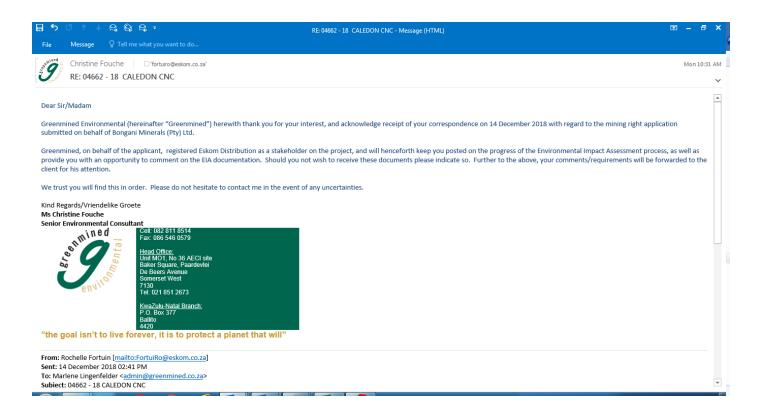
Yours sincerely

æ.

PHUMEZA QWASHU LAND DEVELOPMENT



PROOF OF RESPONSE TO ESKOM ON 7 JANUARY 2019



File Report Delete Forward More Forward More Performed Construction (Source Construction) More (Direction) Mark Categorize Follow (Direction) Prind (Pinelale - Tags Composition (Source Construction) From Rochelle Fortuin <fortuin construction<="" td=""> Sent: Mon 2019/01/A To Christine Fouche Sent: Mon 2019/01/A Subject: Read: 04662 - 18 CALEDON CNC Your message To: Subject: Output State (Construction) To: Subject: 04662 - 18 CALEDON CNC Sent: Monday, January 7, 2019 11:54:42 AM (UTC+02:00) Harare, Pretoria was read on Monday, January 7, 2019 11:52:16 AM (UTC+02:00) Harare, Pretoria.</fortuin>	▲ 11:52 AM
Delete Forward More Mark Categorize Follow Follow	
From Rochelle Fortuin <fortuiro@eskom.co.za> Sent Mon 2019/01/0 To Christine Fouche Subject Read: 04662 - 18 CALEDON CNC Your message To: Subject: 04662 - 18 CALEDON CNC Subject: 04662 - 18 CALEDON CNC Sent: Monday, January 7, 2019 11:54:42</fortuiro@eskom.co.za>	
To Christine Fouche Subject Read: 04662 - 18 CALEDON CNC Your message To: Subject: 04662 - 18 CALEDON CNC Subject: 04662 - 18 CALEDON CNC Sent: Monday, January 7, 2019 11:54:42 AM (UTC+02:00) Harare, Pretoria	L1:52 AM
Your message To: Subject: 04662 - 18 CALEDON CNC Sent: Monday, January 7, 2019 11:54:42 AM (UTC+02:00) Harare, Pretoria	
To: Subject: 04662 - 18 CALEDON CNC Sent: Monday, January 7, 2019 11:54:42 AM (UTC+02:00) Harare, Pretoria	
Subject: 04662 - 18 CALEDON CNC Sent: Monday, January 7, 2019 11:54:42 AM (UTC+02:00) Harare, Pretoria	

CORRESPONDENCE RECEIVED FROM KROM ANTONIES BEWAREA ON 8 JANUARY 2019

⊟ 5	୦↑୬୧,ଢ଼େନ୍≠	FW: Background Information Document - Bongani Minerals (Pty) Ltd- Krom Antoniesrivier Bewarea - Message (HTML)
File	Message Q Tell me what you want to do	
3. Samiand	Marlene Lingenfelder Christine Fouche FW: Background Information Document	Bongani Minerals (Pty) Ltd- Krom Antoniesrivier Bewarea
Piketberg	g	
🚹 You rep	eplied to this message on 2019/01/08 07:01 AM.	
From: B	Bennie & Jacqui van der Merwe [mailto:namaqua	@intekom.co.za]

Sent: 14 December 2018 10:43 AM

To: Marlene Lingenfelder <<u>admin@greenmined.co.za</u>>

Subject: Re: Background Information Document - Bongani Minerals (Pty) Ltd- Krom Antoniesrivier Bewarea

Geagte Marlene Lingenfelder

Ek was en bly 'n geaffekteerde persoon, en net so almal aan wie jul hierdie dokument stuur. Ons verwag dat julle almal outomaties weer op jul lys sal sit.

Kan jul asb hierdie dokument so gou as moontlik in Afrikaans en Xhosa stuur? Die geaffekteerde gebied is meestal Afrikaans en Xhosa en bittermin Engels. Soos jy seker weet is dit die Boland.

Ons vind dit ook afstootlik dat hierdie kennisgewings uitgestuur word net voor die vakansie seisoen.

Ek aanvaar dat jul ook nie bekommerd is oor jul reputasie nie. Vra maar vir Withers Environmental. Ek hoop jul wil wel die "planeet beskerm."

Formeel die uwe Jacqui van der Merwe Sekretaresse Krom Antonie Bewarea

PROOF OF RESPONSE TO KROM ANTONIES BEWAREA ON 8 JANUARY 2019

ا ک	ር 🔶 ተ	9, Q Q =	RE: Background Information Document - Bongani Minerals (Pty) Ltd- Krom Antoniesrivier Bewarea - Message (HTML)	æ – æ
File	Message	${\mathbb Q}$ Tell me what you want to do		
son and	Christine F	Ouche Bennie & Jacqui van der M round Information Document -	lerwe	Tue 7:01
J.	RE: Backg	round Information Document -	Bongani Minerals (Pty) Ltd- Krom Antoniesrivier Bewarea	

Geagte Mev. Van der Merwe

Greenmined Environmental (hierna "Greenmined") erken hiermee ontvangs van u skrywe, soos ontvang op 14 Desember 2018, ten opsigte van die mynreg aansoek wat namens Bongani Minerals (Edms) Bpk ingedien is.

Greenmined, namens die aansoeker, het u as 'n belanghebbende en geaffekteerde party (B&GP) op die projek geregistreer en sal u voortaan op hoogte hou van die vordering van die omgewingsinvoedbepalingsproses (OIB), u sal ook die geleentheid gebied word om kommentaar te lewer op die OIB-dokumentasie. Neem asb kennis dat ons reeds die B&GP'e gekontak het wat op die vorige mynregaansoek (soos hanteer deur Withers Environmental) geregistreer was. Aangesien die aansoek 'n tyd gelede plaasgevind het (2009), kry ons heelwat terugvoer van persone wat nie meer in die omgewing woon, of betrokke wil wees nie.

Die dokument kan in Afrikaans en Xhosa beskikbaar gestel word. Kan u ons asb voorsien van die kontakbesonderhede van die Xhosa en Afrikaanssprekende B&GP'e om ons in staat te stel om hulle dienooreenkomstig te kontak?

Let asseblief daarop dat die kommentaar-/registrasieperiode tot 5 Februarie 2019 strek.

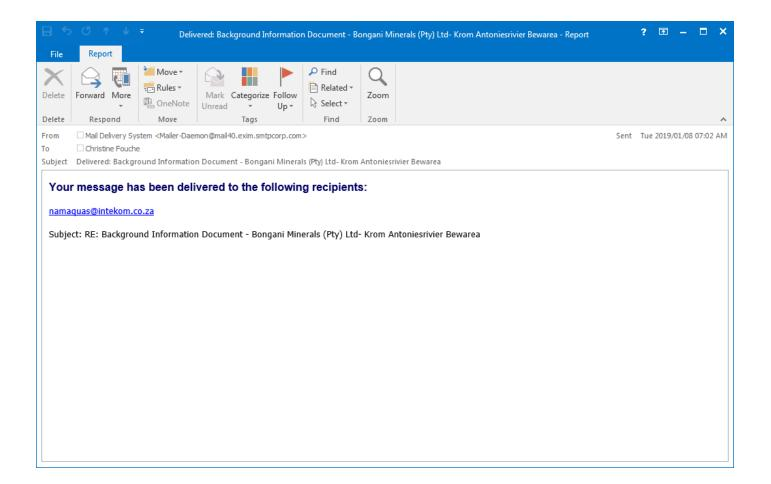
Ons vertrou dat u die bogenoemde in orde vind. Kontak my gerus indien daar enige onsekerhede is.

Kind Regards/Vriendelike Groete

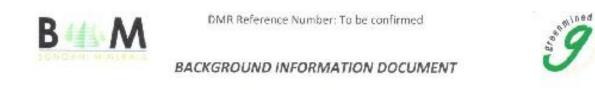
Ms Christine Fouche Senior Environmental Consultar



ulta	nt
	Cell: 082 811 8514
	Fax: 086 546 0579
	Head Office:
	Unit MO1, No 36 AECI site
	Baker Square, Paardevlei
	De Beers Avenue
	Somerset West
	7130
	Tel: 021 851 2673
	KwaZulu-Natal Branch:
	P.O. Box 377
	Ballito
	4420



CORRESPONDENCE RECEIVED FROM WEST COAST DISTRICT MUNICIPALITY (CINDY GANTEN- BEIN) ON 5 DECEMBER 2018



Are there any other organisations or individuals that you feel should be invited to comment? If so, please provide their contact details:

Address ^{Tel:} のユユ - 7名ヨ 1112 Fax	rganisation (if applicable)	Bergrivier Local Municipality - Air Quality
	· 022 · 75	3 1112

Your feedback is valued and will be addressed appropriately.

Kind Regards

House

Christine Fouche Greenmined Environmental





BACKGROUND INFORMATION DOCUMENT

CONTACT DETAILS

Name/Name	Civily Gamen-Rein
Organisation/Instansie	West Couse District Municipality
Interest/Belange	As Monager: Dis Quality for the West Case DM Municipal area.
Postal Address/Pos Adres	P.O. Box 242, Moorreesburg, 7310
Tel	022 - 713 5950
FaxiFaks	022-7135952
E-mail/E-pos	cabein@wcdm.co.za

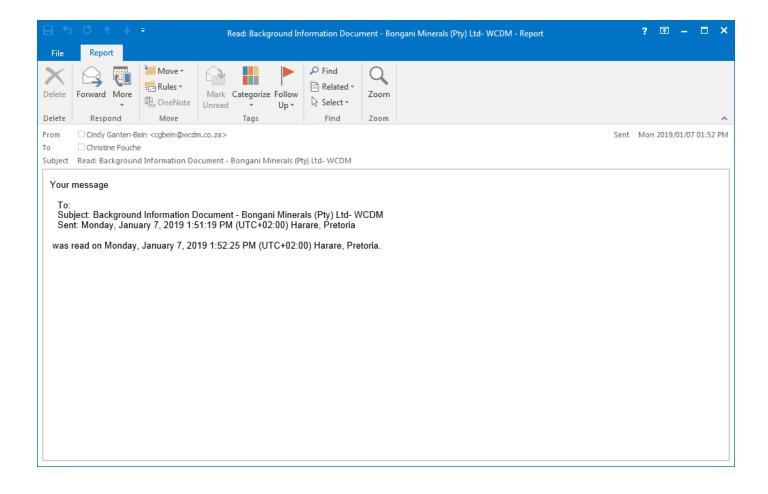
COMMENTS/ OPMERKINGS

Object / No Objection:	object
Request additional Information:	Please provide the specialist report for community. Rouide the environmental althorisation gen Arouide a fugitive EMP
Concerns:	Dust monitoring to be done in accordance with the Mational Dust control Regulations. Listic that the Benjivier local Air Quality officer is also informed.

Signature:

PROOF OF RESPONSE TO WEST COAST DISTRICT MUNICIPALITY (CINDY GANTEN- BEIN) ON 7 JAUNARY 2019

ା ଚ ା ୬ ୬ କୁକ୍ଢୁେ≑	RE: Background Information Document - Bongani Minerals (Pty) Ltd- WCDM - Message (HTML)	k – 7
File Message Q Tell me what you want to do		
Christine Fouche		Mon 1:45 P
RE: Background Information Documen	t - Bongani Minerals (Pty) Ltd- WCDM	
ear Me Ganten-Bein		
reenmined Environmental (hereinafter "Greenmine ehalf of Bongani Minerals (Pty) Ltd.	d") herewith thank you for your interest, and acknowledge receipt of your objection on 18 December 2018 with regard to the mining right application su	bmitted on
	e Western Cape District Municipality as a commenting authority on the project, and added your contact details to those of Charles Malherbe, and Dorot the progress of the Environmental Impact Assessment process, and will be invited to comment on the EIA documentation.	:hea
	list reports, EA or EMP are currently available. The Draft Scoping Report will shortly be circulated for public comments upon which the Final Scoping wil or consideration. As mentioned earlier the WCDM will be supplied with a copy of the DSR for your perusal.	ll be
e acknowledge that Me Joubert (Bergrivier Local M	unicipality: Air Quality) was already informed of the project, upon which she supplied us with your contact details to be added to the contact list (5 Decen	mber 2018).
e trust you will find this in order. Please do not hes	itate to contact me in the event of any uncertainties.	
d Regards/Vriendelike Groete		
Christine Fouche nior Environmental Consultant		
Cell: 082 811 8514 Fax: 086 546 0579		
nior Environmental Consultant Cell: 082 811 8514 Fax: 086 546 0579 Head Office: Unit MO1, No 36 AEC1 Brider Surger Parenteel		
Baker Square, Paardev De Beers Avenue	nte ei	
enviter Somerset West 7130 Tel: 021 851 2673		
KwaZulu-Natal Branch: P.O. Box 377		
Ballito 4420		
the goal isn't to live forever, it is to prot	ect a planet that will"	

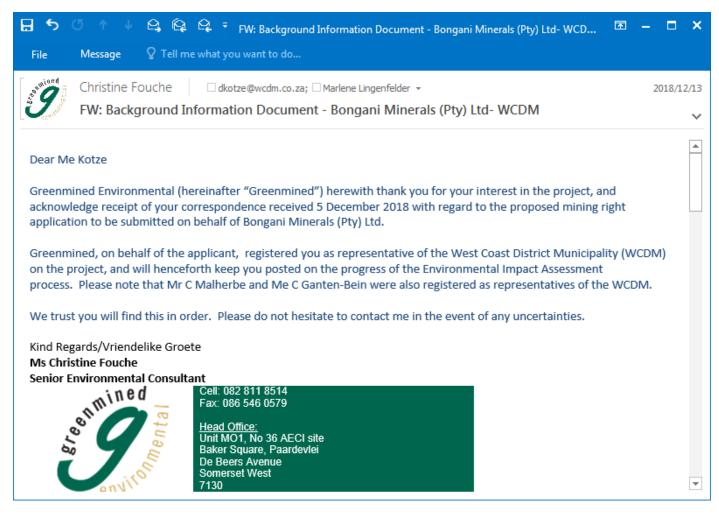


Ŧ

CORRESPONDENCE RECEIVED FROM WEST COAST DISTRICT MUNICIPALITY (DORETHA KOTZE) ON 11 DECEMBER 2018

Image: Second state Image: Second state<	困 – □ ×			
Marlene Lingenfelder Christine Fouche FW: Background Information Document - Bongani Minerals (Pty) Ltd- WCDM	2018/12/11			
Piketberg				
1 You forwarded this message on 2018/12/13 07:09 AM.	~			
To: Marlene Lingenfelder < <u>admin@greenmined.co.za</u> > Subject: RE: Background Information Document - Bongani Minerals (Pty) Ltd- WCDM				
Madam				
Kindly register the West Coast District Municipality as an Interested and Affected Party for the proposal.				
Information to be sent to:				
The Municipal Manager: mm@wcdm.co.za and WCDM Records: westcoastdm@wcdm.co.za				
Regards				
D o r e t h a K o t z e Stads- en Streekbeplanner/Town and Regional Planner Weskus Distriksmunisipaliteit Langstraat 58 Long Street Posbus 242 PO Box MOORREESBURG 7310	Ŧ			

PROOF OF RESPONSE TO WEST COAST DISTRICT MUNICIPALITY (DORETHA KOTZE) ON 13 DECEMBER 2018



⊟ 5	ଏ ↑ ↓	÷	Delivered: Background	Information Doc	ument - B	ongani Minerals (Pty) Ltd- WCDM - Report	?	F	-		×
File	Report										
X Delete	Forward More	Move • Rules •	Mark Categorize Follow Unread • Up •	♀ Find Image: Find Find Find Find Find Find Find Find	Zoom						
Delete	Respond	Move	Tags	Find	Zoom						~
From To	Christine Fouch	e	mon@mail40.exim.smtpcorp.com			Sent	Thu	2018/:	12/13	07:10	AM
Subject You			n Document - Bongani Minera								

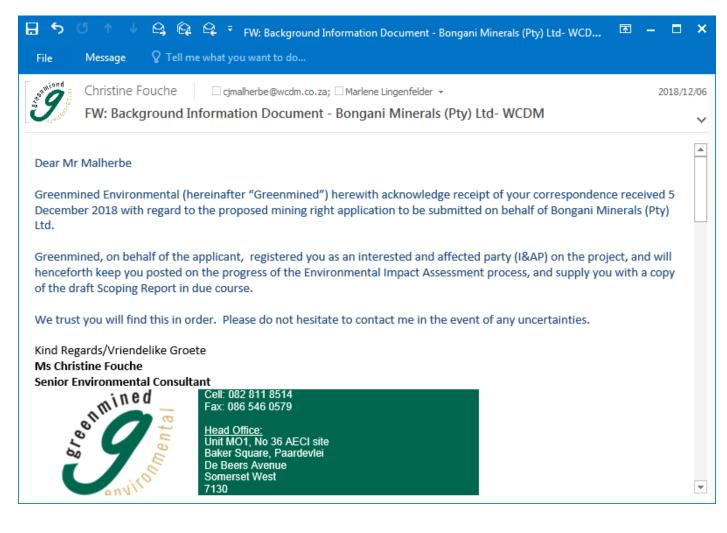
dkotze@wcdm.co.za

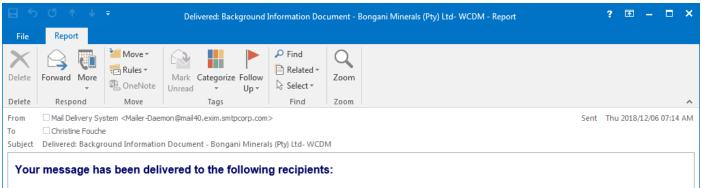
Subject: FW: Background Information Document - Bongani Minerals (Pty) Ltd- WCDM

CORRESPONDENCE RECEIVED FROM WEST COAST DISTRICT MUNICIPALITY (CHARLES MALHERBE) ON 5 DECEMBER 2018

Image: Second state Image: Second state Image: Second state File Message Image: Second state Image: Secon	x □ - ⊠		
Marlene Lingenfelder Christine Fouche FW: Background Information Document - Bongani Minerals (Pty) Ltd- WCDM	2018/12/05		
Piketberg			
1 You forwarded this message on 2018/12/06 07:11 AM.	~		
To: Marlene Lingenfelder < <u>admin@greenmined.co.za</u> > Subject: RE: Background Information Document - Bongani Minerals (Pty) Ltd- WCDM			
Hi Marlene			
I would like to register as an I&AP and would like a copy of the Draft Scoping Report.			
CONTACT DETAILS:			
Name/Name: Charles Malherbe Organisation/Instansie: West Coast District Municipality Interest/Belange: Environmental and Socio Economic Impacts of the application/project Postal Address/Pos Adres: PO Box 242; Moorreesburg; 7310 Tel: 022 433 8400 E-mail/E-pos/: <u>cjmalherbe@wcdm.co.za</u>			
Kind regards C	•		

PROOF OF RESPONSE TO WEST COAST DISTRICT MUNICIPALITY (CHARLES MALHERBE) ON 6 DECEMBER 2018





cjmalherbe@wcdm.co.za

Subject: FW: Background Information Document - Bongani Minerals (Pty) Ltd- WCDM

CORRESPONDENCE RECEIVED FROM WESTERN CAPE DEPARTMENT OF AGRICULTURE ON 7 JANUARY 2019



DMR Reference Number: To be confirmed



BACKGROUND INFORMATION DOCUMENT

CONTACT DETAILS

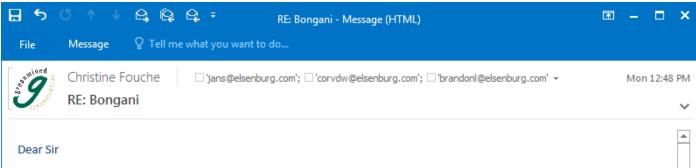
Nama/Name	JAN SMIT
Organisation/instansie	WC DOPT OF AGRICULTURE
Interest/Belange	SALA 70/70 & CARA 13/89
Postal Address/Pos Adres	PO BOX 138 MOOREESBURG
†e4	022 433 8902
Fak/Faks	
E-malVE-pos	JANS @ELSENBURG. COM

COMMENTS/ OPMERKINGS

Qbject i No Objection:	MES - OBJECT
Requeet additional information:	
Concerns:	NOT ABLE TO SUPPORT
	PROPOSED MINING DUE TO
	IMPACT ON PAGRICULTURE AND RIATURAL RESOLACES
	HAD INH MUSIC NESOLICES

Signature:

PROOF OF RESPONSE TO WESTERN CAPE DEPARTMENT OF AGRICULTURE ON 7 JANUARY 2019



Greenmined Environmental (hereinafter "Greenmined") herewith thank you for your interest, and acknowledge receipt of your objection on 14 December 2018 with regard to the mining right application submitted on behalf of Bongani Minerals (Pty) Ltd.

Greenmined, on behalf of the applicant, registered the Western Cape Department of Agriculture as a commenting authority on the project, and will henceforth keep you posted on the progress of the Environmental Impact Assessment process, as well as provide you with an opportunity to comment on the EIA documentation.

We trust you will find this in order. Please do not hesitate to contact me in the event of any uncertainties.



H 5	ර 🕥 🔶 🕰 🕰 🗧 🦷 Read: Bongani - Message	(HTML) 🖻 – 🗖 🗙
File	Message Q Tell me what you want to do	
	Van der Walt, Cor <corvdw@elsenburg.com> □ ch Read: Bongani</corvdw@elsenburg.com>	ristine Fouche 🛛 1 Mon 1:09 PM
	ead: Bongani utlook item	

"All views or opinions expressed in this electronic message and its attachments are the view of the sender and do not necessarily reflect the views and opinions of the Western Cape Government (the WCG). No employee of the WCG is entitled to conclude a binding contract on behalf of the WCG unless he/she is an accounting officer of the WCG, or his or her authorised representative. The information contained in this message and its attachments may be confidential or privileged and is for the use of the named recipient only, except where the sender specifically states otherwise. If you are not the intended recipient you may not copy or deliver this message to anyone."

H 5		역 역 역 =	Read: Bongani - Message (HTML)	Ā	-		×
File	Message	${igodoldsymbol Q}$ Tell me what you want t	o do				
	Smit, Jan Read: Bor	<jans@elsenburg.com> ngani</jans@elsenburg.com>	Christine Fouche	0 1	Mon	1:43	PM
	ead: Bongani utlook item						

"All views or opinions expressed in this electronic message and its attachments are the view of the sender and do not necessarily reflect the views and opinions of the Western Cape Government (the WCG). No employee of the WCG is entitled to conclude a binding contract on behalf of the WCG unless he/she is an accounting officer of the WCG, or his or her authorised representative. The information contained in this message and its attachments may be confidential or privileged and is for the use of the named recipient only, except where the sender specifically states otherwise. If you are not the intended recipient you may not copy or deliver this message to anyone."

Disclaimer

The information contained in this communication from the sender is confidential. It is intended solely for use by the recipient and others authorized to receive it. If you are not the recipient, you are hereby notified that any disclosure, copying, distribution or taking action in relation of the contents of this information is strictly prohibited and may be unlawful.

This email has been scanned for viruses and malware, and may have been automatically archived by **Mimecast Ltd**, an innovator in Software as a Service (SaaS) for business. Providing a **safer** and **more useful** place for your human generated data. Specializing in; Security, archiving and compliance. To find out more <u>Click Here</u>.

LIST OF I&AP'S RESPONDING TO THE BID UP UNTIL 9 JANUARY 2019 (REGISTRATION OPEN UNTIL 5 FEBRUARY 2019)

INTERESTED AND AFFECTED PARTIES

- 8 Baty, S (Matroozefontein Farm)
- స Boois, E
- 8 Brink, P
- 8 Coetzee, M (Marcec Legal Consulting)
- 8 Duncan, R. V (Pomona Farm)
- 8 Freemantle, R. J
- ゃ Gresse, F
- 8 Karsten, B (Karsten Boerdery (Pty) Ltd)
- 8 Karookop Primary School
- ゃ Munro, L
- 8 Munro, M (Munstone)
- 8 Sheard, B
- ่ Non Zyl, F
- 8 Visser, M
- ℵ Yeld, J

CORRESPONDENCE RECEIVED FROM SIMON BATY ON 20 DCEMBER 2018



UNIFRUTTI SA (PTY) LTD

Reg no.: 2000/012646/07 Matroozefontein Farm, Redelinghuys P.O Box 32 Redelinghuys, 8105 Tel: +27 22 962 1730 Fax: +27 22 962 1671 GPS : 32° 28'.59"S ; 18° 31'.59"E E-mail: simon@unifrutti.co.za

Date: 20th December 2018 To: Greenmined Envronmental Contact Person: Christine Fouche

Dear Christine

UNIFRUTTI'S COMMENTS

1. Unifrutti is objecting to the application of a Mining Right by Bongani Minerals in terms of Section 22 of the Mineral and Petroleum Resources Development Act, 2002 in the Moutons Hoek Valley

The objection is based on the long term impact of the mine on the quality and availability of the underground water resources in the area and the negative impact it will have on farming activities in the Sandveld.

2. The following comments are made:

There is considerable historical evidence of the negative impact open cast mining has on the quality and availability of underground water in the vicinity of mining operations.

Matroozefontein is situated 28.5 km's from the proposed mine site as the crow flies.

The Moutons Hoek valley is an important catchment area for the Veloren Vlei and for replenishing underground water in the Sandveld. This is the best quality water source for the Veloren Vlei and for replenishing underground water in the area. The other catchment areas provide water that is high in salts. Matroozefontein obtains its water from 15 boreholes on the farm. Matroozefontein has a permit to withdraw more than 2 million cubic meters of water/annum. Unifrutti has spent a considerable sum of money investigating the long term sustainable yield and quality of the water from the boreholes on the farm before it purchased the farm in 2004. The tests were done by De Villiers Visser Besproeiing and analyzed by SRK consulting (Compiled by A.C. Woodford). The tests were done for the planning of future citrus and table grape plantings on the farm. Any negative impact to the water resources on the farm will jeopardize the current and future developments on Matroozefontein. This will have negative implications on the long term profitability of the farm and negatively impact employment in the area. Matroozefontein employs a large number of seasonal and permanent people (in excess of 300 people).

Currently Matroozefontein is monitoring its boreholes (levels and water quality) on a monthly basis. All the drinking water for Redelinghuys is supplied from the fountain on Matroozefontein. This amounts to 31 liters/second (977,616 cubic m's/annum). Any changes to the quality and availability of the water from the fountain will have serious health, welfare and development implications for the town. It needs to be pointed out that this residential water qualifies as a priority one supply.

Kind Regards

Simon Baty General Manager

unifrutti

Directors: L De Nadai, B.G Treptow, R.S Pienaar, N Kolatsis

Page 1





BACKGROUND INFORMATION DOCUMENT

.

CONTACT DETAILS

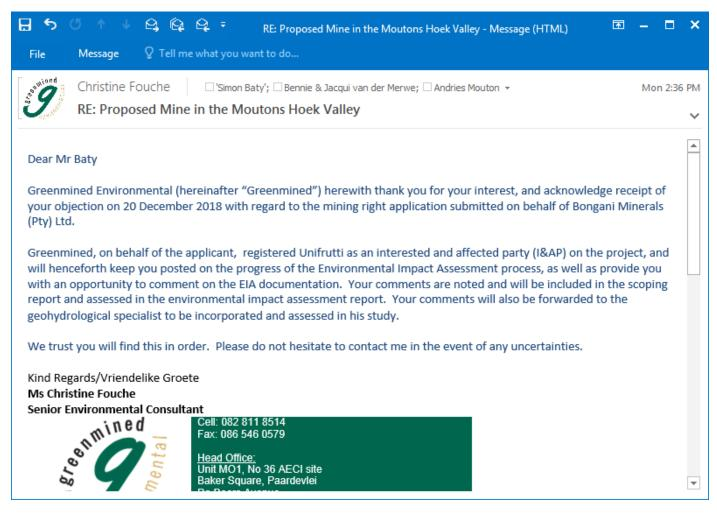
Name/Name	Simon Baty
Organisation/Instansie	Unifrutt: South Africa (Pty) Ltd
Interest/Belange	Farring - Table Grapelt Citrul.
Postal Address/Pos Adres	PO BOX 32, Redelinghuys, 8105
Tel	0229621730 0728391069
Fax/Faks	and NA
E-mail/E-pos	simon@unifrutti.co.zd

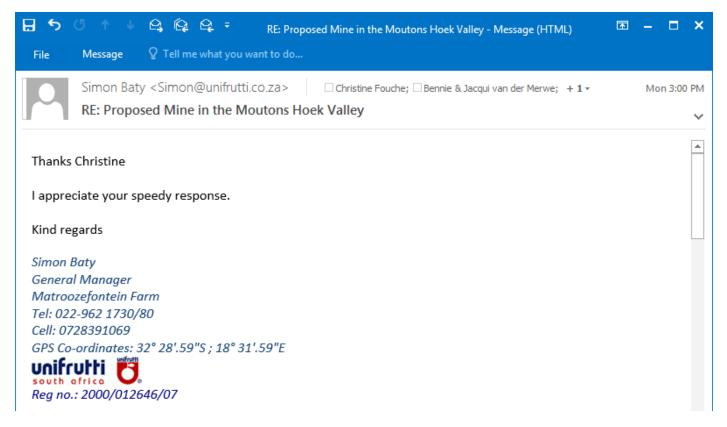
COMMENTS/ OPMERKINGS

Object / No Objection:	Objecting to the Mine
Request additional information:	Keep me Jue on your reailing list.
Concerns:	See the attached letter.

Signature:

PROOF OF RESPONSE TO SIMON BATY ON 7 JANUARY 2019







DMR Reference Number: To be confirmed





CONTACT DETAILS

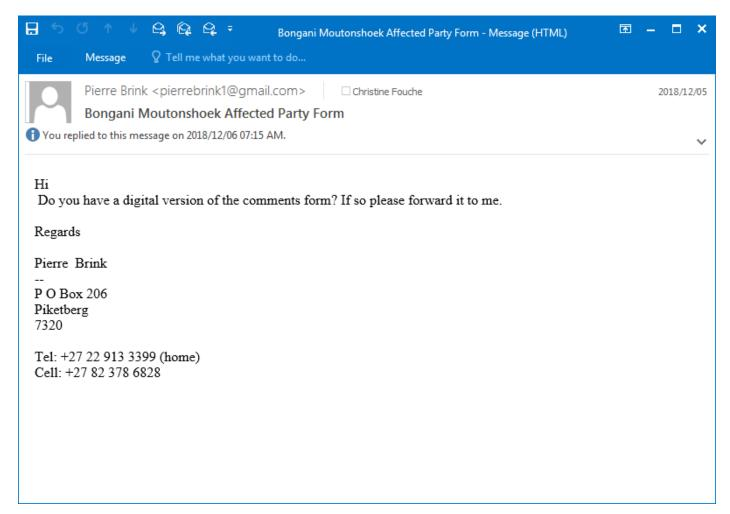
Namo/Namo	Eldine B	soo!	5	
Organisation/Instansie				
Interest/Belange	<i>boelcasting</i>	bet	aler	
Postal Address/Pos Adres	Postus	23	Redelinghuys	8105
Tel	-		0 1	
FactFalts	~			
E-mail/E-pos	<u> </u>			

COMMENTS/ OPMERKINGS

Object / No Objection:	Et maak ten sterkste objeksie
Request additional Information:	
Concerns:	Julle voorlegging is raagen onduidelik entrie tot ons voordeel nie. Julke wil het ons vooter opgebnuik en die vleiland vernietig!

Signature: 6. BOO'S

CORRESPONDENCE RECEIVED FROM P BRINK ON 5 DECEMBER 2018



PROOF OF RESPONSE TO P BRINK ON 6 DECEMBER 2018

⊟ 5		8,6	Q. =	RE:	Bongan	i Mouton:	nshoe	ek Affe	cted Par	ty For	m - Mess	age (H	TML)		Ŧ	-		×
File	Message	♀ Tell m	e what you w	ant to (do													
as Miand	Christine F	ouche	🗌 'Pierre E	Brink'; □	Marlene	e Lingenfel	elder	Ŧ						D	2	2	018/1	2/06
Carry and	RE: Bonga	ni Mouto	onshoek A	ffecte	d Part	ty Form	n											\sim
0	Regulation 42 N lytes	/line 💡	0	Backgro oytes	ound Inf	form	•											
Dear Mr	r Brink																	
	d hereto plea ion to be sub			-			tion	docum	nent an	d pro	ject ma	p for tl	ne proj	posed	l min	ning r	ight	
We trus	t you find thi	s in order.	Please do	not he	sitate t	to contac	act m	ne in tł	ne ever	nt of a	any unce	ertainti	es.					
	gards/Vriende stine Fouche	elike Groe	te															
Senior E	invironmenta	al Consulta		11 051	4						1							
81.	environmenta environmenta environmenta	onmental	Cell: 082 8 Fax: 086 5 Unit MO1, Baker Squa De Beers A Somerset V 7130 Tel: 021 85	46 0579 <u>e:</u> No 36 / are, Pa Avenue West	9 AECI sit ardevlei													
			KwaZulu-N	latal Br	anch:													\mathbf{T}

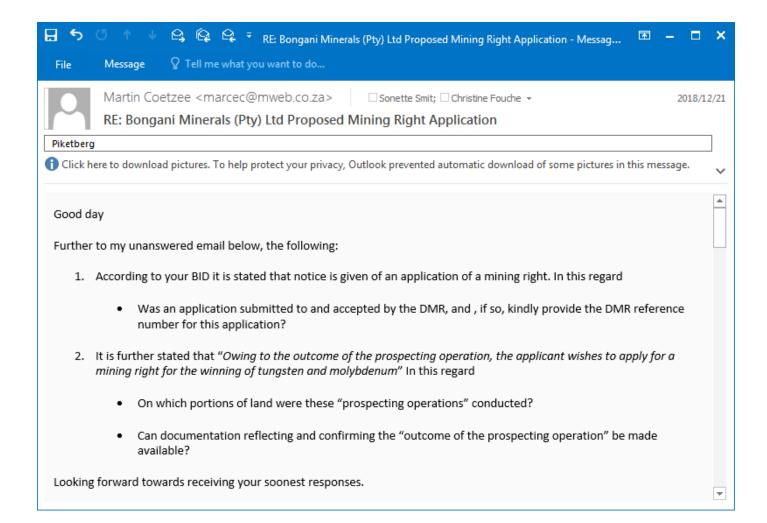
8 5	(5 ↑ ↓	÷	Delivered	d: Bongani Mout	tonshoek Affected Party Form - Report		? 죠	-		×
File	Report									
X Delete	Forward More	Move • Rules •	Mark Categorize Follow Unread • Up •	✓ Find Related ▼ Select ▼	Zoom					
Delete	Respond	Move	Tags	Find	Zoom					~
From To										
Subject	ubject Delivered: Bongani Moutonshoek Affected Party Form									
Your	Your message has been delivered to the following recipients:									

pierrebrink1@gmail.com

Subject: RE: Bongani Moutonshoek Affected Party Form

CORRESPONDENCE RECEIVED FROM M COETZEE (MARCEC LEGAL CONSULTING) ON 14 DECEMBER 2018

Image: Second state Image: Second state<	×							
Martin Coetzee <marcec@mweb.co.za> Sonette Smit; Christine Fouche 2018/1 RE: Bongani Minerals (Pty) Ltd Proposed Mining Right Application Piketberg</marcec@mweb.co.za>	2/14							
Click here to download pictures. To help protect your privacy, Outlook prevented automatic download of some pictures in this message.	~							
Good day Thank you for sending me a notification of this. I have been and still will be forwarding this to my clients as they were during 2012, and will await their instructions. It is unfortunate that this notification was issued at this time of year when many persons are on leave. I am fairly certain that this application will be met, as it was in 2012 with the Applicant's prospecting right application, with vigorous opposition. Unfortunately, the BID is not very helpful, because of its generalist nature. It offers no substantive information or reasoning.								
As an example, it is completely silent about the fact that this application is brought in respect of a promulgated protected environment namely, the Moutonshoek Protected Environment. It is not clear how the applicant intends to circumvent the restrictions imposed on mining in this MPE by the National Environment: Protected Areas Act, 2003.								
Furthermore, it is a fact that the application will be brought in respect of agricultural land. An application will have to be made to the local authority for consent use to allow mining.	¥							



PROOF OF RESPONSE TO FROM M COETZEE (MARCEC LEGAL CONSULTING) ON 8 JANUARY 2019

Marlene Lingenfelder

From:	Christine Fouche
Sent:	08 January 2019 11:08 AM
To:	'Martin Coetzee'
Subject:	RE: Bongani Minerals (Pty) Ltd Proposed Mining Right Application

Dear Adv Coetzee

Greenmined Environmental (Pty) Ltd (hereinafter referred to as "Greenmined") would like to thank you for your interest and herewith acknowledge receipt of your correspondence dated 14 and 21 December 2018 with regards to the mining right application submitted on behalf of Bongani Minerals (Pty) Ltd.

Greenmined, on behalf of the applicant, registered you as an interested and affected party (I&AP) on the project, and will henceforth keep you posted on the progress of the Environmental Impact Assessment (EIA) process, as well as provide you with an opportunity to comment on the EIA documentation.

Land Use Application:

Greenmined herewith confirms that the applicant is aware of the rezoning application to be lodged with the competent authorities, however the said application is still in progress and has not yet been submitted.

Mining Right Acceptance:

Attached hereto please find a copy of the acceptance letter issued by the DMR on 14 December 2018 with regard to the mining right application. The project specific reference number is: WC 30/5/1/2/2/10110 MR.

Prospecting Operation:

The prospecting operation referred to in the BID included geological re-logging of the available historic diamond drill core, resampling of a select number of these holes and a short-lived diamond drilling programme on the Remainder of Portion 6 (portion of portion 2) Namaquasfontein Farm No 76. Your request for "documentation reflecting and confirming the outcome of the prospecting operation" has been forwarded to the applicant and we will respond accordingly upon receipt of the relevant documentation.

We trust you will find this in order. Please do not hesitate to contact me in the event of any uncertainties.

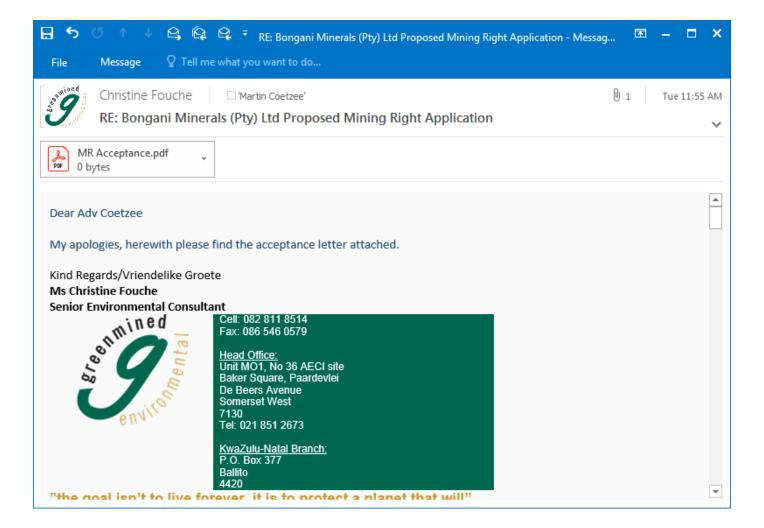


"the goal isn't to live forever, it is to protect a planet that will"

8 S	🖯 5 0 1 4 7 Delivered: Bongani Minerals (Pty) Ltd Proposed Mining Right Application - Report						?	Ā	-		×
File	Report										
X Delete	Forward More	Move • Rules •	Mark Categorize Follow Unread • Up •	P Find Image: Provide a market in the second se	Zoom						
Delete	Respond	Move	Tags	Find	Zoom						\sim
From To	rom Mail Delivery System <mailer-daemon@mail40.exim.smtpcorp.com> Sent Tue 2019/01/08 11:56 /</mailer-daemon@mail40.exim.smtpcorp.com>								AM		
Subject	Subject Delivered: Bongani Minerals (Pty) Ltd Proposed Mining Right Application										
You	Your message has been delivered to the following recipients:										

marcec@mweb.co.za

Subject: RE: Bongani Minerals (Pty) Ltd Proposed Mining Right Application



E 5 File	ර් ↑ ↓ Report	Delivered: Bongani Minerals (Pty) Ltd Proposed Mining Right Application - Report	?	Ē	ه	_		×
X Delete	Forward More	Move* Rules* Mark Categorize Follow Unread * Up* Mark Categorize Follow						
Delete From To Subject	Christine Fouch		t Tu	e 20	19/01	L/08 :	11:08	A AM
marce	ec@mweb.co.za	as been delivered to the following recipients: Minerals (Pty) Ltd Proposed Mining Right Application						

CORRESPONDENCE RECEIVED FROM RV DUNCAN (POMONA FARM) ON 11 DECEMBER 2019



DMR Reference Number: To be confirmed



BACKGROUND INFORMATION DOCUMENT

CONTACT DETAILS

Name/Name	R.U. DUNCAN
Organisation/Instansie	POMONA FARM
Interest/Belange	
Postal Address/Pos Adres	1.0. Box 80, PIKETBERG
Tel	022 9145611
Fax/Faks	
E-mail/E-pos	pomona@ lantic.net

COMMENTS/ OPMERKINGS

Object No Objection:	OPJECT.
Request additional information:	+MDROLOGY
	EMPLOYMENT
	FRUNA & FLORA.
Concerns:	HYDROLDGY: Klow will undergand water be apprected EMPLOYMENT: The mine may decrease jobs in the shea and not increase them.
	FAUNA & FLOKA: Netheral areas will be cleared. what about the nick
	to Velovenstei?

Signature:



DMR Reference Number: To be confirmed





Are there any other organisations or individuals that you feel should be invited to comment? If so, please provide their contact details:

Contact na	60	s Pic				
Organisatio	on (if applicable):	Pilcet-	Bo-B	هم	Resident	Asu.
Address:	New	Caledo	min K	oad,	Pikerben	4
					/	/
Tel:	076	45078	570			
Fax	086	617 58	24			
E-mail	905	. Dick	ardre	cru	ail. com.	
) -	1		.).		

Your feedback is valued and will be addressed appropriately.

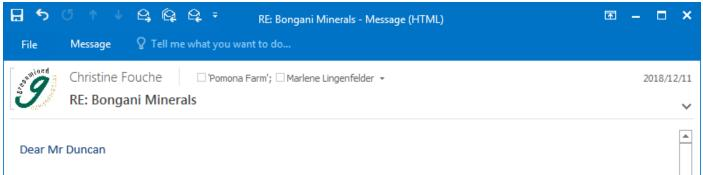
Kind Regards

ancho

Christine Fouche Greenmined Environmental

PROOF OF RESPONSE TO GUS PICKARD ON 11 DECEMBER 2018

		Delivered: Background Information Document - Bongani Minerals (Pty) Ltd- Pickard - Report	? 🗹 – 🗖 🗙						
File	Report								
X Delete	Forward More	CheNote Unread + Up+ & Select+							
Delete	Respond	Move Tags Find Zoom	· · · · · · · · · · · · · · · · · · ·						
From To	Mail Delivery System Marlene Lingenf	system <mailer-daemon@mail40.exim.smtpcorp.com> nfelder</mailer-daemon@mail40.exim.smtpcorp.com>	Sent Tue 2018/12/11 11:41 AM						
		ground Information Document - Bongani Minerals (Pty) Ltd- Pickard							
<u>gus.p</u>	Your message has been delivered to the following recipients: gus.pickard@gmail.com Subject: Background Information Document - Bongani Minerals (Pty) Ltd- Pickard								



Greenmined Environmental (hereinafter "Greenmined") herewith thank you for your interest, and acknowledge receipt of your objection received 10 December 2018 with regard to the proposed mining right application to be submitted on behalf of Bongani Minerals (Pty) Ltd.

Greenmined, on behalf of the applicant, registered you as an interested and affected party (I&AP) on the project, and will henceforth keep you posted on the progress of the Environmental Impact Assessment process. We take note of your comments and will include it in the scoping report, and assessed it in the environmental impact assessment report, both of which documents will be made available for public review and commenting. To adequately address your comments it will be forwarded to the hydrologist, socio-economic specialist as well the ecologist for inclusion in their studies.

We trust you will find this in order. Please do not hesitate to contact me in the event of any uncertainties.



										_
				Relayed: Bo	ongani Minerals - Report	1	Ē	- 1		×
File	Report									
X Delete	Forward More	Move • Rules •	Mark Categorize Follow Unread • Up•	✓ Find Related ▼ Select ▼	Zoom					
Delete	Respond	Move	Tags	Find	Zoom					~
From To Subject	postmaster <pre>postmaster <pre>postmaste</pre></pre></pre></pre></pre></pre></pre></pre></pre></pre></pre></pre></pre></pre></pre></pre></pre></pre></pre></pre></pre></pre></pre></pre></pre></pre></pre></pre></pre></pre></pre></pre></pre></pre></pre></pre></pre></pre></pre></pre></pre></pre></pre></pre></pre></pre></pre></pre></pre></pre></pre></pre></pre></pre></pre></pre></pre></pre></pre></pre></pre></pre></pre></pre></pre></pre></pre></pre></pre></pre></pre></pre></pre></pre></pre></pre></pre></pre></pre></pre></pre></pre></pre></pre></pre></pre></pre></pre></pre></pre></pre></pre></pre></pre></pre></pre></pre></pre></pre></pre></pre></pre></pre></pre></pre></pre></pre></pre></pre></pre></pre></pre></pre></pre></pre></pre></pre></pre></pre></pre></pre></pre></pre></pre></pre></pre></pre>	e	ecom.co.za>			Sent T	ue 201	8/12/1:	1 06:50	D AM

Delivery to these recipients or groups is complete, but no delivery notification was sent by the destination server:

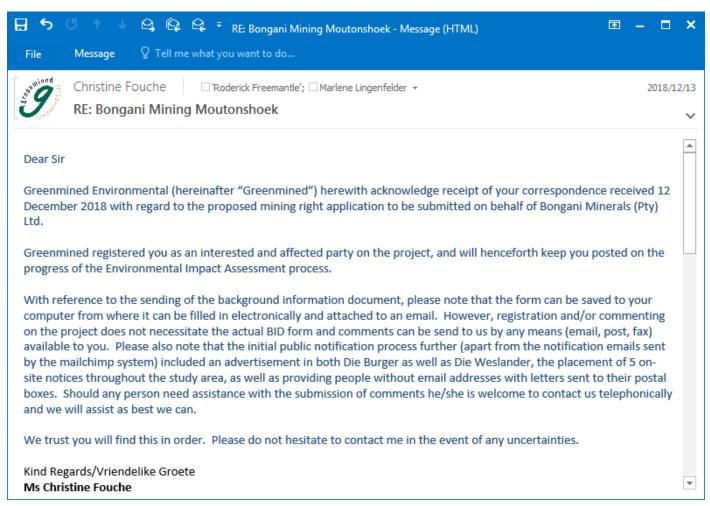
pomona@lantic.net

Subject: RE: Bongani Minerals

CORRESPONDENCE RECEIVED FROM RJ FREEMANTLE ON 12 DECEMBER 2018

🕞 5 0 1 4 🗳 🛱 🤤 🔻 Bongani Mining Moutonshoek - Mes	ssage (HTML) 📧 🗕 🗖 🗙
File Message Q Tell me what you want to do	
Roderick Freemantle <roderickjohnfreemantle@gmail.com Bongani Mining Moutonshoek</roderickjohnfreemantle@gmail.com 	> Christine Fouche 2018/12/12
Piketberg	
1 You replied to this message on 2018/12/13 07:28 AM.	~
Please explain how you expect to receive the background informatio Party when the form you provide cannot be sent electronically. Do y expect the people of this rural community to register, the people most access to computers or post offices?	ou expect it to be sent by post? How do you
You may as well get used to my name.	
Anyone involved actively or passively in the application for the right get to know me very well.	t to mine in the Moutonshoek watershed will
We have been down this road before. Whatever it takes, we will go t putting a stop to this mining bid once and for all.	hrough the whole boring, wasteful process of
Roderick John Freemantle CFA (Oxon)	
Roderick John Freemantle PO Box 75 Redelinghuys 8105 Western Cape South Africa	¥

PROOF OF RESPONSE TO RJ FREEMANTLE ON 13 DECEMBER 2018

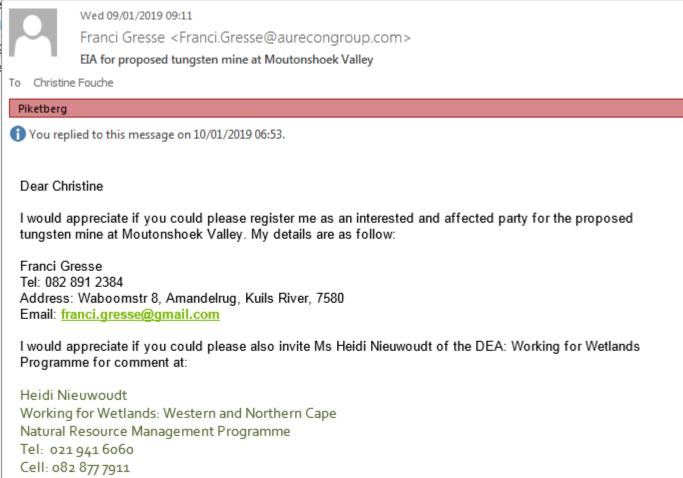


⊟ 5	ଓ ↑ ↓	÷	De	elivered: Bongan	i Mining M	outonshoek - Report			?	T	-		×
File	Report												
X Delete	Forward More	Move • Rules •	Mark Categorize Follow Unread • Up •	✓ Find Related ▼ Select ▼	Zoom								
Delete	Respond	Move	Tags	Find	Zoom								~
From To	Mail Delivery Sys Christine Foucher		mon@mail40.exim.smtpcorp.com	>				Sent	Thu 2	018/1	2/13 ()7:29	AM
Subject	Delivered: Bongar	ni Mining Mouto	nshoek										
Your	message ha	is been deli	vered to the followin	g recipient	S:								

roderickjohnfreemantle@gmail.com

Subject: RE: Bongani Mining Moutonshoek

CORRESPONDENCE RECEIVED FROM F GRESSE ON 9 JANUARY 2019



Email: HNieuwoudt@environment.gov.za

Kind regards Franci

PROOF OF RESPONSE TO F GRESSE ON 10 JANUARY 2019

Thu 10/01/2019 06:54 Christine Fouche

RE: EIA for proposed tungsten mine at Moutonshoek Valley

To 'Franci Gresse'

Cc 'HNieuwoudt@environment.gov.za'

Dear Me Gresse

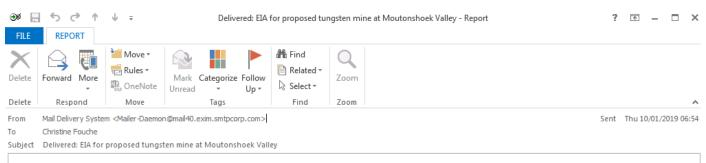
Greenmined Environmental (Pty) Ltd (hereinafter referred to as "Greenmined") would like to thank you for your interest and herewith acknowledge receipt of your correspondence dated 9 January 2019 with regards to the mining right application submitted on behalf of Bongani Minerals (Pty) Ltd.

Greenmined, on behalf of the applicant, registered you as an interested and affected party (I&AP) on the project, and will henceforth keep you posted on the progress of the Environmental Impact Assessment (EIA) process, as well as provide you with an opportunity to comment on the EIA documentation.

I will also be sending Ms Nieuwoudt a copy of the project background information document for her perusal and commenting.

We trust you will find this in order. Please do not hesitate to contact me in the event of any uncertainties.

Kind Regards/Vriendelike Groete Ms Christine Fouche Senior Environmental Consultant



Your message has been delivered to the following recipients:

Franci.Gresse@aurecongroup.com

HNieuwoudt@environment.gov.za

Subject: RE: EIA for proposed tungsten mine at Moutonshoek Valley

CORRESPONDENCE SENT TO H NIEUWOUDT ON 10 JANUARY 2019

	Thu 10/01/2019 07:01 Christine Fouche Mining Right Application euwoudt@environment.gov.za' nd Gresse'	n - Bongani Mine	rals - Piketberg area			
Mes	isage 🔁 2. Regulation 42	Mine Plan.pdf		1. Background	d Informatior	ı Document - Bongani Minerals (Pty) Ltd.pdf
The e	mail received from Me Fr	anci Gresse on	9 January 2019 has reference.			
			ke to supply you with a copy of t mining of tungsten and molybd		formation	document (BID) and project map for the mining right application submitted by Bongani Minerals (Pty) Ltd over
party	you are kindly requested	to complete th	e comments form and give any o	comment/concer	n or input v	ections from interested and affected parties (I&AP's) that need to be considered. As interested and affected vith regard to the current land use of the area, the environment as well as socio-economic conditions that you mitigate the anticipated impact of each identified activity.
requi						nmined.co.za through any means should you need more information, have additional language n interested and/or affected party and would like to receive a copy of the Draft Scoping Report (DSR) on or
We tr	rust you find this in order.	Please do not	hesitate to contact me in the eve	ent of any uncerta	ainties.	
Ms C	Regards/Vriendelike Groe hristine Fouche or Environmental Consulta					
€ [FILE	E S C ↑ ↓	- -	Delivered: Mining	Right Applicati	on - Bong	ani Minerals - Piketberg area - Report ? 📧 — 🗆 🗙
X Delete	Forward More	Move • Rules • OneNote	Mark Categorize Follow Unread • Up •	H Find Related •	Zoom	
Delete	Respond	Move	Tags	Find	Zoom	*
From To Subjed	Christine Fouche		@mail40.exim.smtpcorp.com> n - Bongani Minerals - Piketbe	rg area		Sent Thu 10/01/2019 07:02
You		been deliv	vered to the following	-	:	

Franci.Gresse@aurecongroup.com

Subject: Mining Right Application - Bongani Minerals - Piketberg area

CORRESPONDENCE RECEIVED FROM B KARSTEN (KARSTEN BOERDERY (PTY) LTD) ON 27 DECEMBER 2018



Greenminded Environmental Proprietary Limited Unit M01, Office No 36 AECI Site, Baker Square Paardevlei De Beers Avenue Somerset West 7130

E-mail: Christine.f@greenminded.co.za

Dear Sir/Madam

BONGANI MINERALS PROPRIETARY LIMITED - APPLICATION IN TERMS OF SECTION 22 OF THE MINERALS AND PETROLEUM RESOURCES DEVELOPMENT ACT, 2002 (ACT NO 28 OF 2002) AND THE NATIONAL ENVIRONMENTAL MANAGEMENT ACT, 1998 (ACT 107 OF 1998 NEDMA) AS WELL AS THE ENVIRONMENTAL IMPACT ASSESSMENT REGULATIONS, 2014 (AS AMENDED)

- 1 Your Background Information Document ("Document") dated 3 December 2018 relating to certain applications to be made by Bongani Minerals Proprietary Limited ("Bongani") in terms of the relevant statutes referred to above has reference. Karsten Boerdery Proprietary Limited ("Company") wishes to register as an interested and/or affected party in relation to the entirety of the activities and/or applications envisaged in terms of the Document.
- By way of background, this Company is the registered owner of the Remainder of Portion 2 (Kromvlei) of the Farm Namaquasfontein, Portion 5 (a portion of portion 1) of the Farm Wilgenhoutdrift and Portion 13 of the Farm Namaquasfontein No 76 ("Properties") all of which are in proximity to the properties in relation to which the several applications by Bongani relate and on which the Company conducts agricultural activities, *inter alia*, entailing the production of fruit destined for export markets and also livestock. This Company and the activities conducted by it on the Properties, stand to be affected by the mining and ancillary activities which Bongani intends to undertake. We shall

KARSTEN BOERDERY (PTY) LTD

PO Box 53 Kanoneiland 8806 South Africa

T +27 54 491 9300 **F** +27 54 491 9352

www.karsten.co.za

REG No 2005/033870/07 VAT No 4860131442

DIRECTORS: PA Karsten Snr, PA Karsten Jnr, BH Karsten

accordingly appreciate receiving your confirmation that the Company has been registered in your records as an interested and affected party ("IAP").

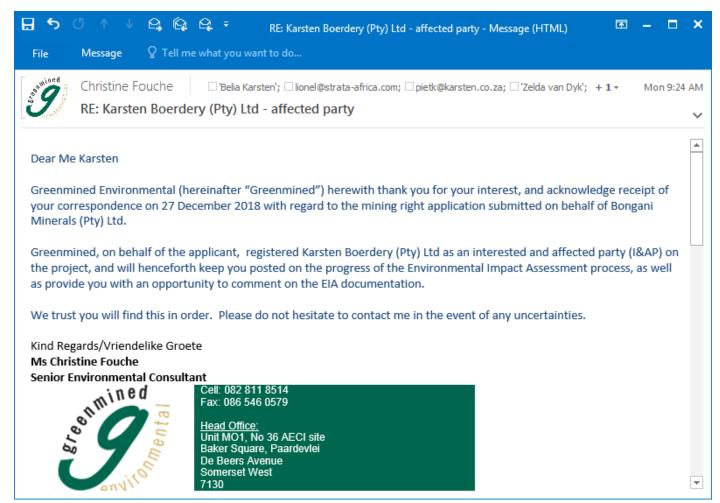
- As an IAP, we would like to receive a copy of the Draft Scoping Report ("DSR") to enable us to comment thereon. Without limiting the generality of the aforegoing, we also demand to receive copies of all other documents in respect of the processes that are to be followed and as detailed in the Document in order to enable us to assess the contents thereof, including the impact of any proposed activities and to comment and/or object thereto. Our address details appear from this letterhead and you can also communicate with us by e-mail (<u>beliak@karsten.co.za</u>) provided that all documents underlying the different applications to be filed by Bongani in terms of the appropriate statutes, must also be mailed to our physical address.
- On the last page of the document you mention that, in the absence of receiving any comments on or before 5 February 2019, it will be accepted that we do not have any objections/comments with regard to the project and do not require any further documentation. We hereby want to state emphatically that you cannot make any such acceptance under any circumstances irrespective of whether or not you have received any objections/comments from our end, timeously or at all.

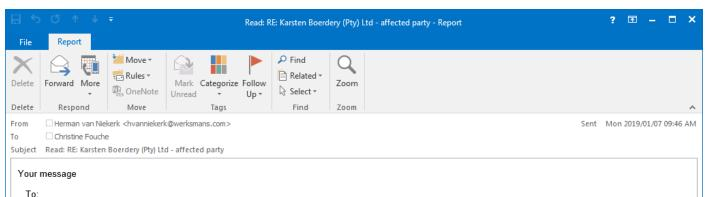
Yours faithfully

Karsten Boerdery Proprietary Limited Director

Cc:Bongani Minerals Proprietary Limited Suite 2.1 On the Greens Golf Village De Beers Avenue Somerset West 7130 E-mail: <u>lionel@strata-africa.com</u>

PROOF OF RESPONSE TO B KARSTEN (KARSTEN BOERDERY (PTY) LTD) ON 7 JANUARY 2019





Subject: Karsten Boerdery (Pty) Ltd - affected party Sent: Monday, January 7, 2019 9:45:15 AM (UTC+02:00) Harare, Pretoria

was read on Monday, January 7, 2019 9:45:37 AM (UTC+02:00) Harare, Pretoria.

CORRESPONDENCE RECEIVED FROM KAROOKOP PRIMARY SCHOOL ON 8 JANUARY 2019



DMR Reference Number: To be confirmed



BACKGROUND INFORMATION DOCUMENT

CONTACT DETAILS

Name/Name	H.S.P. Brand (prinsipaal)
Organisation/Instansie	Karookop Primér (Skool)
Interest/Belange	Prinsipaal van leerders in valler
Postal Address/Pos Adres	Posbus 435, Piketberg, 7320
Tel	074 159 9132
Fax/Faks	
E-mail/E-pos	Karookopps & gradicom

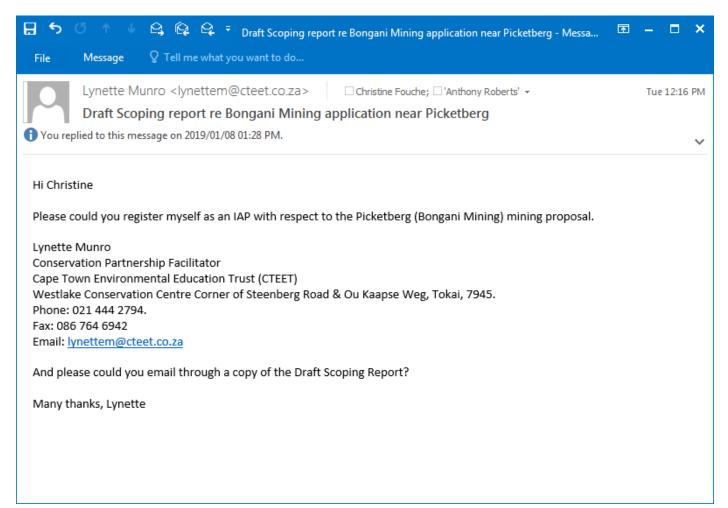
COMMENTS/ OPMERKINGS

Object / No Objection:	Objeck: Ek maak namens die skael beswaar been die ontwikkeling van myn
Request additional information:	alle inligting moet asseblief in afrikaans en Xhasa wees want Mieste ouers is slegs afrikaanssprehend en Xhosa spiekend
Concerns:	 Die veiligheid van kerdeis wat ekke dag die pad gebruik om skoel toe te loop. Die vragmotzes gaan dieselfde pad gebruik Die geroas vlak gaan onderrig by skoel baie moeilik maak want myn goan teen skool wees Die gesondheid van leerders a.g.u die stof en ander gewaarlike gasse wat deur myn Veroorsaak gaan word Baie ouers gaan hulle werk verber en

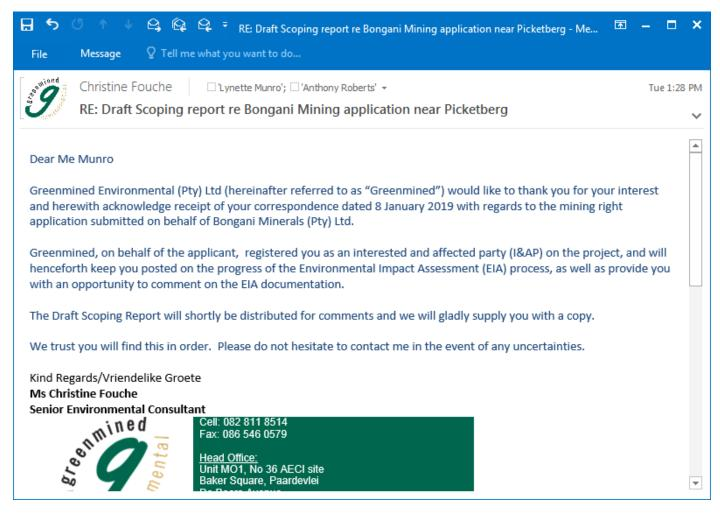
die bestaan van die skeel sal bedreig werd.

AS Brand Signature:

CORRESPONDENCE RECEIVED FROM L MUNRO ON 8 JANUARY 2019



PROOF OF RESPONSE TO L MUNRO ON 8 JANUARY 2019



8 S	στΨ	÷	Delivered: [Oraft Scopin	g report re Bo	ngani Mir	ing application near Picketberg - Report		?	A	-		×
File	Report												
X Delete	Forward More	Move - Rules - ConeNote	Mark Categorize	Follow	P Find ■ Related ▼ ♦ Select ▼	Zoom							
Delete	Respond	Move	Tags		Find	Zoom							~
From To Subject	Christine Fouch	e	mon@mail40.exim.smtp Bongani Mining appl		r Picketberg			Sent	Tue	2019/	01/08	01:29	PM
<u>lynett</u>	em@cteet.co.za		ivered to the fo	llowing	recipient	s:							
antho	ny.roberts@ctee	et.co.za											

Subject: RE: Draft Scoping report re Bongani Mining application near Picketberg



DMR Reference Number: To be confirmed

BACKGROUND INFORMATION DOCUMENT



CONTACT DETAILS

MARK MUNARO.
MUNSTONE.
AFFRCTED PARTY / INTERESTED PARTY.
AFFRCTED PARTY. / INTERESTED PARTY. I DE VILLIERS STREET, REDELINGHUYS.
0827349371,
MMUNRO D MUNSTONE, CO. ZA.

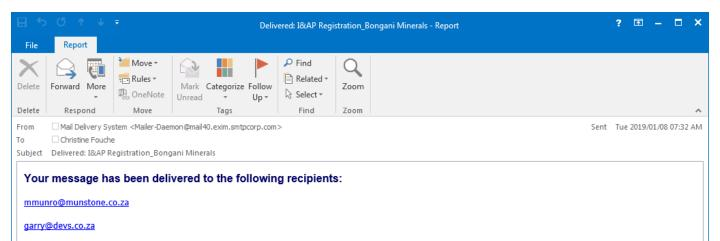
COMMENTS/ OPMERKINGS

& STUDIES HAVE BREN MADE AVAILABLE THOUGH EN
1. CROHYDROLOCUST REPOLT. 2. RNGINRER 9 SALVICAS REPORT. 3. FERSAWATE REGLOCICAL ASSESSMENT. 4. RCOLOCICAL 67007.
1. EFFACT ON CLOWDWATER TABLE AND. CONDITION OF INATER. 2. ENGINERRING BRENICRS REPORT, COURS.
CONDITION OF INATER.
2. ENGINERRIG ERRYICRS KERCHT, COURING.
EFFLOWNI 9 WASKE WAITE ECHON.
3. DUST CONTROL: MINING & HAUL. 4. RECRIVING. ENVIRONMENT,
4. RRCRIVING, RNYIRONMANT,
1

IN PRINCIPLE SUPPORT ACTIVITY CONTRIBUTING TO THE SOCIO-RECONNE INFROVEMENT OF THE REGION SUBJECT TO THE COMMUTTER & MONITOLOO PRESERVATION OF THE PREENUNG. ENVIRONMENT. Signature:

PROOF OF RESPONSE TO M MUNRO (MUNSTONE) ON 8 JANUARY 2019

문 ち ♂ ↑ ↓ 으, 🛱 얻 = RE: I&AP Registration_Bongani Minerals - Message (HTML)	A	-		×
File Message 🛛 Tell me what you want to do				
Christine Fouche I'Mark Munro'; Garry Sheard - RE: I&AP Registration_Bongani Minerals		Tue	e 7:31	AM
Dear Mr Munro				
Greenmined Environmental (hereinafter "Greenmined") herewith thank you for your interest, and acknow your correspondence received 14 December 2018 with regard to the mining right application submitted or Bongani Minerals (Pty) Ltd.	_	-	of	
Greenmined, on behalf of the applicant, registered you as an interested and affected party (I&AP) on the henceforth keep you posted on the progress of the Environmental Impact Assessment process, as well as an opportunity to comment on the EIA documentation. Your concerns are noted, will be included in the second se	provide yo coping rep	ou wit port, a	:h	
assessed in the environmental impact assessment report of which the geohydrological-, engineering servi freshwater ecological assessment, and ecological study will form part.	ces report	,		
We trust you will find this in order. Please do not hesitate to contact me in the event of any uncertainties	š.			
Kind Regards/Vriendelike Groete Ms Christine Fouche				
Senior Environmental Consultant Cell: 082 811 8514 Fax: 086 546 0579 Head Office: Unit MO1, No 36 AECI site				
Head Office: Unit MO1, No 36 AECI site Baker Square, Paardevlei				Ŧ



Subject: RE: I&AP Registration_Bongani Minerals



DMR Reference Number: To be confirmed



BACKGROUND INFORMATION DOCUMENT

CONTACT DETAILS

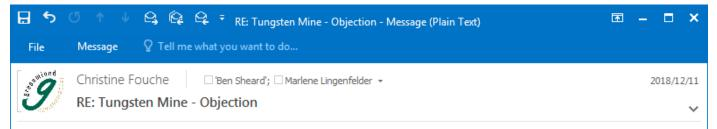
Name/Name	Ben Sheard
Organisation/instansle	Personal
Interest/Belange	We live near the proposed mine
Postal Address/Pos Adres	Voortrekker Street, Redelinghuys
Tel	0837614299
Fax/Faks	
E-mall/E-pos	sheardben@gmail.com

COMMENTS/ OPMERKINGS

Object / No Objection:	Object
Request additional Information:	I would like to receive all additional environmental reports and information.
Concerns:	Bongani Minerals applied for this same permit a few years ago, and it was quickly shut down. They are now applying again. They are planning on mining in the same valley as the Verloernvlei, which is a RAMSAR-protected site. The mining operation will undoubtably have a negative effect on the surrounding environment, and it cannot be allowed to proceed.

BU Signature:

PROOF OF RESPONSE TO B SHEARD ON 11 DECEMBER 2018



Dear Mr Sheard

Greenmined Environmental (hereinafter "Greenmined") herewith thank you for your interest, and acknowledge receipt of your objection received 8 December 2018 with regard to the proposed mining right application to be submitted on behalf of Bongani Minerals (Pty) Ltd.

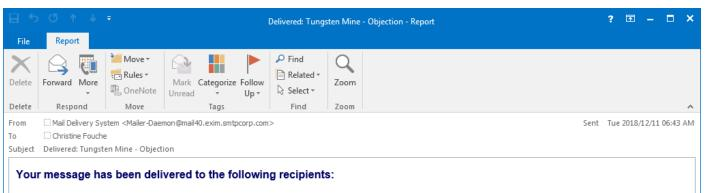
Greenmined, on behalf of the applicant, registered you as an interested and affected party (I&AP) on the project, and will henceforth keep you posted on the progress of the Environmental Impact Assessment process, as well as provide you with an opportunity to comment on the EIA documentation. Your comments are noted and will be included in the scoping report and assessed in the environmental impact assessment report.

We trust you will find this in order. Please do not hesitate to contact me in the event of any uncertainties.

Kind Regards/Vriendelike Groete Ms Christine Fouche Senior Environmental Consultant

Cell: 082 811 8514 Fax: 086 546 0579

Head Office: Unit MO1. No 36 AECI site



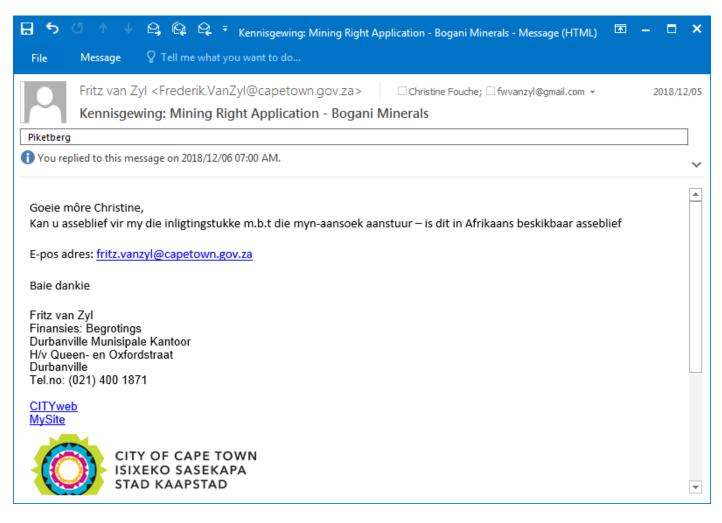
sheardben@gmail.com

Subject: RE: Tungsten Mine - Objection

*

Ŧ

CORRESPONDENCE RECEIVED FROM F VAN ZYL ON 5 DECEMBER 2018



PROOF OF RESPONSE TO F VAN ZYL ON 6 DECEMBER 2018

🕞 ち 🖉 ሳ 🎍 🛱 🛱 🗧 🗧 RE: Kennisgewing: Mining Right Application - Bogani Minerals - Message (H 🖻 🗕 🗖	×
File Message Q Tell me what you want to do	
Christine Fouche D'Fritz van Zyl'; D'fritz.vanzyl@capetown.gov.za'; D fwvanzyl@gmail.com; + 1 - U 2 2018/12 RE: Kennisgewing: Mining Right Application - Bogani Minerals	2/06
Background Informati 0 bytes 2. Regulation 42 Mine 0 bytes	
Goeiemore Meneer Van Zyl Sien asb aangeheg tot dié epos die agtergrond inligtings dokument asook die kaart vir die voorgestelde mynregaansoek van Bongani Minerals (Pty) Ltd. Die dokument is huidiglik slegs in engels beskikbaar, maar indien u dit in Afrikaans verlang kan ons dit vertaal en aan u beskikbaar stel.	
Laat weet my gerus sou u 'n Afrikaanse brief verkies.	
Kind Regards/Vriendelike Groete Ms Christine Fouche Senior Environmental Consultant Cell: 082 811 8514	
Senior Environmental Consultant Cell: 082 811 8514 Fax: 086 546 0579 Head Office: Unit MO1, No 36 AECI site Baker Square, Paardevlei De Beers Avenue Somerset West 7130 Tel: 021 851 2673	¥

8 S	(5 1 V	び 🏫 🤚 👻 Delivered: Kennisgewing: Mining Right Application – Bogani Minerals – Report				?	Ā	-		×		
File	Report											
X Delete	Forward More	Move • Rules •	Mark Categorize Follow Unread • Up •	 Find Related * Select * 	Zoom							
Delete	Respond	Move	Tags	Find	Zoom							\wedge
From To	m 🗌 Mail Delivery System <mailer-daemon@mail40.exim.smtpcorp.com> Sent Thu 2018/12/06 07:02 A</mailer-daemon@mail40.exim.smtpcorp.com>							AM				
Subject	t Delivered: Kennisgewing: Mining Right Application - Bogani Minerals											

Your message has been delivered to the following recipients:

fwvanzyl@gmail.com

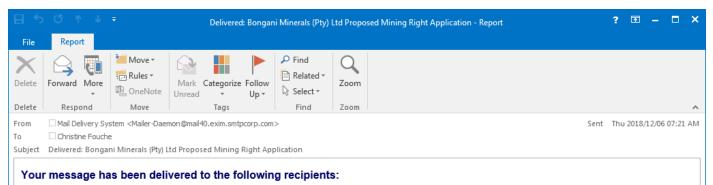
Subject: RE: Kennisgewing: Mining Right Application - Bogani Minerals

CORRESPONDENCE RECEIVED FROM M VISSER ON 6 DECEMBER 2018

🕞 5 🗇 🕂 🤚 🛱 🛱 🗧 Fwd: Bongani Minerals (Pty) Ltd Proposed Mining Right Application - Messa 📧 🗕 🗖 🗙 File Message 🛛 Tell me what you want to do
Sonette Smit Marlene Lingenfelder; Christine Fouche 2018/12/06 Warlene Smit Marlene Lingenfelder; Christine Fouche 2018/12/06 Warlene Lingenfelder; Christine Fouche 2018/12/06 Marlene Lingenfelder; Christine Fouche 2018/12/06 Christine Fouche 2018/12/06 Warlene Lingenfelder; Christine Fouche 2018/12/06 Warlene 2018/12/06 Warlene Lingenfelder; Christine Fouche 2018/12/06 Warlene 2018/12/06 Warlene 20
 Original message From: Minette Visser <<u>minetv@gmail.com</u>> Date: 2018/12/05 10:12 (GMT+02:00) To: Sonette Smit <<u>Sonette.S@greenmined.co.za</u>> Subject: Re: Bongani Minerals (Pty) Ltd Proposed Mining Right Application Good day
Yes, I would like to register as an interested party. Please could you send the form? It was not attached to the email. Regards, Minette Visser
On Tue, Dec 4, 2018 at 3:36 PM Greenmined Environmental < <u>sonette.s@greenmined.co.za</u> > wrote:

PROOF OF RESPONSE TO M VISSER ON 6 DECEMBER 2018

🖬 ち 🕐 🗄 🖉 🕼 🗣 🗧 FW: Bongani Minerals (Pty) Ltd Proposed Mining Right Application - Messa 🖻 🗕 🗖	×
File Message 🛛 Tell me what you want to do	
Christine Fouche I'minetv@gmail.com'; Marlene Lingenfelder - O 2 2018/12/ FW: Bongani Minerals (Pty) Ltd Proposed Mining Right Application Click here to download pictures. To help protect your privacy, Outlook prevented automatic download of some pictures in this message.	∕06 ❤
2. Regulation 42 Mine 0 bytes 1. Background Informa	
Dear Me Visser Greenmined Environmental (hereinafter "Greenmined") herewith thank you for your interest, and acknowledge receipt of your correspondence received 5 December 2018 with regard to the proposed mining right application to be submitted on behalf of Bongani Minerals (Pty) Ltd. Greenmined, on behalf of the applicant, registered you as an interested and affected party (I&AP) on the project, and will henceforth keep you posted on the progress of the Environmental Impact Assessment process. Attached hereto please find a copy of the background information document and project map as requested.	•
We trust you will find this in order. Please do not hesitate to contact me in the event of any uncertainties. Kind Regards/Vriendelike Groete Ms Christine Fouche Senior Environmental Consultant Cell: 082 811 8514 Fax: 086 546 0579 H + Lor	•



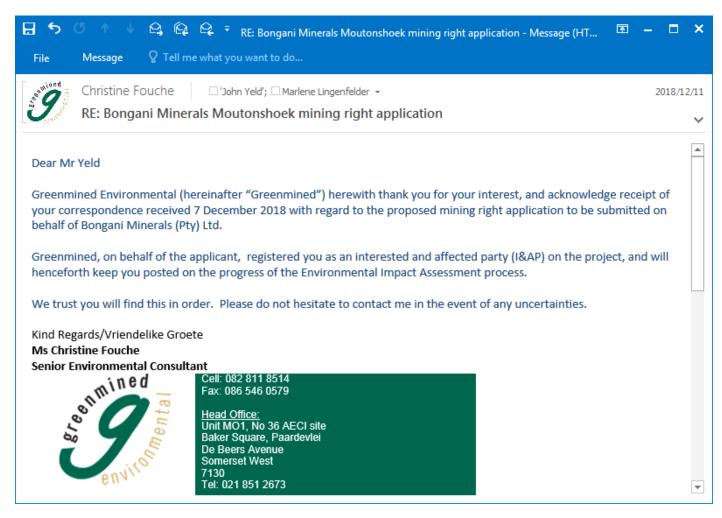
minetv@gmail.com

Subject: FW: Bongani Minerals (Pty) Ltd Proposed Mining Right Application

CORRESPONDENCE RECEIVED FROM J YELD ON 7 DECEMBER 2018

Image: Solution to the state of the sta	困 – □ ×
John Yeld <jayeld@gmail.com></jayeld@gmail.com>	2018/12/07
You forwarded this message on 2018/12/11 06:56 AM.	~
Dear Christine - Please register me as an interested and affected party in respect of Bongani Minerals' Moutonshoek min application. With thanks and regards, John Yeld JOHN YELD Journalist Jayeld@gmail.com 082 853-4078 @johnyeld Specialising in environmental & science writing, photojournalism Member of the South African Science Journalists' Association (SASJA)	ing right

PROOF OF RESPONSE TO J YELD ON 11 DECEMBER 2018



	ら び 介 🌵 🗧 Delivered: Bongani Minerals Moutonshoek mining right application - Report						?	A	-		×		
File	Report												
X Delete	Forward More	Move • Rules •	Mark Categorize Follow Unread • Up •	✓ Find Related ▼ Select ▼	Q Zoom								
Delete	Respond	Move	Tags	Find	Zoom								~
From To								AM					
Subject Delivered: Bongani Minerals Moutonshoek mining right application Your message has been delivered to the following recipients:													

jayeld@gmail.com

Subject: RE: Bongani Minerals Moutonshoek mining right application

-END OF PART TWO-